# Greater Mekong Subregion (GMS) Second Meeting of the GMS Urban Development Task Force 14–15 November 2013, Kunming City, Yunnan, People's Republic of China

#### **Summary Proceedings**

#### I. Introduction

- 1. The Second Meeting of the Urban Development Task Force held in Kunming City from 14–15 November 2013 was undertaken with the objective of further strengthening regional cooperation in the urban development sector and stimulating integration and competitiveness of GMS corridor towns and border areas. A productive exchange of views and insights took place on two main agenda: i) urban development in the context of the role of cities and urban connectivity in promoting GMS sustainability, functional integration and competitiveness; and ii) country perspectives on existing urban development plans and strategies including implications of the respective country strategies in relation to regional cooperation and integration. The meeting also discussed and confirmed the GMS Regional Investment Framework (RIF) pipeline of projects for urban development as well as the proposed medium- term agenda of the Task Force. The meeting agenda is **Appendix 1**.
- 2. The Second Meeting was chaired by Mr. Yingming Yang, Deputy Director General, International Department, Ministry of Finance, People's Republic of China (PRC) and co-chaired by Ms. Amy S.P. Leung, Director, Urban Development and Water Division (SEUW), Southeast Asia Department, Asian Development Bank. It was attended by members of GMS Urban Development Task Force representing Cambodia, People's Republic of China (PRC), Lao People's Democratic Republic (PDR), Myanmar, Thailand, Viet Nam and ADB. The list of meeting participants is **Appendix 2**.

#### II. Opening Session

- 3. The Chair formally opened the meeting with a warm welcome and underscored the significance of the meeting to foster closer integration of urban strategies among GMS countries and promote a regional urban development over and above the current national planning priorities. He acknowledged the expected outcome of the event in stimulating integration and competitiveness of GMS corridor towns and border areas as he looked forward to dynamic exchange of views and to a productive meeting of the Task Force.
- 4. In her opening statement, the Co-Chair highlighted the importance of the Second Meeting in pursuing the initiatives and collaborative works undertaken by the Urban Development Task Force to establish closer regional cooperation in realizing the GMS Regional Investment Framework (RIF) for urban development sector. She noted that as an integral part of operationalizing the new GMS Strategic Framework, several urban sector development projects will be undertaken in the medium-term under the RIF when ADB anticipates increasing demands for more innovative interventions in terms of green growth and climate resilience, and private sector participation. She then ran through the objectives and agenda of the meeting and thanked the Chair and the Province of Yunnan for graciously hosting the Second Meeting of the Urban Development Task Force.

- 5. On behalf of the Province of Yunnan, Mr. Tang Xinmin, Deputy Director General, Department of Finance, Yunnan, PRC extended his warm welcome to all participants from the GMS countries and to the ADB officials. He pointed out that since the GMS cooperation was launched in 1992, under the great attention paid and guidance provided by the Chinese Government, Yunnan Province takes the initiative to pro-actively participate in the development of the cooperation mechanism, and has become the main gateway for China to participate in the GMS program.
- 6. In his brief statement, Mr. Hamid Sharif, Country Director, ADB PRC Mission, lauded the joint efforts of PRC and ADB in establishing the Regional Knowledge Sharing Initiative (RKSI) to promote knowledge sharing and networking among GMS countries. He took cognizance of the worthwhile objective of the Task Force which is to provide the mechanism for exchange of national and regional policies and knowledge sharing on urban development strategies in relation to the development of corridor towns and border areas in the GMS.

## III. Session 1: Assessment of Urban Development System, Patterns and Trends in the GMS

7. Professor Douglas Webster presented the key features of his assessment report on the urban development in the GMS giving emphasis on the current trend, structure and dynamics of the GMS urban system. His presentation focused on the role that GMS urban system and the individual cities and towns can play in functionally integrating and complementing a sustainable development of the GMS. Professor Webster discussed the recommended mechanisms whereby GMS cities can contribute to improved environmental sustainability and competitiveness. He also suggested on the role that ADB can play in terms of investment in infrastructure and capacity development, and knowledge sharing to facilitate development of the GMS. He concluded the presentation with a discussion on the findings of his assessment and the implications for GMS development. **Appendix 3** is a copy of Mr. Webster's presentation.

#### Discussions

- 8. The Co-Chair encouraged the participants to comment, express their views or seek clarification on the key discussion points from the presentation of Mr. Webster. She took note of the essential economic drivers in urban sector development and asked the participants to indicate which of the economic drivers each country should focus on in relation to their respective urban development strategies. The Co-Chair also urged the participants to think beyond the corridor towns and border areas and raised the question on whether there is room for the member countries to work and plan together and in what manner ADB would be of assistance to urban development.
- 9. The Chair took the lead to present his observations and raised major points in relation to the discussions on the urban system in the GMS. He queried on the need to determine the optimum urbanization rate in the context of growth performance and poverty reduction. This refers to the relationship between urbanization rate and optimum economic structure, where in most cases, higher urban performance result in low poverty reduction. With regard to the relationship between manufacturing industries in terms of their proximity to ports, the Chair is of the opinion that ports are more advantageous compared to other modes of transport. He also commented on the aspect of food security in the urban areas, where he noted that smaller urban population need to assure food security and therefore the development of manufacturing industries in smaller urban centers should be key drivers to rural productivity. Based on the urban pattern and structure, he raised the question on the potential of Cambodia and Lao PDR

to become food basket in the GMS. He also noted that urban policy in PRC has become a barrier for rural population to move to the urban centers since these were affected by the registration system that prevent rural migrants to become urban citizens.

- 10. The delegation from Myanmar and Viet Nam commented on the need to update the data and information in the assessment report particularly in relation to the urban population and structures for their respective countries. In the case of Myanmar, the future analysis of data and information on urbanization trends will have to take into consideration the results of the national census that will be conducted in 2014.
- 11. The delegation from Cambodia, PRC, Lao PDR and Thailand expressed their general agreement of the assessment report but opted to raise their observations and comments during their respective presentation of the country's perspective in urban development.
- 12. Given the time constraint, the Co-Chair agreed to the position of the participants and requested the country representatives to make their respective presentations.

#### IV. Session 2: Presentation of Country Perspectives on Urban Development

#### Cambodia

- 13. Deputy Secretary General Benghong Socheat Khemro of the Ministry of Land Management, Urban Planning and Construction and head of the Cambodia delegation started his presentation with the report on the increasing urbanisation rate in Cambodia. This has provided increasing opportunities for investors not only in the capital city of Phnom Penh but also in the other emerging cities and towns with diverse business possibilities. With an urban population growth of 1.54%, Mr. Khemro conveyed that the Royal Government of Cambodia needs to invest in building and upgrading road infrastructure connecting urban centers and rural areas so as to create more opportunities for rural population and provide them market linkages for products and commodities from rural areas.
- 14. On the urban systems in Cambodia, Mr. Khemro described the current institutional urban structure including the spatial planning procedure involving the participation of key stakeholders in provincial planning process under the rectangular development strategy.
- 15. Mr. Khemro acknowledged the ADB assistance for the inclusion of three corridor towns in Cambodia in the first batch of the GMS Corridor Towns Development Project and the current technical assistance provided for the Integrated Urban Environmental Management in the Tonle Sap Basin Project. He noted, however, that most Development Partners have so far targeted rural development and other sectors as priorities for poverty alleviation in Cambodia; thus the urban sector has been rather left out. There has been some technical assistance mostly in the form of research and basic physical planning assisted by the German GTZ and European Union in Western region province of Battambang and Siem Reap. The French Government is assisting Phnom Penh city in preparing its master plan and Japan International Cooperation Agency is extending assistance on urban infrastructure and services such as drainage and public transport. UN HABITAT has an on-going assistance on housing programs for the urban poor in Phnom Penh.
- 16. Cambodia is particularly interested on what the best role for small and medium-size enterprises (SMEs) will play in urban development and what type of infrastructure is necessary

so SMEs will attract foreign direct investments. **Appendix 4** is a copy of the PowerPoint presentation on Cambodia perspective.

#### **PRC**

- 17. On behalf of the Chair, Dr. Lei Zhuning, Deputy Director General, Foreign Affairs Office of Yunnan Province presented PRC's perspectives on urban systems, patterns and strategies. He started with the report that the urbanization rate of PRC has already reached 52.67% in 2012 which is at par with world average. By 2020, urbanization rate would reach to around 60%, with 100 million more people from the rural areas migrating to the cities.
- 18. According to Mr. Zhuning, the number and scale of cities are continuously expanding and clustering of cities is showing a more prominent pattern. Despite these developments, Mr. Zhuning stressed that the quality of urbanization in PRC is still low, and cited the major challenges and problems dealing with large number of rural residents who are difficult to be integrated into urban society, where the problem of "urban disease" becomes increasingly prominent. He noted that the spatial distribution of cities and towns does not match the bearing capacity of resources and environment, and that the urban scale and structure are not reasonable. Mr. Zhuning laments that in PRC, the relevant system and mechanism for urbanization are not well established.
- 19. In terms of the urban development strategies, Mr. Zhuning summarized the strategic tasks that PRC will need to undertake, and these are: i) carry out "citizenization" of the migrant population in an orderly way; ii) optimize the spatial layout and pattern of urbanization; iii) enhance cities' capability to realize sustainable development; and iv) promote integrated urban-rural development. He also discussed the trend of urbanization in Yunnan and Guangxi Provinces.
- 20. As a reaction to the presentation of Mr. Webster, Mr. Zhuning generally agreed with the point of view that PRC's urban system is "constellation-based, not corridor-based". He added that PRC's urbanization strategy gives priority to city groups or clusters as the main pattern in urban spatial layout. It also supports the sister cities program to promote cooperation and connectivity. Along this line, the objective of urban development would be: i) to develop three world-class metropolitan areas in Beijing-Tianjin-Hebei Provinces, the Yangtze River Delta, and the Pearl River Delta; and ii) to develop ten more regional city groups including the two in GMS area--one at Beibu Gulf (Gulf of Tonkin), the other in central Yunnan, as specified by the 12th national five-year plan.
- 21. Dr. Zhuning also discussed the key economic drivers to PRC's urbanization which are related to: i) rebalancing the economy where urbanization becomes a major measure to boost domestic demand; ii) urbanization of population as the core task that focus on sharing of basic public service among more than 200 million migrants from rural area, an unprecedented historical empowerment; and iii) urbanization in sync with new-type industrialization, modernization of agriculture and information technology development.
- 22. In reference to Mr. Webster's view on urban sector projects along the corridor towns and border areas, Mr. Zhuning argued that investment should be based more on the principle of efficiency and the importance of urbanization in the corridor towns and border areas should not be underestimated. To support urbanization at border areas is conducive to fostering a favorable win-win situation and gradual regional integration. Mr. Zhuning's contention is that intra-regional trade level is still not satisfactory, and that GMS countries are competing for foreign direct investment (FDI) and market. He added that other factors, e.g., the list of sensitive

goods, non-tariff barriers, transparency problems, and cross-border transportation agreements which are not in full play, are hampering regional integration.

- 23. Mr. Zhuning agreed to the notion of involving the private sector through public–private partnership (PPP) arrangements in relation to the mobilization of funds and selection of priority investments for urban sector development. Along this effort, the national government and multilateral organizations still need to play a pivotal role. He further elaborated that investment should be based on market principle, but other factors should also be taken into consideration in GMS. Mr. Zhuning cited as an example the major transportation routes that may cause huge spillover effect, driving regional development and creating new demand, especially for formerly landlocked places.
- 24. In his concluding statement, Mr. Zhuning asserted that poverty-alleviation, balanced regional development, and development of ethnic minorities are also important factors in the decision-making of GMS countries. A more future-oriented and holistic point of view would be more helpful for mobilizing funds from GMS countries. **Appendix 5** is a copy of the Powerpoint presentation on PRC perspective.

#### V. Session 3: Continuation of Country Presentations

#### Lao PDR

- 25. Director XengXiong Nengxay, Department of Housing and Urban Planning, Ministry of Public Works and Transport (MPWT) gave the presentation of Lao PDR's perspective on urban development. He reported that since 1990, the government has adapted a concrete policy on urban development and management by initiating the integrated urban development of Vientiane Capital and the four secondary and provincial towns. In his graphic presentation of the urban system and hierarchy in Lao PDR, Mr. Nengxay explained that the government has demonstrated improvements in the institutional organizations, particularly the establishment of the urban development and administration authorities for the Capital City, provincial towns and district center in order to build a basis for upgrading the town to become a municipality based on the local administration law.
- 26. In terms of the urban systems and development trend, Mr. Nengxay informed that MPWT has prepared a comprehensive urban transport study for Vientiane Capital in 2008. Following this trend, 113 out of 145 district centers throughout the country had urban master plan which is an important basis for urban development and for ensuring the balance between socio-economic development and environmental protection. He explained that the main objective of the country's urban strategy is to define the directions, targets and investment plan for urban development that is consistent with the real situation. This will serve as the significant basis to the continuous improvement, construction and upgrading of the basic infrastructures, protection of the artistic and cultural uniqueness, architecture and environment, urban services and urban management throughout the country.
- 27. With reference to the presentation of Mr. Webster, Mr. Nengxay then presented the urban development programs and priority projects in relation the promotion of competitiveness and sustainability of the urban sector development **Appendix 6** is a copy of the PowerPoint presentation on Lao PDR perspective.

#### Myanmar

28. The country perspective on urban development was presented by Ms. Daw Hlaing Maw Oo, Deputy Chief Architect, Ministry of Construction. She informed that towns and urban areas in Myanmar are designated by notification regardless of size. In 2009, there were 366 notified

towns and cities in Myanmar. In terms of the urbanization pattern, Ms. Daw explained that while the majority of Myanmar's citizens still live in the rural areas, this will likely change at a rapid speed and on a large scale based on migration pattern from the rural areas to the urban centers. Given current national population growth rate of around 1.1%, the urban population growth rate is around 2.5 times higher than the national population growth rate. Urban population in Myanmar in 2010 was 18.34 million representing 30.68% of the total population of 59.78 million.

- 29. According to Ms. Daw, the urbanization trend will be largely influenced by the three urban centers outside Yangon. These urban centers are in Bago, Mandalay and Mawlamyine. Ms. Daw also presented the three important GMS Border Crossings in Myanmar, and these are; i) Muse-Ruli border whose economic driver will be trade and tourism, ii) Tachileik-Mai Sai border to be driven by tourism sector, and iii) Myawaddy-Mae Sot border which will benefit from trading and possible tourism.
- 30. Reacting to the presentation of Mr. Webster, Ms. Daw elaborated on the concept of concentrated decentralization development strategy where the capital city of Yangon serves as the administrative, transport and logistic hub while designated national economic growth centers will be the location of special economic zones, ports and airport, including trading and financial establishments. The urban development strategy for 2030 targets the major cities to be developed as green cities. Under the development strategy, government will also support development efforts for secondary regional growth centers and other towns with varying growth potentials. Ms. Daw stressed that there are potentials for establishing dry port logistics facilities in the border town but this would require considerable investment and private sector participation.
- 31. In relation to urban development plan, Ms. Daw mentioned that urban master plans have been prepared in 13 towns and there are 12 provincial towns covered under the GMS program, eight of which have not been covered by ADB support. The vision statement incorporated in the plan emphasized the linkage to the GMS. Ms. Daw asserted that in the context of promoting connectivity and functional integration in the GMS, Myanmar wants to complement and not compete. **Appendix 7** is a copy of the PowerPoint presentation on Myanmar's perspective.

#### Thailand

- 32. The country presentation of Thailand was delivered by Ms. Sansanee Srisukri, Senior Expert in City Planning, Department of Public Works and Town & Country Planning, Ministry of Interior. According to Ms. Srisukri, the urban system in Thailand is largely influenced by its emphasis on regional perspective, taking into account its support to the ASEAN Economic Council and the GMS program. The national government decentralized the urban system to local authorities and encouraged them to initiate their own urban development. She then proceeded to explain the functional categorization of the urban system by the National Economic and Social Development Board (NESDB) and relating this to the categorization based on the GMS development plan.
- 33. With reference to the economic role and importance of urban centers, Ms. Srisukri described the three growth corridors and their corresponding urban centers, gross provincial product (GPP) and key development indicators. Referring to the presentation of Mr. Webster, Ms. Srisukri discussed the urban development strategies of Thailand which are focused on transportation infrastructure improvement, in particular the construction of dual-track rail and high speed train. The urban strategies are also related to the enforcement of regulating and promotion tools, special economic zones, investment promotion. This will be beneficial in the operation of the 12 special economic zones located in 10 provinces and the one-stop service

centers that were established in urban centers. Ms. Srisukri elaborated on the promotion tools in relation to the provision of incentives from the Board of Investment, Ministry of Commerce, and the Customs House for tariffs and non-tariff barriers and the convenience of customs procedures.

34. Ms. Srisukri ended her presentation with the strategic measures to strengthen regional cooperation and functional integration among GMS corridor towns, summarized as follows: i) formation of Sister Cities among urban centers within the country and in the GMS; ii) conduct of frequent interaction among town planners and policy planners on urban systems, patterns and strategies through working groups and meeting events; ii) organization of international forums and seminars on urban sector development; and iv) integration of urban sector policy and strategies for sister cities development to define distinct role of each city but in a mutually supportive manner. **Appendix 8** is a copy of the PowerPoint presentation on Thailand perspective.

#### **Viet Nam**

- 35. Ms. Luong Thi Hong Hanh, Deputy Director General of the Department for Infrastructure and Urban Center, Ministry of Planning and Investment presented Viet Nam's urban development perspective. She started with the discussion on the current urban trends, patterns and strategies being carried out by the national government. In 2013, the urbanization rate of Viet Nam is about 33%, which is considered the lowest urban growth rate in the GMS. By 2015, Viet Nam expects the number of urban centers to increase to over 870 cities and towns. Ms. Hanh informed that in 2015, the urban population growth will increase to 35 million people and it will about 52 million by 2025 when the urbanization rate is expected to reach 50%.
- 36. According to Ms. Hanh, the national economic policies are focused on the improvement and growth of manufacturing industries, services, agriculture, tourism and retail sales. She explained the urban sector strategies where the government put high priority on the key economic regions and large urban areas that are considered as dominant growth poles at national level. The target from 2015 to 2025 focuses on the urbanized area and reducing dispersed development; urban network gradually generated from 2026 to 2050. In terms of the border areas and corridor towns, Ms. Hanh mentioned the cities clusters will be formed and connected along the coastal corridor from the north to the south, from the east to the west, and along the border with PRC, Lao and Cambodia.
- 37. With regards to Viet Nam's urban development strategy, Ms. Hanh enumerated the key urban centers and growth areas that have been delineated as priority for development. Ms. Hanh mentioned that the urban strategy for the North Central and South Central will focus on the development of large urban centers which plays as engine for regional economic development and cites as gateway to the world with ports, coastal economic corridor strengthening for international economic integration. She added that urban development support will also cover the midland and mountainous northern highlands to create a harmonious balance between the sub-region in terms of economic development including the tourism and services promotion. The urban development strategies for the Mekong delta will focus on urban infrastructure development and investment to mitigate adverse impact of climate change.
- 38. In reaction to the national urban systems and development strategies as presented by Mr. Webster, Ms. Hanh agreed to the assessment of the low urbanization rate in Viet Nam and in the GMS. She however argued on the discussion on the urban systems and patterns discussed by Professor, citing the following key points:

- i) There are limited numbers of urban centers whose population size range form of 250,000 to 1 million.
- Urban systems of the GMS countries are significantly different and the distribution of cities, urbanization patterns and quality of life differ in terms of urbanization growth rates.
- iii) Except Cambodia and Lao, the other four countries follow the pattern of polar development such in the cities Ho Chi Minh, Yangon, Bangkok, and Kunming.
- 39. The other comments made by Ms. Hanh on the presentation of the urban development strategies in the GMS were related to the following concerns:
  - i) Challenges for effectively promoting economic development in other areas:
  - ii) Urban sector development requires the transformation of predominantly rural agricultural land to urban uses;
  - iii) The need to make significant investments in urban infrastructure to improve accessibility of suburban areas and the provision of urban services;
  - iv) Cities along the corridors and border areas function based on their competitive and/or comparative advantages; and
  - v) The assessment study should be expanded to include the Northern Corridor which covers part of Southern PRC via Nanning and Dongxing.
- 40. In support to urban development, Ms. Hanh expounded on the need to: i) facilitate the development of a second tier of GMS cities with a population of 250,000 to one million; ii) speed up the development of cities with strong competitive and comparative advantage, and iii) build up the urban function for tourism, amenity development and manufacturing. The positive implication of such support will be the formation and development of strategic cities with key economic regions.
- 41. On the question as whether the urbanization trends have been adequately described and assessed for Viet Nam, the presentation of Ms. Hanh enumerated the following responses:
  - i) Some data presented in the assessment report are outdated. Information should be updated for better analysis on the urbanization trends and structures.
  - ii) Urbanization should consider the three patterns related to increase in birth rate, migration and physical size.
  - iii) In the particular case of the urban trend in Viet Nam, the employment structure, urban density, the expansion of city boundaries and the conversion of rural agricultural land to urban use should be taken into serious consideration.
- 42. In response to the presentation of Mr. Webster on the factors defining the importance of urban centers in Viet Nam, Ms. Hanh explained that most of urban centers in Eastern Corridor are coastal cities and therefore the impact of climate change and rising sea levels on the development of cities in Eastern Corridor should be well considered. She added that housing and resettlement of households residing in flood prone and disaster risk areas along Mekong River should be observed.
- 43. Related to the required additional information in the assessment report, Ms. Hanh presented the following comments:
  - i) Urban sector data and information in GMS Urban Development report need to be updated and well defined in terms of its analysis.
  - ii) The updated urban population living in the urban slums in Viet Nam is 41.3%.
  - iii) Data on number of cities and urban districts with population of more than 50,000 should be updated. The latest figure is 73 cities and urban districts.
  - iv) Ho Chi Minh City has a population that is double of Hanoi city.

- v) Review the contents of paragraph 7 on page 10 on the proposed number of population in relation to size of the urban center. It is noted that many key cities in central coast have not reached the required population base.
- vi) Review the tourism strategy to consider not only Central VietNam, but also Northern part and the Highland Region of Viet Nam.
- 44. **Appendix 9** is a copy of the PowerPoint presentation on Viet Nam perspective.

## VI. Session 4: Plenary Discussions on GMS Sustainability, Functional Integration and Connectivity

- 45. Mr. Webster acknowledged the high quality of presentation delivered by the country representatives and gave the synthesis of the country perspectives. He initiated discussions on common strategies for urban development among the GMS countries. He noted the general agreement on the low level of urbanization rate in the respective countries that also contributed to the lower urban growth of the GMS. Mr. Webster then presented the highlights of each country's presentation in relation to the urbanization trends, patterns and structure as they related to his assessment of the GMS urban system. He acknowledged the need to update data and information on the urban population growth including the analysis of the urbanization growth rate in Myanmar and Viet Nam.
- 46. In his reaction to observations made by the Chair, Mr. Webster agreed with the position that ports do not have to be located along manufacturing establishment as there are cases in PRC where ports are established inland and remote from manufacturing. Through road corridors and railways, manufacturing could be established inland and in border areas far from the location of ports. Based on the exchange of views and comments raised by the participants, he summarized the commonalities of urban systems and strategies at a macro level, as follows:
  - i) Future orientation in urban development to adapt a "rear view mirror" approach. This would imply establishing baseline data and information, including in-depth analysis and future projections.
  - ii) Create demand driven urbanization through effective consultation and participation approach.
  - iii) Each country has existing national urban policy that should guide urban development.
  - iv) Adapting new techniques in formulating vision statement and scenario setting taking as example the Settlement Systems that is highly dynamic in Myanmar and Thailand.
  - v) Urban development should consider potential of cities and not the size of the city. There is need to realistically define the potential role of towns and cities and determine economic opportunities.
  - vi) Leading cities in the GMS require development of multi-modal corridors.
- 47. Following the summary highlights presented by Mr. Webster, the Co-Chair raised the question on how economic corridor development would be incorporated in the existing development plans in the GMS countries, and whether this can be done through the concept of Anchor Towns. It seems that this could be addressed by the provisions of national urban policy which every GMS country has formulated.
- 48. In the development of border towns, the Myanmar delegation noted that the economic development of towns and cities across the border areas are growing naturally. However, there are also cases in Myanmar where inland urban centers and corridor towns located away from the border areas are also developing naturally due to market forces.

49. In reaction to the summary discussion of Mr. Webster, the Chair argued that if the general objective is to promote economic integration, then, investment in cross border economic zone is valuable in regional cooperation. On the advocacy of Myanmar to complement and not compete, Mr. Tang considered such notion more of a challenge in the manner of how it could be implemented. He raised the question whether this should be driven by market forces or government policy. He mentioned that how to promote complementarity in the GMS demands global analysis in terms of its implication in the economic structures of the countries. Mr. Tang stated that Myanmar could be the real beneficiary in global complementarity. In the PRC, urban development strategies need to consider demographic changes as PRC's population is ageing and migrant workers are constrained to become urban citizens due to existing policy regulation.

#### DAY 2

#### VII. Session 5: Synthesis of Day 1

50. Mr. Florian Steinberg, Senior Urban Development Specialist of ADB SEUW led the synthesis of Day 1 sessions. He expressed his appreciation to country representatives for the stimulating and thorough presentation and was pleased to note that the presentation followed the guide questions in relation to the GMS Urban Development as discussed by Mr. Webster. He further noted that the additional information and updated data in country presentations would be very useful in finalizing the GMS Urban Development Strategy document which is considered a major accomplishment of the Task Force. With this introductory statement, Mr. Steinberg proceeded with the presentation of the synthesis of the key elements to promote integration, connectivity and complementation in the country presentation. **Appendix 10** is a copy of his PowerPoint presentation.

#### **Discussions**

- 51. The Chair initiated the discussion by raising five points. One about the engagement of local government in a structured manner through the Mayor's association to promote functional integration and complementarity as another way of implementing sister cities concept. The GMS program should take advantage of the knowledge exchange among the local government through the Sister Cities and promote networking that has been established between among the member of the Mayor's association in the GMS. According to the Chair, there are existing network among cities in PRC where city mayors and district authorities meet or exchange perspectives and knowledge on urban development. His second point is to highlight multimodal transport as it relates to urban development.
- 52. The Chair also emphasized the need to give priority to capacity development in urban planning and management at sub-regional level as he expressed appreciation of Myanmar's advocacy on complementation not competition. His fourth point is about development of technical standards that will facilitate discussion among GMS countries. Lastly, he noted that the synthesis missed the discussions on the important issue related to cross jurisdiction and economic management within the GMS countries. There is need to seriously consider the aspect of management and administration in relation to cross jurisdiction. The Chair added that cities closer to each other have stronger economic linkages than within the same country or province for that matter.
- 53. The Lao PDR delegation seconded the need for developing technical standards for inclusive sustainable development of the urban sector. It was cited that there are different definitions and conflicting views on the size of cities, hence the necessity to develop common standards.

- 54. Mr. Jorn Brommelhorster, Principal Economist, ADB PRCM raised the point on knowledge sharing with the GMS program as he queried on the kind of knowledge to be shared, with whom and how the Task Force can build on and actively participate. He shared the experience on the importance of knowledge sharing in the EU bringing together dedicated staff and learning from each other.
- 55. On synthesis point made by ADB about the Southern Economic Corridor (SEC) Coastal Subcorridor that does not seem important, the Cambodia delegation clarified that the proposed investment and technical assistance project of ADB is in line with the policy of the Royal Government of Cambodia and ADB assistance is very much appreciated.
- 56. The Thailand delegation suggested to take stock of what has been presented and taken up during the first meeting of the Urban Task Force to merge with this second meeting's presentations and points.
- 57. The Co-Chair reiterated ADB's call for GMS countries suggestions on how ADB can help them. She clarified that ADB may not be able to help all at the same time but prioritization can be done together to realistically move forward with the GMS Urban development agenda.
- 58. Mr. Webster added on the essential aspect of capacity building in urban planning for Green Cities and advised on the need to incorporate; i) the greening concept, adapting elaborate method system, ii) local economic development emphasizing on the role of place, consolidating resource potentials, determining threats and opportunities, and iii) economic infrastructure such as logistics facilities and those with real leverage to urban development.
- 59. The PRC delegation shared their experience with Sister Cities where common standards are established. In PRC, there are established friendship cities, cross border cities with established mechanism as those in sister cities. The pre-condition for friendship cities are the presence of communication facilities and urban infrastructure. It was explained that there could be two types of friendly cooperation: one is among two or three cities with same capacities; and another where cooperation is between big and small cities.
- 60. The Co-Chair shared her thoughts about peer to peer relationships under the Green Cities Initiatives. This relationship involves developed cities and less developed cities. ADB is in touch with CITYNET which is ready to provide assistance in preparing events and share best practices and experience in urban sector development. ADB took note also looking into multi modal transport and thus the need to closely coordinate with GMS transport working group.

## VIII. Session 6: Discussions and Confirmation of the GMS Regional Investment Framework (RIF) for Urban Development

61. Mr. Steinberg presented the GMS RIF for Urban Development for discussion and confirmation by the Task Force. He started with the discussions on the strategic urban development principles of the RIF which are: i) competitive; ii) green; and iii) inclusive cities. Mr. Steinberg explained that modern environmental services such as water, waste water, solid waste management results in positive health impacts for all and will have beneficial effects on environmental infrastructure to support green development. He elaborated that improved climate resilience such as flood control measures will considerably reduce losses from climate change impacts. Mr. Steinberg added that economic infrastructure such as markets, logistics, and export processing zones would lead to enhanced productivity, increased attractiveness for

investors and residents and support the green economy. He then proceeded with the urban development pipeline of potential projects which has undergone review and agreements by different GMS bodies on several occasions, including the Urban Development Task Force in its first meeting in July 2013. **Appendix 11** is a copy of said PowerPoint presentation.

#### **Discussions**

- 62. The PRC and Thailand delegations noted that both countries are not specifically indicated as participating countries even on technical assistance pipeline of projects. ADB explained that most of the technical assistance pipeline is project preparatory in nature and since PRC and Thailand do not have proposed investment projects lined up, TA pipeline is mostly programmed for the other GMS countries with proposed investments that need preparation.
- 63. PRC and Thailand suggested that in the spirit of planning for urban development in GMS in general, a regional TA for capacity development be provided to include all GMS countries with the cross cutting theme of green growth, climate change and private sector participation. In response ADB proposed that the Cross-Border Economic Zones (CBEZs) Development project preparatory technical assistance (PPTA) be transformed into a capacity development TA (CDTA) with pre-feasibility for pilot CBEZs development and where all (instead of selected) GMS countries will be covered.
- 64. The Cambodia delegation expressed full endorsement of the current pipeline and does not have specific concerns.
- 65. Myanmar delegation requested to be part of Batch IV Corridor Towns Development investment and PPTA. While this proposal from Myanmar may be favorably considered, ADB recommended to first focus on the implementation of Corridor Towns Development Batch III PPTA and investment projects and based on results and progress of implementation, we can accordingly assess inclusion of additional Myanmar towns under Batch IV.
- 66. For Lao PDR, the delegation informed that discussions will be made with their relevant Ministries regarding the nomination of four towns to be included in Batch IV.
- 67. Viet Nam delegation suggested the conduct of feasibility studies for logistics and urban infrastructure development. Also proposed was the TA to support the preparation of the National Urban Development Strategy. It was noted that such proposed TA become part of the PPTA activities in Batch II.
- 68. The Co-Chair informed that the GMS RIF documents, including the Urban Development RIF pipeline, are almost finalized and in the process of being printed. In this regard, if the proposed adjustments agreed in this meeting can no longer be reflected in the printed version for confirmation by the GMS Ministers this December, these will surely be reflected in the next versions of the GMS RIF particularly in the Urban Development pipeline.
- 69. Mr. Diwesh Sharan, Director, Urban and Social Sectors Division, ADB East Asia Department highlighted his department's commitment to support regional cooperation and integration in the GMS including development of regional economic corridors through urban development in Guangxi and Yunnan provinces of the PRC. He highlighted some relevant past urban projects in these provinces, and underscored the importance of early identification of suitable future projects.

# IX. Session 7: Proposed CDTA on Strengthening Urban Planning in GMS Corridor Towns and Proposed PPTA on Cross-Border Economic Zones Development

- 70. Mr. Rudolf Frauendorfer, Lead Urban Development Specialist, ADB SEUW presented in more detail the proposed CDTA on Strengthening Urban Planning in GMS Corridor Towns. He highlighted the TA rational, objectives, components, expected outputs, executing agencies as well as timeline of the TA in relation to the proposed four batches of the GMS Corridor Towns Development. **Appendix 12** is a copy of his PowerPoint presentation.
- 71. Mr. Steinberg presented in more detail the proposed PPTA on Cross-Border Economic Zones Development. In view of earlier discussion in Session 6, this TA is proposed to be transformed into a CDTA and with selected pre-feasibility studies. All GMS countries will also be expected to participate. **Appendix 13** is a copy of his Powerpoint presentation.

### X. Session 8: Confirmation of the GMS Urban Development Task Force and Agenda for 2014 Activities

- 72. Mr. Steinberg also presented the proposed 2014 agenda of the GMS Urban Development Task Force in relation to the medium-term and general agenda. The medium term agenda include the following:
  - 2013: Urban Systems Assessment
  - 2014: GMS Urban Strategies Green Growth Orientation
  - 2015: Private Sector and GMS Urban Development
  - 2016: Cross-Border Economic Zones
  - 2017: Lessons from Implementation of CTDP Batch 1
- 73. The general agenda has 5 major topics; i) review of implementation experiences, ii) assistance and support to the preparation of the GMS Minister's Conferences, iii) preparations for the Economic Corridor Forum (ECF), iv) GMS Urban Development Website, and v) knowledge sharing. **Appendix 14** is a copy of his PowerPoint presentation.

#### **Discussions**

- 74. The Chair recommended that the report on GMS Urban Systems Assessment and Urban Strategies which have been the subject of two task force meetings be packaged into a publication that can be delivered to GMS Ministers in time for 2014 GMS Summit.
- 75. In view of time constraints, the Co-Chair enjoined everyone to submit to the Secretariat additional comments and concerns, if any, on today's sessions.

#### XI. Closing Session

- 76. The Co-Chair acknowledged the substantive discussions and valuable exchange of views during the meeting. She gave the assurance that the Task Force is moving forward to achieve GMS common endeavors in strengthening regional cooperation in the urban development sector and in stimulating integration and competitiveness of GMS corridor towns and border areas. On behalf of the Asian Development Bank, the Co-Chair thanked the host country PRC and the participants from the GMS countries for their active involvement and participation in the Second Meeting of the Urban Development Task Force.
- 77. The Co-Chair summarized the highlights of the meeting as follows:


- i. The presentation of Professor Douglas Webster on Urban Development in the GMS provided the participants in-depth perspectives on the pattern, structure and dynamics of the GMS urban system in accelerating sustainable development in the Region. Mr. Webster's comprehensive report gave a strong emphasis on the role that the GMS urban systems and its individual cities can play in functionally integrating and thereby accelerating sustainable development in the GMS.
- ii. The country presentations on urban development trends, systems and strategies provided the participants with deeper insights on the national efforts of each of the GMS member-countries to promote connectivity, integration and competitiveness of the corridor towns and border areas.
- iii. Noteworthy from the presentations are the key urban development strategies that are being adopted by the GMS countries to stimulate investments and trigger the development of corridor towns. The discussions by the country representatives were highlighted by the strategic measures to be implemented in their respective countries to further enhance regional cooperation and functional among the GMS countries
- iv. The discussions and revisit to the GMS Regional Investment Framework (RIF) for Urban Development Sector gave a good appreciation of the RIF as the means of widening and deepening economic corridors. The RIF aims to accelerate the transformation of traditional infrastructure corridors into economic corridors through a multi-sector approach. The confirmation of the RIF for Urban Development Sector including the provision of technical assistance on Strengthening GMS Urban Planning is a major output of this Second Meeting.
- v. The discussions and agreements on the proposed Agenda in 2014 manifested the common resolve to achieve the broader goal of balanced urbanization that supports competitiveness, equitable growth and the green economy in the GMS.
- 78. The Chair expressed his appreciation for the lively discussions on urban development in Greater Mekong Subregion and the dynamic exchange of country's perspectives in promoting functional integration and competitiveness in the corridor towns. He was truly encouraged by the insightful presentation of Professor Webster on the GMS urban systems and economic development trends giving emphasis on the role and potential of urban systems in GMS development. The Chair expressed his sincere appreciation to initiatives and committed efforts of ADB to pursue a cohesive partnership among GMS countries in the implementation of the Regional Investment Framework for the GMS urban development sector. He then assured the ADB and the members of the Task Force of the active involvement of PRC in the pushing the agenda of the Task Force in 2014.

### SECOND MEETING

# GMS Urban Development Task Force

14-15 November 2013 • Kunming, People's Republic of China





#### **PROVISIONAL AGENDA**

Chair:	Mr. Yang Yingming
	Deputy Director General
	International Department
	Ministry of Finance, PRC
Co-Chair:	
	Ms. Amy S.P. Leung
	Director
	Urban Development and Water Division (SEUW)
	Southeast Asia Department (SERD), Asian Development Bank (ADB)
Day 1: Thursday	/, 14 November
0830-0900	Registration
0900-0925	Opening Session
	Opening and Introductory Remarks by Chair and Co-Chair
	Welcome Remarks by Governor, Yunan Province, PRC
	Brief Statement by Hamid Sharif, Country Director, ADB PRC Mission
	, , , , , , , , , , , , , , , , , , , ,
0925-0930	Group Photo
0930-0945	Coffee Break
0945-1030	Session 1: Urban Development in the Greater Mekong Subregion:
	The Role of Cities and Urban Connectivity in Promoting GMS
	Sustainability, Functional Integration and Competitiveness
	Presentation by Prof. Douglas Webster, ADB Consultant
1030 -1700	Session 2: Country Perspectives on Urban Development Presentations by
	member country representatives (30 minutes each and 10 minutes of
	discussions) in promoting GMS connectivity, integration and competitiveness of
	corridor towns )
	Country presentation of 15-20 slides will be guided by the following essential
	contents:
	What are your general observations about the national urban systems and
	development strategies as presented by Mr. Douglas in the Urban
	Development in the GMS? What are the implications of these strategies in
	the national efforts of your country to promote connectivity, integration
	and competitiveness of corridor towns

	<ul> <li>Have urbanization trends been adequately described and assessed for your country? Please provide additional information that needs to be taken into account in the assessment of the urbanization trends.</li> <li>Does the presentation of the national urban system of your country adequately describe the economic role and importance of the urban centers covered? Please provide additional information on the national urban system, if possible.</li> <li>As a way forward, identify key development strategies that should be adopted to trigger the development of the corridor towns. Please also indicate what type of urban sector investments that would further promote connectivity, integration and competitiveness of the corridor towns and cross border areas.</li> <li>What strategic measures can be implemented to strengthen regional cooperation and functional integration among GMS corridor towns?</li> </ul>
1030-1110	Cambodia Perspectives on Urban Systems and Development Strategies     Presentation by the Cambodia Lead Urban TF Member highlighting the key elements based on the Guide Questions     Discussions
1110-1150	PRC Perspectives on Urban Systems and Development Strategies  Presentation by the PRC GMS National Coordinator highlighting the key elements based on the Guide Questions  Discussions
1150-1300	Lunch Break
1300	Session 3. Continuation of Country Presentations
1300-1340	<ul> <li>Lao PDR Perspectives on Urban Systems and Development Strategies</li> <li>Presentation by the Lao PDR GMS National Coordinator highlighting the key elements based on the Guide Questions</li> <li>Discussions</li> </ul>
1340-1420	Myanmar Perspectives on Urban Systems and Development Strategies     Presentation by the Myanmar GMS National Coordinator highlighting the key elements based on the Guide Questions     Discussions
1420-1500	<ul> <li>Thailand Perspectives on Urban Systems and Development Strategies</li> <li>Presentation by the Thailand Lead GMS Urban TF member highlighting the key elements based on the Guide Questions</li> <li>Discussions</li> </ul>
1500-1540	<ul> <li>Viet Nam Perspectives on Urban Systems and Development Strategies</li> <li>Presentation by the Viet Nam Lead GMS Urban TF member highlighting the key elements based on the Guide Questions</li> <li>Discussions</li> </ul>

1540-1600	Coffee/ Tea Break
	Confeey Tea Dreak
1600-1700	Session 4. Plenary Discussions on GMS sustainability, functional integration and connectivity  • Mr. Webster will give a synthesis of the country perspectives and initiate discussions on common strategies in urban development with emphasis on the development of corridor towns and border areas. Participants will be encouraged to share views.
	The Co-chair will facilitate the plenary discussions.
1830-2000	Dinner
DAY 2: Friday, 15 N	November
0900-0920	Session 5. Synthesis of the Day I Session
	Presentation by SEUW, ADB of the highlights of discussions and agreements during Day 1.
0920-1020	Session 6. Discussions and Confirmation of the GMS Regional Investment Framework (RIF) for Urban Development Sector  • Presentation by ADB on GMS RIF for Urban Development Sector  • The Co-Chair will facilitate discussions and seek confirmation on the GMS RIF.
1020 -1035	Coffee, Tea Break
1035 -1125	Session 7. Discussion on Proposed CDTA on Strengthening Urban Planning in the GMS Corridor Towns Development Project and PPTA on Cross-Border Economic Zones Development
	<ul> <li>Proposed Capacity Development Technical Assistance on Strengthening Urban Planning in the GMS Corridor Towns Development</li> </ul>
	<ul> <li>Proposed Project Preparatory Technical Assistance on Cross-Border Economic Zones Development</li> <li>The Co-Chair will facilitate discussions and seek consensus on the draft MOU.</li> </ul>
1125 -1225	<ul> <li>Session 8. Confirmation of the GMS Urban Development Task Force TOR and Discussion of the Agenda on the 2014 Activities</li> <li>Presentation by ADB on the TOR and indicative 2014 Work Plan/Agenda of the GMS Urban TF</li> <li>The Co-Chair will facilitate discussion and seek agreements on the agenda.</li> </ul>
1230-1240	<ul> <li>Closing Session</li> <li>The Co-Chair will summarize the agreements.</li> <li>The Chair will give the concluding remarks.</li> </ul>
1240-1400	Lunch

: Section Chief

Designation

10 Mr. Bo Jin





14-15 November 2013 • Kunming, People's Republic of China

SECOND MEETING

# LIST OF PARTICIPANTS

CAMBODIA

H.E. Benghong Socheat Chemro	Designation		Deputy Secretary General
	Agency	. • •	Ministry of Land Management, Urban Planning and Construction
	Address Telephone Fax		(855) 12 485 999
	Mobile Email		benghongkhemro@gmail.com
1.E. Vong Pisith	Designation	••	Deputy Director General,
	Agency		General Difference of Fublic Work, Ministry of Public Work and Transport
	Address Telephone Fax		(855) 12 833 411
	Mobile Email		vong_pisith@yahoo.com
dr. Prak Sam Oeun	Designation Agency		Director of Administration Ministry of Interior
	Address Telephone		(855) 12 729 918
	rav Mobile Email		praksamoeun@ncdd.gov.kh

Deputy Director General Ministry of Finance Saulka, Kicheng District, Beijing PRC +86 10 6855 1120 +86 10 6855 1119 yingmingyang@mof.gov.cn	Director Ministry of Finance Sanlithe, Xicheng District, Beijing PRC	Director Ministry of Finance Sanlihe, Xicheng District, Beijing PRC	Ministry of Finance Sanlihe, Xicheng District, Beijing PRC	Deputy Director General Department of Finance Yunnan Provincial Government	Deputy Director General National Development Reform Commission Sanlihe, Xicheng District, Beijing PRC
Designation Agency Address Telephone Fax Mobile Email	Designation Agency Address Telephone Fax Mobile Email	Designation Agency Address Telephone Fax Mobile Email	Designation Agency Address Telephone Fax Mobile Email	Designation Agency Address Telephone Fax Mobile	Designation Agency Address Telephone Fax Mobile Email
Mr. Vingming Yang	Mr. Minwen Zhang	Mr. Ling Wang	Ms. Yan Zhou	Mr. Xinmin Tang	Mr. Yong Zou
4	ıs	9	7	∞ .	<b>б</b>

15 Mr. Fei Li	14 Mr. Yujie Cheng	13 Mr. Lei Zhuning	12 Mr. Zheng Dou	11 Mr. Chen Jingjin	
Designation Agency Address Telephone Fax	Designation Agency Address Telephone Fax Mobile Email	Email Designation Agency Address Telephone Fax Mobile Email	Email Designation Agency Address Telephone Fax Mobile	Email  Designation Agency Address Telephone Fax Mobile	s one
: Yunnan Provincial Government	Yunnan Provincial Government	Yunnan Provincial Government	chenjingjin@tom.com  Ministry of Housing and Urban-Rural Development	Director  Ministry of Housing and Urban-Rural Development Sanlihe, Xicheng District, Beijing PRC +86 10 5893 3834 +86 10 5893 3414 +86 13810400273	Ministry of Foreign Affairs
21 Mr. Yan Yan	20 Mr. Mr. Wenst Xie	19 Mr. Xiaojing He	18 Mr. Haipeng Hu	17 Mr. Yu Yang	16 Mr. Jiapeng Zhang
Mobile Email Designation	Module Emait  Designation Agency  Address  Telephone  Fax	Designation Agency Address Telephone Fax	Mobile Email Designation Agency Address Telephone Fax Mobile	Fax Mobile Email Designation Agency Address Telephone Fax	Designation Agency Address Telephone
	: Guangxi Zhuang Autonomous Region Government	Guangxi Zhuang Autonomous Region Government	: Yunnan Provincial Government		Yunnan Provincial Government

24 Mr. Khemdeth Sihavong	25 Mr. XengXiong Nengxay	26 Mr. Somphone Khamphanh
Guangxi Zhuang Autonomous Region Government	Guangxi Zhuang Autonomous Region Government	Interpreter Kunning City
Agency Address Telephone Fax Mobile Email	Designation Agency Address Telephone Fax Mobile Email	Designation Agency Address Telephone Fax Mobile Email
	22 Mr. Yanhua Liang	23 Ms. Songyun Ma

Deputy Director General
 Department of Housing and Urban Planning
 MPWT Lane xang Ave., Vientiane Capital, Lao PDR

Designation Agency Address Telephone Fax Mobile

: Department of Export and Import

: Deputy Director General

Designation

Agency Address Telephone Fax Mobile Email Secretariat
 Trade Facilitation Division, Department of Import and Export, Ministry of Industry and Commerce

Designation Agency

Address Telephone Fax Mobile Email

# ΜΥΑΝΜΑΚ

					29								28								13	7	
				•	U Kyaw Soe							ı	Daw Hlaing Maw Oo								0 10111000	II Tip Liton	
Mobile	Fax	Address	,	Agency	Designation	!	Email	Mobile	Fax	Telephone	Address	Agency	Designation	Email	Mobile	Fax	Telephone	Address			Agency	Designation	
				• •	• •		• •	٠.	٠.	• •	٠.	• •	• •	••		• •	• •					•	
	+9567 409 408	Office No. 14, Nay Pyi Taw, Myanmar	Ministry of Border Affairs	Department of Rural Development	Deputy Chief Engineer		hlaingmawoohock@gmail.com	+95 9 8302267	+9567 407 317	+9567 407 171	Office No. 40, Nay Pyr Law, Myanmar	Ministry of Construction	Deputy Chief Architect (Urban Planner)					Office No. 1, Nay Pyi Taw, Myanmar	Development	Ministry of National Planning and Economic	Foreign Economic Relations Department	Director General	

- - I - THAILAND

Ms. Sumitra Pooltong Designation Strategic Planning Expert

30

Agency International Coordination Office, Office of the National Economic and Social Development

Address Telephone Fax Mobile Email

sumitra@nesdb.go.th

Ms. Sansanee Srisukri Designation Agency Expert on City Planning Analysis
Department of Public Works and Town &
Country Planning, Ministry of Interior

Telephone Address

ă×

Email Mobile

32 Prof. Dr. -Ing. Panit Pujinda

Designation Agency

Assistant Professor

Department of Urban and Regional Planning
Faculty of Architecture, Chulalongkorn
University

Address +662 218 4441 Payatai Rd., Wangmai, Pathumwan, Bangkok

Mobile Email

kyawsoe.npt@gmail.com

Fax Telephone +662 218 4440

+66 81 0131212

Mobile Email pujinda@gmail.com

33 Ms. Prembun Vorasapakarn Designation Policy and Plan Analyst

Agency Office of the National Economic and Social Development Board (NESDB) 962 Krung Kasem Rd., Pomprab, Bangkok

Address

Telephone +662 281 1821 - 2 +662 280 4085 ext 3621

+66 084 4330375

ಯ
70
۵.
_
_
×

9 | Page

Deputy Director General Department for Infrastructure and Urban Center, Ministry of Planning and Investment Room 154 – Building A – 6B Hoang Dieu, Ba Dinh, Hanoi +84 804 4414 +84 804 4954 +84 988 050 673 hanhlth2003@yahoo.com luonghanh@mpt.gov.vn	Deputy Director General Urban Development Department, Ministry of Construction 37 Le Dal Hanh - Hai Ba Trung – Hanoi +844 39747695, +84 4 39780442 +844 39747421 +84 983120493 lananh6793@yahoo.com	Official Foreign Economic Relations Department, Ministry of Planning and Investment 6B- Hoang Dieu - Ba Dinh – Hanoi +84(0)804402 +84-38230161 +84 982 230 583 hieutt@mpi.gov.vn trunghieu2352002@yahoo.com	
Designation Agency Address Telephone Fax Mobile Email	Designation Agency Address Telephone Fax Mobile Email	Designation Agency Address Telephone Fax Mobile Email	a
34 Ms. Luong Thi Hong Hanh	s Ms. Tran Thi Lan Anh	36 Mr. Le Trung Hieu	
ñ	35	33	

ASIAN DEVELOPMENT BANK

VIETNAM

Director Urban Development and Water Division, SERD	(SEUW), Asian Development Bank #6 ADB Ave., Mandaluyong City +632 632 6379 aleung@adb.org	Country Director People's Republic of China Resident Mission, Asian Development Bank Beijing, People's Republic of China +855210815	hsharif@adb.org	Director Urban and Social Sectors Division, East Asia	Department, Asian Development Bank #6 ADB Ave., Mandaluyong City +632 632 6730	dsnaran@adb.org	Lead Urban Development Specialist Urban Development and Water Division, Southeast Asia Department, Asian Development Bank	#6 ADB Ave., Mandaluyong City +632 632 6914	rfrauendorfer@adb.org	Senior Urban Development Specialist Urban Development and Water Division, Southeast Asia Department, (SEUW), Asian	Development bank #6 ADB Ave., Mandaluyong City +632 632 6913	Principal Economist Office of the Director General, East Asia	People's Republic of China Resident Mission, Beijing, People's Republic of China
*****			• ••	••••		••						· • · · · ·	••
Designation Agency	Address Telephone Fax Mobile Email	Designation Agency Address Telephone	rax Mobile Ernail	Designation Agency	Address Telephone Fax Mobile	Ernail	Designation Agency	Address Telephone	Mobile Email	Designation Agency	Address Telephone	Designation Agency	Address
Ms. Amy S.P. Leung		Mr. Hamid Sharif	·	Mr. Diwesh Sharan			Mr. Rudolf Frauendorfer			Mr. Florian Steinberg		Mr. Jorn Brommelhorster	
37	•	38		39			04			41		45	
* .							ž.			;			

# ASIAN DEVELOPMENT BANK

	43 Ms. Rose Fatima Cabardo		
Address	Designation Agency	Fax Mobile Email	Telephone
••	<ul><li>Senior Operations Assistant</li><li>Urban Development and Water Division,</li><li>Southeast Asia Department</li></ul>	: ; ; jbrommelhorster@adb.org	: +855210888

4	
Mr. Douglas Webster	
Designation Agency	Telephone Fax Mobile Email
Consultant Urban Development and Water	rcabardo@adb.org
and	
Water	

Southeast Asia Department

Division,

Mobile	Fax	Telephone	Address
••		••	

Email

			45
			Mr. Herman Ongkiko
• 11::::		Agency	Designation
•		• •	• •
	Southeast Asia Department	Urban Development and Water Division,	Consultant

7	Address Telephone Fax Mobile Email
	., .,
Posional I	

46 Ms. Alma Canarejo

الإداد		tregional cooperation and of the
,		Coordination Division, Southeast Asia
		Department, Asian Development Bank
ddress		#6 ADB Avenue, Mandaluyong City
elephone	٠.	+632 632 4444 loc 70196
ä.		

Mobile Email

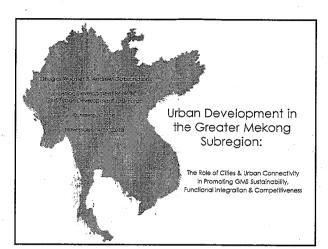
: : acanarejo.consultant@adb.org

		47
		Mr. Jiapeng Zhang
Address	Agency	Designation
٠.	••	٠.
: Beijing, People's Republic of China	People's Republic of China Resident Mission	Knowledge Sharing Officer

Telephone Fax

ASIAN DEVELOPMENT BANK
Mobile :
Email :

#### Appendix 3



#### **Factoids**

- 33% of the GMS population (106.7 of 322 Million) lives in urban greas
- Urbanization Levels vary from 19.5% in Cambodia to 44.2% in Thailand
  - Low by World Standards; World is >50% Urbanized
- But urban areas account for 50 65% of GDP & 75% in Thailand
- Urbanization Population Growth Rates vary from 2.6% (CAGR) in Myanmar (1.7X National Growth Rate) to 4.9% in Yunnan (6X Provincial Growth Rate)
  - Higher than World Average (Mean)
- All GMS Jurisdictions have dominant City, all over 1 million in population, except Lao PDR (Vientiane)
  - Vientiane is expected to hit 1 million by 2020

7/4/2014

GMS Urban Development Webster

#### Factoids (2)

- GMS urban systems tend to bi-polar with the bulk of the population living in large cities over 1 million (36.9%) or small under 50K (23%)
- Guangxi is the exception with a more balanced urban system
- Only 19.4% live in cities between 250K and 1 million
- 255 Cities in GMS >50K Population
- Bangkok is only global city: defined by high-level services & globally connected airport
- Largest Agglomerations
  - Bangkok, HCMC, Yangon, Kunming, Nanning, Ha Noi, Eastern Seaboard Thailand, Phnom Penh (in order noted)

7/4/2014

GMS Urban Development Webste

#### Does a GMS Urban System Exist?

- DIVERSITY
- Urban Household Income Varies: High-Middle Income in Bangkok > Emerging Middle Income in Larger Centers in Yunnan & Guangxi > Low-Income in Other SEA Jurisdictions
- Urban Economic Structure Varies widely across clusters, from Manufacturing in ESB, HCMC, Nanning to Tourism / Amenity in Dali, Luang Prabang to High-End & Hospitality / MICE Services in Bangkok
- Service Coverage Varies widely, e.g.,
  - Urban Access to Improved Water: Lao PDR 72% to Thailand 99%
  - Cell phone Penetration (National): Myanmar 9% to Thailand >100%
- Urban Access to Sanitation Facilities: Cambodia 73% to Thailand 95%
- Urbanization Policy Frameworks vary widely
  - Only China (Yunnan & Guangxi) supports accelerated urbanization
  - Other jurisdictions moving in this direction, many from previous anti-urban biases

7/4/2014

#### Does a GMS Urban System Exist? (2)

- COMMON CONTEXT
- Complementarity between large land-locked areas & ports
- Commodities / consumer goods flows, not intra-regional supply chain based
- Enormous Potential in all jurisdictions for Tourism, MICE, Amenity based development
- Relatively Rapid Urbanization
  - Adding 76.5 million urban residents in GMS by 2040
- Declining or Stagnant Rural Populations
- Loss of 40 million rural residents in GMS by 2040
- Increasingly similar Urban Development Trajectories (albeit at very different stages) based on pro-growth, East Aslan model

7/4/2014

GMS Lithan Development Webster

#### Does a GMS Urban System Exist? (3)

- COMMON DRIVERS
- Increased Domestic & International Migration (Documented & Undocumented) in GMS
- Implementation of AEC (2016) & Bilateral Agreements between China & ASEAN States
- Economic Rise of China, Exerting Economic / Transport "Pull" from North
- Massive Political / Administrative Change in Myanmar Creating Potential for Rise of a Myanmar / Yangon "Pole" to the West Creating Stronger East-West Urban Dynamics
- GMS Comparative Advantage in Tourism / Amenity
  - Competitive Advantage in Some GMS Jurisdictions

7/4/2014

GMS Urban Development Webster

#### Does a GMS Urban System Exist? (4)

- COMMON DRIVERS
- Considerably Improved Road Transport (Corridors) & Modest Progress on Facilitation of Cross-Border Movement of Goods & Services
- Rise of Low Cost Airlines Vital to Tourism / Amenity Economy
   Reduce Social Costs of Migration
- Emerging Virtual Region (Myanmar Lagging)
- Emerging GMS Track Record in Cross-Border Energy, Tourist Flows

7/4/2014 GMS Urban Development Webster

#### Urban Population / Levels by Jurisdiction

Table 2-3 Urban Population Metrics by GMS Jurisdiction, most recent year

- 1			relei	odes Secun			
			Hotel die		laner :		
Samboda	2,237,598	2,614,027	13,375,482	25.6C%	16,75%	19.5%	2.45%
CN- Guanaxi	16.714,606	18,417.843	46,023,761	90.75%	36.32%	40.02%	17.62%
CN -	10,617,270	15,969,072	16,946,766	67.78%	23.58%	34.72%	18,56%
Lao PDR	1,131,197	2,053,798	6,256,197	55.08%	16.03%	32.63%	1.92%
Mydrina	13,679, 43	3,079,146	59,130,00	100,00%	22.12%	22.(29)	12.24%
Thaliand	18,825,330	29,133,829	55,981.659	64.62%	28.53%	44.15%	27,31%
Via mem	19,356,632	25,436,896	85,846,997	76.10%	22,55%	29,43%	73,643
Total	87,661,710	106.694.881	322,601,062	82.16%	27.17%	33.07%	100.00%

Source: Websier & Guibrandson

Note: Mort Recont Year - Cambodia (2008), China (2010), Lao PDR (2010), Myanmar (2009), Thailand (2010), Violnam (2009)

7/4/2014 GMS Urban Development Webster

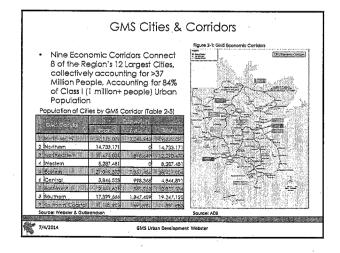
#### Urban Systems Growth


- Between 2010 & 2040 GMS Urban Areas Will Grow 5X Faster Than Regional Population (UN Coefficients) at 1.77% Annually versus 0.35% Nationally
- Most Rapid Growth Will Take Place in Lao PDR (2.85%), Cambodia (2.45%) & Viet Nam (2.22%)
  - Myanmar difficult to forecast
- Largest Absolute Growth between 2010 and 2040:
  - Viet Nam (23.8 Million),
  - Yunnan + Guangxi (17.6 Million),Thailand (16.2 Million),

  - Myanmar (14.7 Million)



#### Urban Systems Forecasts Table 2-6: Urbanization Trends in GMS Jurisdictions 1468 2319 15556 3229 5534 12,350 os PDR 652 4.57 1.131 6.256 1.693 7 107 2,203 7.82 22 049 99,61. Mycrma 18,972 . 60,916 55,982 34,207 68,816 40,038 69,990 45,327 69,678 76,882 269,257 110,668 323,901 139,942 345,445 166,148 357,434 187,166 360,16 GMS Urban Development Webster





#### GMS China's Urban System: Guangxi & Yunnan

- 2000-2010 Urban Population of Guangxi & Yunnan increased from 22.3 to 34.4 million, Growing Very Rapidly at 4.44% Annually (CAGR), primarily driven by Migration
  - Urbanization Level Increased from 25.8% to 37.4%, but still considerably below Chinese National Level of 52% (2012)
- GMS Urban Corridor System does not serve many of GMS China's Most Important Cities





7/4/2014

GMS Urban D

#### GMS China's Urban System: Guangxi & Yunnan (2)

- Two Provincial Capitals (Nanning & Kunming) Account for 7.7 Million People in 2010, up from 4.8 Million in
  - Accounts for ½ Urban Growth in the 7 Largest Cities and about ½ of total urban growth in Guangxi + Yunnan Cities over i million account for 49.4% of Guangxi's Population and 43.4% of Yunnan's
- Urban Systems are very different in Guangxi & Yunnan below the >One Million Category: Guangxi has balanced hierarchy (29.3% of urban population in 500K – 1 Million Cities), Yunnan exhibits bottom-heavy hierarchy (32.2% live in settlements





7/4/2014

Annels Carried State Co.

#### Lao PDR's Urban System

- In 2010: Four Key Cities (Vientiane, Savannakhet, Pakse, Luang Prabang), Accounted for 18.1% of National Population of 6.3 Million, Up from 17.2% in 2005 and 14.2% in 1995
- Between 1995 & 2005, the Population of the Three Smaller Cities Grew Much Faster than the Capital Vientiane (Accounting for 47% of the growth of the four cities) - this trend has now reversed
- Vientiane now growing at 2X Rate of Smaller three Cities
- The four leading cities grew by 3.3% (CAGR) between 2005 and 2010, only slightly faster than the national population at 2.3%
  - Urbanization in Lao PDR is Relatively Subdued



7/4/2014

Miles Company GMS Urban Development Webster

#### Myanmar's Urban System

- 58 Urban Centers Have Population > 50K (2009), Totaling 13 Million
  - 21.5% of Population Reside in Cities >50K
- Myanmar's Economy has Potential to Boom - Which would be reflected in Rapid Urbanization - Beyond UN **Estimates**
- Yangon, 5.1 Million population, is 3<sup>rd</sup> Largest Metropolis in GMS
- Peri-Urban Bago May Emerge as an Important Manufacturing & Trading Center



#### Myanmar's Urban System (2)

- Mandalay (963K) is Prime Entrepot Between China & Points South
- Mawlamyine (435K), is Third Largest City Positioned to Grow Rapidly as Entrepot with Thailand & Key Regional Center
- Nay Pyi Taw, Established in 2005 as Capital, Has Potential to Grow Rapidly as embassies, IDOs, NGOs, & other organizations relocate from Yangon





#### Thailand's Urban System

- Thailand's Urban Population Grew from 19 Million to 29.1 Million (4.38% CAGR) from 2000-2010, Reversing Slower Urban Growth 1990-2000
  - 2000-2010: Urbanization Level Increased from 31.1% to 44.2%

    ½ Urban Growth Product of
  - Migration
- Thailand's two Largest Conurbations are along Southern Corridor: Bangkok Metropolitan Region (14.6 Million) & Eastern Seaboard (1.8 Million Urban Population)





#### Thailand's Urban System (2)

- Bangkok is not only Dominant GMS City (Gateway to the GMS) but Leading Global City in Terms of Visitors, Aviation, Ranking as Destination City (#1 in World)
- Regional Cities (e.g., Khon Kaen, Nakhon Ratchasima, Udon Thani) are in Relative Decline Relative to Emerging Amenity Cities, e.g., Phuket & Industrial Cities (ESB, Ayutthaya)





GMS Urban Development Webs

#### Viet Nam's Urban System


- Viet Nam is Largest GMS Jurisdiction (86 Million, 2009)
- From 2000 to 2010 Urban Population Increased from 19.3 Million to 25.4 Million (2.8% CAGR), More than Twice as fast as Nation
  - 111011
    6.1 Million New Urban Residents, Accounting for 64.4% of National Population Growth: 4.2 Million of Increment to HCMC + Ha No! (4.1% CAGR)
- Bitonization Level Increased from 25.3% to 29.6%, still low relative to level of economic development

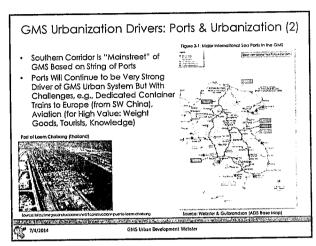
  Ho Chi Minh City (2nd Largest City in GMS)

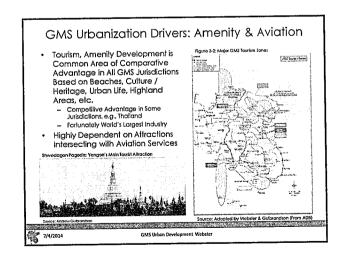
  Dominates Over 2X Population of Hanoi
- All 8 Major Cities Located in Eastern Corridor (Including Vung Tau - Port of HCMC)
- Central Coast (Da Nang Hue An Bang Beach) Likely Future Zone of Rapid Urbanization




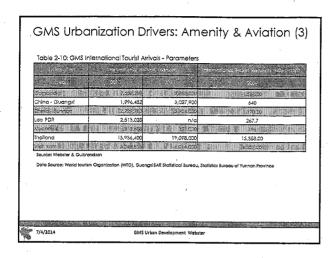
7/4/2014



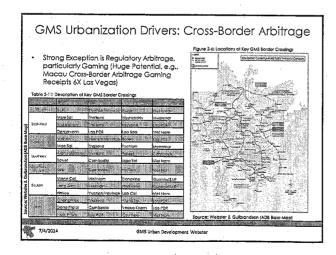








# GMS Urbanization Drivers: Cross-Border Arbitrage Border Crossing Areas will Decline in Relative Importance as Factor Arbitrage Potential Declines to 2040 AEC (2016) + Additional Bilateral Agreements Will Make GMS ASEAN Labor More Mobile, & Should Reduce Differences in Factor Prices & Quality Cross-border Differences in Factor Endowments More Likely to be Reflected in a Few Major Zones, e.g., Dawei, not Necessarily Directly at Border Figure 24s Change in Total Intro-GMS Trade by Country Figure 24s Change in Total Intro-GMS Trade in Total Int



# GMS Urbanization Drivers: Manufacturing Manufacturing will Remain Spatially Concentrated - China Restricted Industrial Park Spatial Decentralization in 2003 - Thailand Abandoned Western Seaboard Industrial Zone Concept in 1997: Manufacturing Concentrated in Eastern Seaboard & Ayuthhoya. - Viet Nam's "Every Province" Industrial Park Policy Ineffective - Cambodian Manufacturing (Garments) Highly Centralized Manufacturing Locates in Peri-urban Centers near Ports, Little Potential for Decentralization to Inland Centers - Peri-Urban Centers with Manufacturing Potential include Ayuthhoya, Bac Glang, Hai Phong, Vung Tau, Bago Exception may be new large planned EPZ / Port / Heavy Industry Complexes, e.g., Dawei, Kyaukphyu Myanmar's Industrial Geography still Fluid

GMS Urban Development Webster

7/4/2014

#### **FINDINGS**

- Over Medium-Term, Virtual (Knowledge), Energy (Pipelines, HVT Lines), Aviation, Coastal Shipping, Rail Container Flows Will Increase Mode Share (by Value) Relative to Highway Corridor
- Smaller Urban Centers (<100k) Likely to Grow Slower than Larger Centers as Feeder Rural Population Declines by 40 Million in Region
  - Strategically Located Smaller Centers Have Potential for Vlable Economics Based on (I) Higher Value Agri-businoss (processing, distribution) and (II) Highway Service and Logistics Functions
  - Agricultural Processing Parks May be Viable in a Few Key Smaller Centers

7/4/2014 GMS Urban Development Webster

#### FINDINGS (2)

- Manufacturing will Continue to Remain Spatially Concentrated Creating Opportunity for Peri-urban Centers, But Little Potential for Decentralization to Inland Centers
  - Exception may be new large planned EPZ / Port / Heavy Industry
     Complexes, e.g., Dawei, Kyaukphyu
- Tourist / Amenity Centers Have Potential to "Boom" Significantly Altering Urban Systems, e.g., Vlet Nam's Central Coast (Hue, An Bang), Sa Pa, Kunming's Amenity Corridor (Lijiang, Zhonglan, Deqin), Jinghong, Lashlo Highland Area, Siem Reap, Luang Prabang

7/4/2014 GMS Urban Development Webster

#### FINDINGS (3)

- Border Crossing Areas will Decline in Relative Urban Economic Importance as Factor Arbitrage Potential Declines to 2040
  - Casinos & Major Off-Border EPZs
     Exception
- Secure, Attractive, Comfortable Service / Logistics Stops Needed Along Highway Coridors, especially in Laos, Cambodia, & Myanmar
- Need to Upgrade Critical Missing Highway Links



7/4/2014

GMS Urban Development Webster

#### FINDINGS (4)

- Investment Emphasis Should be on Larger Centers with Potential; Second & Third Tier Cities are more Economically & Environmentally Sustainable than Smaller Centers
  - Exception: Upgrading of Key Service Centers along Remote Area Comidors, e.g., Luang Namtha, Houayxay
- Current Green Performance of GMS is Hindered by Reliance on Surface Road Corridors, Remote Small Urban Settlements
  - Potential Exists to "Green" Corridors Through Fuel Systems, e.g., LNG, CNG for Transport & Support to Improved Urban Planning, Building Construction, Intra-Urban Transport, Rural-Urban Land Use Conversion

7/4/2014

#### FINDINGS (5)

- Based on International Experience (China, US, Malaysia),
   Corridor Quality (Including Urbanization) & Economic Potential is more Important than Excessive Number / Length of Corridors
  - Feeder Corridors Often Have Limited Economic & Poverty Alleviation
    Returns
- Deepen Priority Corridors to Become Multi-Modal & Multi-Media
- Priority Corridors Need Quality Rail Transport (Containers; FCT or HSR Passenger), 100% Digital Coverage, Reliable Energy Feeds (Electricity, Gas) Larger Nucleated Urban Centers
  - High Cost of Moving Goods by Land in GMS Acts as a Tax on Urban Centers & Firms

7/4/2014

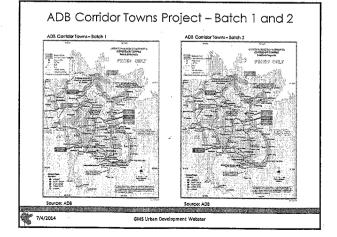
GMS Urban Development Webster

#### FINDINGS (6)

- Incorporate New Understanding & Perspectives re GMS Urban Systems and City Building into Future ADB TA & Investment Programming in GMS
  - Build on Movement from Batch 1 to Batch 2 ADB Corridor Towns Project Toward Larger & More Strategic Cities
  - Include Economic Infrastructure in Support of Urban Strategies in Programming

7/4/2014

GMS Urban Development Webster



#### Proposed Priority GMS Corridors (Secure Press Sections recovered) · Five Priority Corridors - Southern East-West Corridor - Eastern North-South Corridor - Northern East-West Corridor - Western North-South Corridor - Central North-South Corridor Priority Corridor Urban Population: 55,470,036 67.5% of Urban Population in Cities over 50,000 52.0% of Urban Population in the GMS - 17.2% of Total GMS Population 7/4/2014 GMS Urban Development Webster

#### High Potential Urban Nodes for Investment

 High Potential 2<sup>nd</sup> Tier Urban Nodes: 2.4% of the GMS Urban Population

#### Characteristics of Priority Urban Nodes

CALL CONT	机类性	erio de la como		Marie Ballero
leg -	963,786	Western	Чc	tto
Mawlavmyine	435.422	Weslein / East-Wesl	No	No
rngrijt.den	415,475	Central / Fact West	Чг.	140
Luang Prabang	62.054	Cantral / Northaustain	Yes	No
Cur. Dos Colha	67,44.	Scothon CorptA	46	Vij.1
Da Nang / Hue	1,073,694	Earlam / East-West	Yes	101
tignig \$5000 flings in a	150,750	. Ecitien	io i	Ny

7/4/2014 GMS Urban Development Webster

#### IMPLICATIONS / REQUIRED ACTION

- Enhanced Data Bases on GMS Cities Needed, Particularly related to: (i) Urban Economic Structure, Function & Dynamics, (ii) Green Performance, including Land Use Efficiency, Conventional Pollution, GHG Emissions, Densities, Rural-Urban Land Conversion, Building Performance, (iii) Quality of Life, e.g., Service Coverage, Household Income, Poverty Levels
  - Data Bases Would Create Better Decision Support Framework & Enable MonItoring Using Flagship & Key Indicators
- 2. Develop Explicit National Urban Policy / Spatial Frameworks
  - Thalland Ploneered Nallonal Spatial Planning in Southeast Asia in Late 90s Still Guides Spatial Development

7/4/2014 GMS Urban Development Webster

#### IMPLICATIONS / REQUIRED ACTION (2)

- Develop Spatial / Urban Systems Framework for Region
   Emphasize Missing Links, Economic Complementarities, Learning
- Reorient GMS Spatial / Development Planning from a Corridor Perspective to an Urban Systems (Including Rural-Urban Linkages) Perspective
  - Corridors are Instruments, Cities are Ends (If Demand Based Urbanization)
- Update Corridor Alignments (Especially in Myanmar). Monitor Real Highway Link Specifications & Conditions (Current Data Bases are Scattered & Unreliable)

7/4/2014 GMS Urban Development Webster

#### IMPLICATIONS / REQUIRED ACTION (3)

- Reduce Fossil Fueled Highway Dependence (Environmentally Inefficient) through promotion of Cross-Border Rail in Medium-
  - ESCAP Knowledge Leader re Pan-Asian Rail
- Push for Energy Efficient Transport Corridors in Shorter Run, e.g., CNG/LNG Corridors as being Developed in US
- 8. Continue to Push for Cross-Border Seamless Movement Facilitation (Visas, Electronic Cargo Manifests, Seamless Movement of Vehicles)
  - Modest Progress to Date

#### IMPLICATIONS / REQUIRED ACTION (4)

- Encourage Development of Medium-Sized Cities at Points of High Accessibility (e.g., Junctions, Near Ports) based on Tourism/Amenity; Regional Service Functions; Logistics & Distribution such as ICTs, Agri-business
  - Avoid Creating Too Many Tourist Destinations Too Fast & Unrealistic Strategies Related to Manufacturing Decentralization
- Encourage Growth of Larger Cities to Provide More Scope for Urban Greening
  - Establish Urban Greening Monitoring / Report Cards in Selected Cities
- 11. Establish Working Group on GMS Cities to Determine Major City Building Stakeholders, Researchers (& Data Bases), Political / Administrative Actors, Development Agency & NGO Actors
  - Mid-sized and Smaller Cities Would be Major Beneficiary because they receive less attention


<sup>98</sup> 7/4/2014


GMS Urban Davidonment Website

#### IMPLICATIONS / REQUIRED ACTION (5)

- 12. Working Group Could Focus on a Limited Number of Themes /
  - TA, e.g:
    a. Realistically Defining Urban roles / Visions / Development Strategies
  - Demand for Global Cities Very Limited
  - b. Urban Planning Emphasizing Sustainability / Environmental Performance
  - c. Branding, Promotion, Investment
  - d. Urban Finance
- Increase Private Sector Interest in GMS Cities; Need Shift in Emphasis from Public Infrastructure (Increasingly in Place) to Maximizing Returns from GMS Infrastructure & Urban Base
  - Facilitate PPP
  - Convene GMS Cities Investment Fair

7/4/2014





	,	

#### Appendix 4



Kingdom of Cambodia Nation Religion King

Ministry of Land Management, Urban Planning

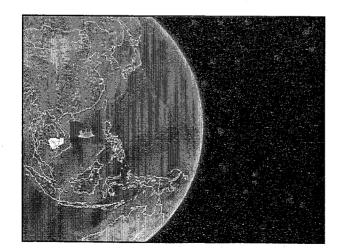
#### Cambodia: National Urban Development Perspective

Phnom Penh, 12th July 2012

Beng Hong Socheat Khemro (Ph.D.) Ministry Spokesperson Deputy Secretary General

#### Content:

- Country's profile and urbanisation trend
- Existing Country's urban Strategy, priority, milestone for urban development
- · Institutional urban structure
- Approach, policy and incentives for urban investment
- Development partner in urban sector



#### **Urbanisation Trends**

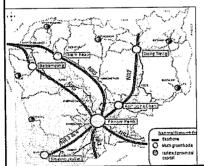
- Urban Population Growth: 1.54 %
- · Fast growing cities and towns:
  - Capital city of Phnom Penh (2.8 percent annual population growth),
  - Economic pole cities of Siem Reap and Sihanoukvilleial
  - Provincial and district agricultural potential capital cities and towns,
     Battambang, Sisophon, Kamput, Kampung Speu, Soung, Snoul, Kratie,
     Kampungcham, Svay Rieng,
  - Provincial and district tourism potential capital cities and towns Steung Treng,
     Mundulkiri, Ratanakiri, Kep, Koh Kong,
  - Cross border cities and towns, Poi Pet, Barvet, Koh Kong, Samrong,

.

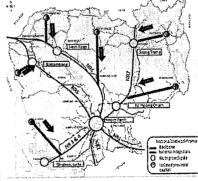
## Existing Country's urban Strategy, priority, milestone for urban development

6

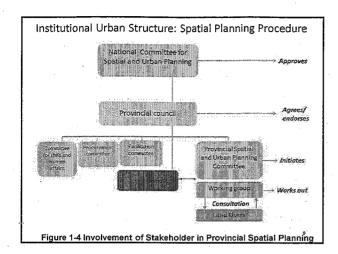
# Through road infrastructure improvement to the capital city and other important key economic poles, the Royal Government hopes to maximise the benefits from the economic poles to other provincial cities and town with proper planning



The planning also aim to decentralise development from the capital city to other secondary cities and towns The Royal Government has invested heavily on infrastructure in order Promotion of national integration



In order to reduce poverty in rural areas throughout the country The Royal Governmen has invest in building and upgrading road infrastructure connecting urban centres and rural areas as to create more opportunities for rural population through rural-urban linkages and provide them with markets for rural produces

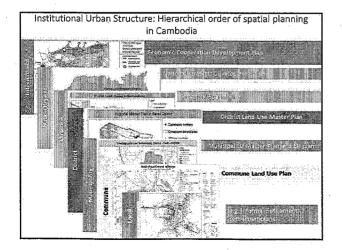


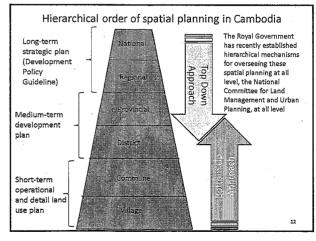
#### Institutional Urban Structure: Spatial Planning Procedure

In order to achieve sustainable and environmental friendly development, the Royal Government of Cambodia will embark on the following physical planning:

- · National Spatial Plan
- · Regional Spatial Plan
  - Inter-countries regional plan, Cambodia-Laos-Vietnam, Greater Mekong Sub-Region
  - In-country regional plan, Coastal Area plan, Northeastern region plan
- Provincial and Municipal Plan (Master Plan)
- District and Khan Plan (District Strategic Development Plan)
- · Communal Plan (Commune Land Use Plan)
- Village Plan (Participatory Land Use Plan),

All of which attempt to achieve first, proper utilisation of resources, second, sharing benefits from resource utilisation to investors and the public and third, contribute to land market stabilisation and fourth, sustain social and economic development.



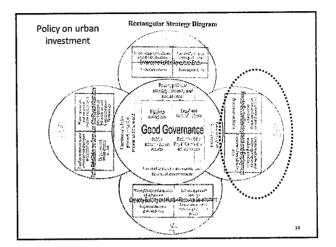


#### Hierarchical order of spatial planning in Cambodia

In order to achieve sustainable and environmental friendly development, the Royal Government of Cambodia will embark on the following physical planning:

- · Regional Spatial Plan
  - Inter-countries regional plan, Cambodia-Laos-Vietnam, Greater Mekong Sub-Region
  - In-country regional plan, Coastal Area plan, Northeastern region plan
- · Provincial and Municipal Plan (Master Plan)
- · District and Khan Plan (District Strategic Development Plan)
- . Communal Plan (Commune Land Use Plan)
- Village Plan (Participatory Land Use Plan),

All of which attempt to achieve first, proper utilisation of resources, second, sharing benefits from resource utilisation to investors and the public and third, contribute to land market stabilisation and fourth, sustain social and economic development



#### Policy & Legal Framework for sustainable urban development

- · Policy:
  - The Royal Government's Declaration on Land Policy
  - Interim Paper on Strategic Framework on Land Policy
  - National Spatial Policy
  - Law on Land Management, Urbanisation and Construction
  - Policy on Social Land Concession
  - Policy on State Land Management
  - Land Valuation Policy
- Legal framework:
  - Law on Territorial and Land Management
  - Sub-Decree 86 on Building Permission
  - Land Registration
  - Circular 03 on Squatter Settlement Resolution

As well as many others are in the process of formulation.

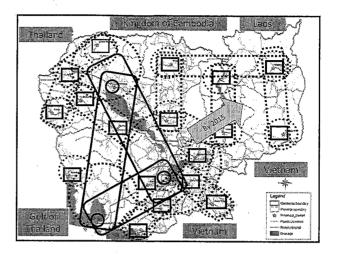
Development Partner in urban sector

Most Development Partners have so far targeted rural development and other sectors as their priorities for poverty alleviation in Cambodia , thus urban sector has been rather left out.

There have been of course some technical assistance mostly in the forms of research and basic or trial physical planning assisted by the German GTZ and now GIZ and EU in Western region province of Battambang and Siem Reap and the assistance from the French Government on Phnom Penh city master plan as well as JICA on the city's infrastructure and services such as drainage and public transport.

Other IOs have also have projects and programmes on urban related issues such as housing the urban poor in Phnom Penh by UNHABITAT.

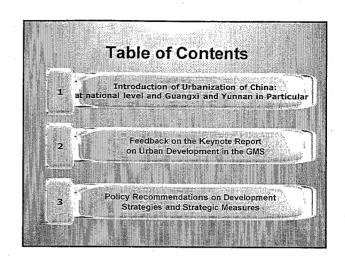
Urban planning for growth: National Urban Development Strategy



THANK YOU for Your Kind Attention

#### Appendix 5

**Urban Development in the GMS Corridors** perspectives of China Nov. 14-15, 2013, Kunming China



#### **Part One** Introduction of Urbanization of China

#### **Current Situation and Trends**

- > By 2012, the urbanization rate of China reached 52.67%, on par with world average
- The number and scale of cities are continuously expanding and clustering of cities are showing a more prominent pattern.
- Fast urbanization is expected in the following vears.

#### **Challenges and Problems**

The low quality of urbanization as shown in 5 aspects:

- Large number of rural residents are difficult to be integrated into urban society;
  Urbanization of land is faster than urbanization of
- people;
- The spatial distribution of cities and towns does not match with the bearing capacity of resources and environment, and the urban scale and structure are not reasonable:
- The problem of "urban disease" becomes more and more prominent;
- Relevant system and mechanism for urbanization are not well established,

#### The National Strategy of Urbanization

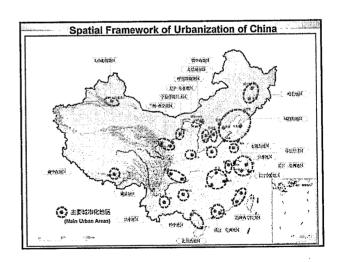
- The context of China's urbanization: A large population, relative limited resources, fragile ecological environment and imbalanced urban-rural development.
- 4 strategic tasks of China's urbanization are:
  - Carry out citizenization of the migrant population in an orderly way;
  - Optimize the spatial layout and pattern of urbanization;
- Enhance cities' capability to realize sustainable development;
- Promote integrated urban-rural development.
- Target: By 2020, urbanization rate reaches around 60%, with 100m more rural population shifting to cities.

	Guangxi	Yunnan
Current Situation	Urbanization rate at 43.53% in 2012	Urbanization rate at 39.3% in 2012
Urbanization Strategies (main tasks)	(1) Enhance the diffusion effect and the driving capability of large and medium-sized effect; (2) Emphasize the development of counties and central towns; (3)Strengthen urban lafrastructure construction; (4) Promote the integration of urban- nural service industry; (5) Carry out reform on the household registration system.	(1) Accelerate the development of central Yaunau; (2) Improve the quality of urban development, promote the integration of urbanization and industrial development; (3) Improve urban human settlements and optimize the urban spatial layout; (4) More cities and towns to hills and transfer peasants to cities; (5) Set up a supervisory mechanism or environmental protection.
as Targets	In the next 5 years, urbanization rate shall be at 53%.	By 2015, the orbanization rate reactics 42-43%; in the next 5 year the rate shall reach 48%.

# Part Two Feedback on the Keynote Report on GMS Urbanization

#### On Urbanization Strategy of China

- Generally agree with the point of view that China's urban system is "constellation based, not corridor based" (P.45)
- China's urbanization strategy: city groups/clusters as the main pattern in urban spatial layout
  - To develop 3 world-class metropolitan areas in Beijing-Tianjin-Hebei Province, the Yangtze River Delta, and the Pearl River Delta:
  - To:develop 10 more regional city groups including the two in GMS area-one at Beibu Gulf (Gulf of Tonkin), the other in central Yunnan, as specified by the national 12th five-year plan

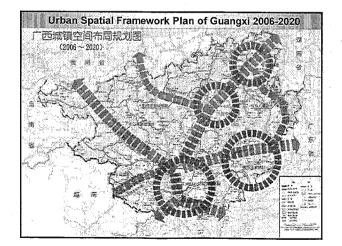


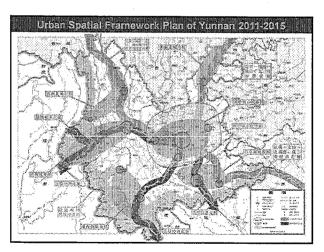
## Additional Info on the Driving Forces of China's Urbanization

- Rebalancing the economy: urbanization as a major measure to boost domestic demand
- Urbanization of population as the core task, sharing of basic public service among more than 200m migrants from rural area—an unprecedented historical empowerment
- Urbanization in sync with new-type industrialization, modernization of agriculture and informatization

#### On the Role of Economic Corridors in GMS

- ➤ Agree with the judgment that GMS is largely landlocked and depends more on sea ports (P.2, P.12)
- Therefore, the importance of economic corridors in urbanization should be put in perspective.(P.37)
- Economic corridor is a major measure to overcome difficult geography and national boundaries, and promote regional integration in GMS.
- ➤ Economic corridors feature large in urban spatial planning in Guangxi and Yunnan. Almost all the important cities/towns of Guangxi and Yunnan are distributed along the outbound (GMS) and domestic economic corridors.





## Urban Spatial Patterns and Features of Guangxi and Yunnan

	Guangxi	Yunnan
Spatial Layout of the Urban System	4 city groups and 4 city belts: The 4 city clusters are; (1) the Nanning-Beinai-Ginzhon-Fengchengang city group centered on Nanning; (2) the Central Ginangsi city group centered on Litzhou; (3) the Northern Ginngsi city group centered on Guilin; (4) the Southeast Ginangsi city group centered on Wurzhou. Yillin and Guigang. The 4 city belts are; (1) the Yonjining River city belt centered on Baise and Pingguo; (2) the Guizhou-Gunngsi corridor city belt centered on Hechi and Yizhou; (3) the Southwest city belt centered on Chongzuo, Niingming and Pingsaing; (4) the Northeast city-belt centered on Hezhou, Zhongshan and Fiechani.	6 city groups: (1) the Central Yunnan city group centered on Kunming and including Quling, Yusi and Chusiong; (2) the Western Yunnan secondary city group centered on Dali, Baoshan and Ruill. (3) the Southeast Yunnan secondary city group centered on Mengzi and Wenshan, (4) the Northeast Yunnan secondary city group centered on Lijing; (5) the Southwest Yunnan secondary city group centered on Jinghong and Puter, (6) the Northwest, Yunnan secondary city groups centered on Zhaotong and Ludhan, Yunnan secondary city groups centered on Zhaotong and Ludhan.
eMain Fraitures	Acity group network is taking shape	(1) Solely centored on Kunming (4) (2) The border economic belt 1851

Nearby Economic	Guangxi Conveniently linked with	Yunnan Separated from Chongqing	
Centers	Guangdong	and Chengdu by difficult terrains	
Sea Port Access	Beihai, Qinzhou, Fangchenggang	None	
Terrain	76% mountainous area	94% mountainous area	
Industrial Development	Relatively good and improving	Weak and ill-structured, lack of integration with urbanization	
Length of Land	1020 Km	4060 Km	

### On Urbanization Projects along the Corridors or at Border Areas

- Agree with the point that investment should be based more on the principle of economic efficiency. (P.37)
- However, the importance of urbanization at border areas should not be underestimated: ( P.37)
- ➤ Construction of AEC and China-ASEAN FTA is a long, gradual process.

## On Urbanization Projects along the Corridors or at Border Areas

- Intra-regional trade level is still not satisfactory, and GMS countries are competing for FDI and market.
- > Other factors, e.g., the list of sensitive goods, non-tariff barriers, transparency problems, cross-border transportation agreements which are not in full play, etc., are hampering regional integration.
- To support urbanization at border areas is conducive to fostering a favorable situation for win-win and regional integration gradually.

## On Mobilization of Funds and Selection of Priority Routes

- Agree to involve the private sector in the form of PPP. Meanwhile, the governmental and multilateral organizations still need to play a pivotal role.
- Investment should be based on market principle, but other factors should also be taken into consideration in GMS, for example:
  - Major transportation routes may cause huge spillover effect, driving regional development and creating new demand, especially for formerly landlocked places.
  - Poverty-alleviation, balanced regional development, development of ethnic minorities, etc. are also important factors in the decision-making of GMS countries.
- ◆ A more future-oriented and holistic point of view probably would be more helpful for mobilizing funds from GMS countries.

## Part Three Policy Recommendations

#### On Development Strategies

- Explore the possibility of forming regional city constellations or city economic circles in a larger scale through the construction of priority economic corridors, for example, the Hanoi-Nanning-Kunming economic circle.
- Promote inter-city connectivity between big city and surrounding small and medium-sized cities/towns, so as to reduce the Matthew effect while facilitating the spillover and trickle-down effect.
- More investment on industrial parks with comparative and competitive advantages, medium-sized (second tier) cities with developmental potential, and featured small towns

#### On Development Strategies


- More support to the economic cooperation and urban development at selected border areas
- > More investment to support regional railway construction to reduce logistic costs
- More support for the development of vocational education
- As to industrial development, agriculture (agriprocessing), tourism, logistics, telecommunication, international finance, energy are recommended as key areas for regional cooperation

#### On Strategic Measures

- Strengthen regional cooperation. To hold regional urbanization symposium or investment fair.
- Increase city-to-city interaction and cooperation by pairing up more "sister cities" in the GMS.
- > Integrate GMS plan with member countries' plans
- > Cooperate on building regional industrial chain
- Offer more training programs for the law enforcement and management departments at border areas.
- Enhance coordination among GMS countries, and governments at various levels within GMS member countries.
- Accelerate the process of approval and implementation (thru pilot projects) of GMS CBTA and other cross-border transportation agreements

Thank you!

	,	



in Kunming 14-15 November 2013

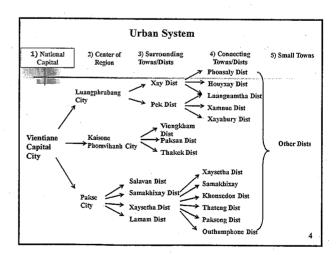
# Contents of the Presentation 1. Overvoew of the country 2. General information of urban system and urban development 3. Urban development strategy 4. Organizations and measures for implementing the strategy

### 2. General information of urban system and urban development

At the present, the country administration is divided into 1 capital, 16 provinces and 145 districts. There are 4 districts being the places where the municipality of Vientiane Capital is located, 16 districts as provincial capitals and 125 districts as district centres.

Since 1990, the government has a concrete policy on urban development and management by initiating the integrated urban development of Vientiane Capital and than the 4 Secondary Towns and Provincial Towns and were continued to develop and following by the other district towns.

At the same time, the government has improved the institutional organizations, particularly the establishment of the urban development and administration authorities for the Capital City, provincial towns and district centres in order to build a basis for upgrading the town to be municipality according to the local administration law.



	Urban !	hychrachy	5
National Capital/City	Vientiane Capital City	Chanthabury Dist     Sisatianak Dist     Siskhottaburg Dist     Xaysetta Dist	()4 Dists
	Cily	Luanphrabang City = Center of Northern     Kaysone Phomylsan = Center of Middle     Pakse City = Center of Southern	()3 Dists
Provincial Municipality	Surrounding and Connecting Dists	1. Phonashy Dist 2. Langeraemlis Dist 3. Xammue Dist 4. Xay Dist 5. Pek Dist 6. Houyany Dist 7. Xayabury Dist 8. Viengskiam Dist 9. Pakane Dist 10. Tlakek Dist 11. Salwane Dist 12. Lamsen Dist 12. Lamsen Dist 13. Samakhyany Dist 13. Samakhyany Dist	13 Dists
District Municipal	lty	Other districts that are not provincial municipality	128 Dists
Small Towns		Cluster villages development	1070 Cluster villages



### 2. General information of urban system and urban development (con'd)

In 1998, the Ministry of Public Works and Transport (MPWT) has initiated to study on the draft strategy for urban development in the Lao PDR, draft strategy on Vientiane urban development in 2000, draft national strategy for rural-urban infrastructure development in 2001, and draft strategy on rural-urban and regional linkages in the Greater Mekong Sub-region in 2005.

In 2008, the MPWT has studied the comprehensive urban transport for Vientiane Capital.

Now, 113 out of 145 district centres throughout the country had urban master plan which is an important basis for urban development and management for ensuring the balance between socio-economic development and environmental protection.

-



#### 3. Urban development strategy to 2030

#### 3.1 Vision

To be modern town, to protect the artistic and cultural uniqueness, architecture and to have good-liveable environment; to be economic, cultural, social and services centre that to support the rural development, the industrialization and modernization and linkage to the Greater Mekong Subregion.

#### 3.2 Objectives

The main objective of the Strategy is to define the directions, targets and investment plan for urban development that is consistent with the real situation and will be the significant references to the continuous improvement, construction and upgrading of the basic infrastructures, protection of the artistic and cultural uniqueness, architecture and environment, urban services and urban management throughout the country.



#### 3. Urban development strategy to 2030 (con'd)

#### 3.4 Rationale

We should pay attention to build district centres and provincial towns to have an appropriate number of citizens, become a political, economic, cultural and social centre of each district, province or zone.

The urban development and construction works become more and more important and urgent tasks. We shall pay attention to the protection and restoration of Luangprabang Town that was World Heritage Site, also develop of Vientinae Capital and provincial towns for their new appearance in compliance with the urban master plan, reflecting the unique architecture of the nation, environment protection in associated with the improvement and expansion of basic facilities.

We shall take an account to develop a region and a zone of the capital city and provincial towns to be a political, administrative, socio-economic and cultural centre to support the surroundings areas become a small town in order to gradually reduce disparity between urban and rural;

We also should participate in the implementation of master plans for development of economic triangles or the global plans for development of territories that are adjoining with the neighbouring countries.

(Resolutions of the IX Congresses of the Lao PDR Revolutionary Party 2010).



#### 3. Urban development strategy to 2030 (con'd)

#### 3.5 Directions of the strategy

Study the urban hierarchy of towns throughout the country, to identify the directions, development plans and to develop the urban master plans for each urban level.

Continue to develop Vientiane Capital, provincial towns and district centres to become towns with basic infrastructure, urban services system to fulfil the demand.

Develop communities or big villages to become small towns in the rural areas in order to reduce gradually the development gap;

Construct of basic infrastructure for towns which have economic potential and towns along the economic corridors and economic triangles together with construct of facilities that supporting the industrialization and modernization;

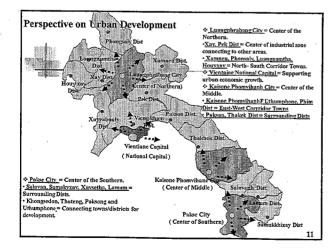
Build towns to be colourful to protect and rehabilitate of towns and territorial zone; that are World's Heritage Sites.

Improve and upgrade capacity of institutions and legal instruments in the urban sector in order to ensure the efficiency of the urban management and services.

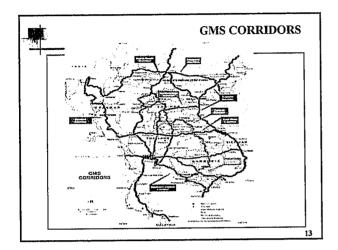
#### 3. Urban development strategy to 2030 (con'd)

#### 3.6. Targets

- Build Vientiane Capital, provincial towns and district centres to be political, administration, economic, social and cultural centres of the Nation and localities to be clean, beautiful, environmentally sustainable and liveable towns;
- Build Luangprabang Town as a centre of the North; build Xay Town (Oudomxay Province), Pek (Xiengkhouang province) to be industrial centres to link with other areas and towns along the North-South economic corridor such as Luangnamtha, Xamneua, Phongsaly, and Houyxay to balance the economic development and link with the neighbouring countries;
- Continue to build Vientiane Capital as supporting force of economic growth in parallel with Kaysone Phomvihanh Town (Savannakhet Province) as centre of the central part of the country which is located along the East-West economic corridor that links to the GMS:
- Build Pakse Town (Champasak Province) to be the economic and technic-scientific centre of the Southern region to link the economic relation with central, northern and neighbour countries



	FreeBase	francis ma		600100
North-South	Luangnamitia	Viengphukha/Dist Namtha/Dist	R3	GMS II (ADI
	Boken.	Houvay Dist	7	
Northeastern	Xayabury	Khenthao Dist Xayabury Dist	R.4	
	Luangprabang	Xiengnguen	1000	74 31,000 \$ 11,11
	Xiengkhuang	Pek Dist	R.7	
	Housphan	Xam Neus Dist Viengxay Dist	R.6	
Central	Luangprabang	Luangprabang	R.13	4 HAVIOUS
	Vientiane Capital	4 Districts		î Govania
	Boilkhamxay	Paksan Dist		
	Khammouane	Thakek Dist		
	Champasak	Pakse Dist		
East-West	Savannakhet	Kaisone Phomyllian Dist Othumphone Dist Phin Dist	R.9	GMS I (ADB)





#### 3. Urban development strategy to 2030 (con'd)

#### 3.7 Programmes and Priority Projects

The following are programmes and priority projects in order to realize and implement the urban development strategy successful:

Program 1: Improvement of organizational structure and human resources

Project 1: Capacity development on urban planning, development and management.

Project 2: Public awareness to encourage all people to participate in urban planning, development and management.

Program 2: Formulate and amend legal acts and technical standards which are related to the urban sector.

Project 3: Formulate amend legal acts that are related to the urban sector

Project 4: Develop the technical standards that are related to the urban management and development.

1.4



#### 3. Urban development strategy to 2030 (con'd)

#### 3.7 Programmes and Priority Projects

<u>Program 3</u>: Basic Infrastructure Development and Urban Environmental Management.

Project 5: Study plan for urban water supply systems development.

Project 6: Study plan for urban sanitation systems development.

Project 7: Study plan for solid waste management and development.

Project 8: Study plan for urban transportation systems development .

Project 9: Study plan for urban housing development.

Project 10: Develop of urban centers, rear towns, borders towns, GMS economic corridor towns, special economic zones and cluster villages.

15

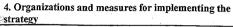
#### 3. Urban development strategy to 2030 (con'd)

#### 3.7 Programmes and Priority Projects

Program 4: All levels of Country Area Allocation

Project 11: Study plan for district structural development; revise the existing urban master plans, develop new urban master plans for those towns that do not have urban master plans yet.

Project 12: Study detailed plan of towns, special plan for each zone, rear towns, border towns and towns along the GMS economic corridor, special economic zones and development cluster villages.



#### 4.1 Responsible organizations

The following are organizations responsible for urban development and management:

- Ministry of Public Works and Transport (MPWT): responsible for macro-management of each work relating to the urban development through the country.
- The other concerned ministries and sectors: responsible for cooperation, assistance and support to participate actively in the research, planning and implementation of projects that are relating to each other or to joint responsibilities.
- The local administration (provinces and districts): responsible for implementing of urban development strategy and investment plan.

4. Organizations and measures for implementing the strategy (con'd)

#### 4.2 Measures for implementing the strategy

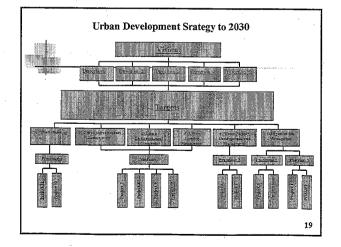
— Funds raising and allocation of capital to priority programs

Funds is challenged to our capacity; therefore, the funds raising for implementing this strategy is a direct duty of each relevant sector to pay great attention to translate this strategy into the detailed action plans.

Participatory promotion of each economic sector and people
 Seek for and mobilize all economic sectors, cooperative and individual to participate in the development of public works and transport sector.

-Management and Implementation of Programs

Increase the macro-management works by providing laws, regulations and technical standards to be management instrument. Improving of coordination mechanism between the central and local organizations, public servants at all levels of the public works and transport sector.





#### Appendix 7

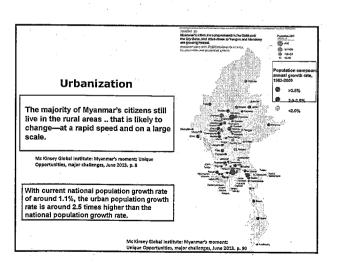
# MYANMAR PERSPECTIVES ON URBAN SYSTEMS AND DEVELOPMENT STRATEGIES

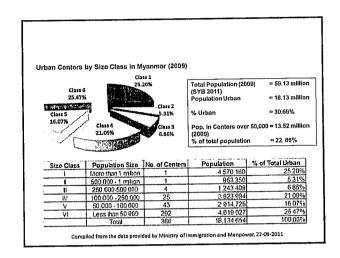
Presented by

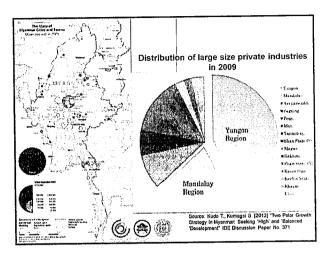
THE GMS URBAN DEVELOPMENT TASK FORCE OF THE REPUBLIC OF THE UNION OF MYANMAR

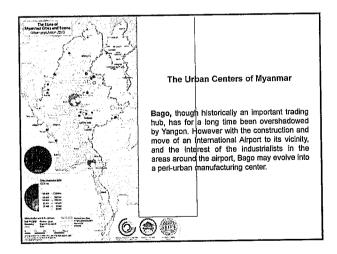
THE NATIONAL URBAN SYSTEM OF MYANMAR

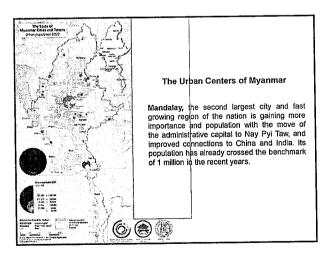
# Urban Areas in Myanmar are by Notification regardless of size. Altogether 366 Notified towns in 2009 Total Population (Oct. 2010) = 59.78 million Population Growth Rate = 1.1% Urban Population (Oct. 2010) = 18.34 million % Urban = 30.68% (Source: Statistical Year Book 2011, CSO, Nay Pyi Taw, Myanmar, 2012)

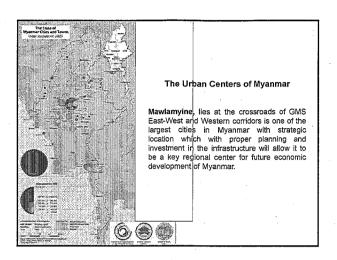




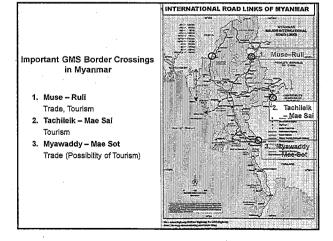


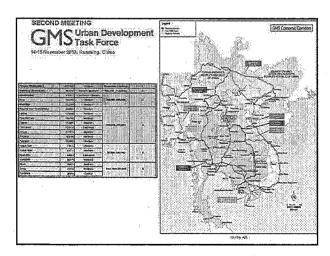


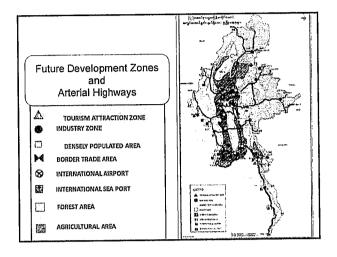


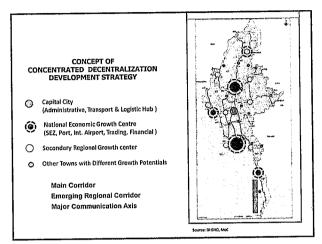


SOME ADDITIONAL INFORMATION TO BE TAKEN INTO ACCOUNT IN THE ASSESSMENT OF THE URBANIZATION TREND OF MYANMAR









#### **Thank You!**


For more information:

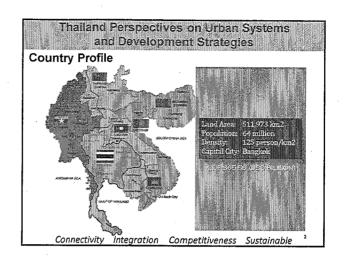
Hlaing Maw Oo

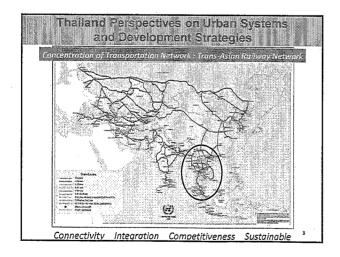
Public Works / Department of Human Settlement and Housing Development, Ministry of Construction

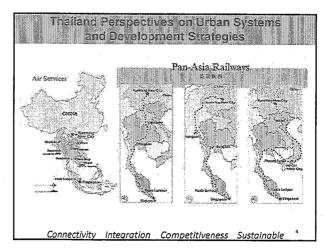
hlaingmawoohock@gmail.com

#### Appendix 8



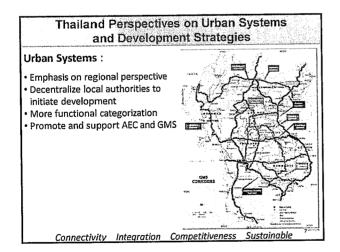


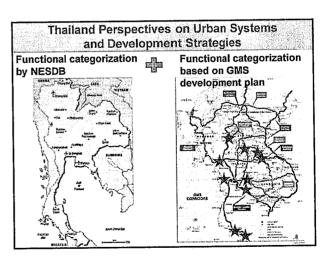






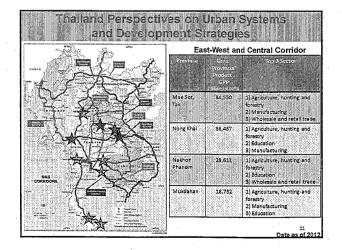


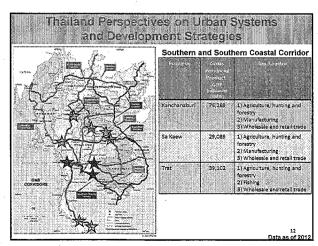


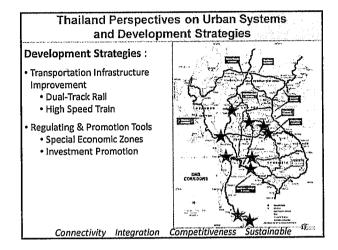


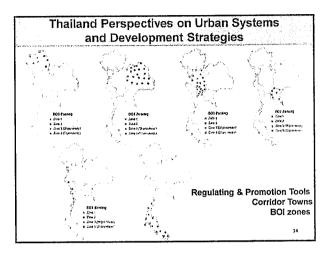
stered Population (as	s of 2012)	
City	Population	Whole Province Population
Mae Sai, Chiang Rai	48,823	7
Chiang Saen, Chiang Rai	45,190	1,263,447
Chiang Khong, Chiang Rai	36,916	
Sa Dao, Songkhla	20,515	1,378,355
Su Ngai Ko Lok, Narathiwat	41,118	985,309
Mae Sot, Tak	70,272	531,018
Nong Khai	71,689	511,231
Nakhon Phanom	115,606	757,783
Mukdahan	76,004	344,000
Kanchanaburi	91,130	835,308

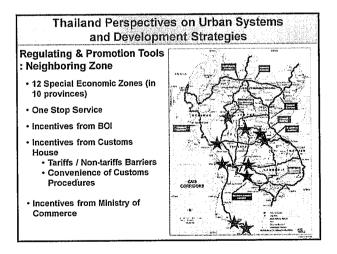


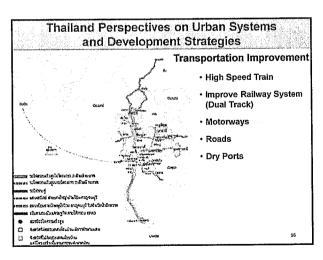






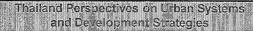













#### Strategic measures


to strengthen regional cooperation and functional integration among GMS corridor towns

- Sister Cities
  - ➤ More cooperation / interaction among town planners and policy planners
    - · Working group
    - · International seminar
  - Integration in policy and strategies for sister cities development >> distinct role of each city but mutually support

Connectivity Integration Competitiveness Sustainable 19



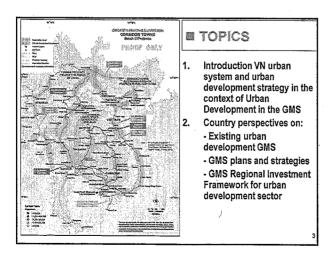
#### Appendix 9




Second Meeting of the Greater Mekong Subregion Urban Development Task Force


## Viet Nam Perspectives on Urban Development in GMS

Kunming, Yunnan Province, People's Republic of China 14 November 2013 - 15 November 2013

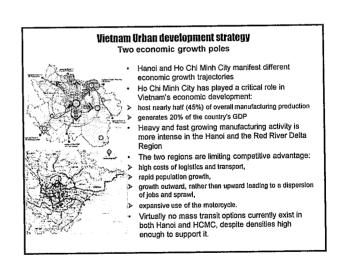


#### 1. Introduction Socio-Ecomic situation in Vietnam ECONOMIC GROWTH Total population: 85.8 million (2009), 88 million (2012) Urbanization rate is about 33% (lowest urban growth rates in the 2005 2007 GMS); 45% (2020) GDP in 2012: 5,03% INCOME PER CAPITAL:1300 (2011) Income per capital in 2012: USD 1,540 National economic focuses on manufacturing industry, services, agriculture, tourism and retail sales





# Wietnam Urban development strategy Key regions and large cities are concerned in the Vietnam Urban development strategy 05 Cities at national level. Honoi and Ho Chi Minh City, Hai Phong, Da Nong, and Hur. 12 Cities at regional level. Hao Long, Vietnam Tri. Thai Nguyen, Hoa Bish, Nam Dinh, Vinh, thia Trang, Cuy Nhon, Buon Ma Thuoi, Bien thou, Vung Tau and Can Thoi. Hanoi Capital city and Ho Chi Minh City regions are the largest metropolitan regions. Three key main developmental poles located on Hanoi Capital city and Ho Chi Minh City regions and central economical regions. Hanoi, Ho Chi Minh and Da many cities are core cities of the regions. Development econolary developmental poles in the region level, including Northwest ((icen Bieri), Western region of Nghe An (Can Chuang Thai Hoa) North central region (winh city) Southern Central region (winh city) Southern Central region (winh city) Southern Central region (winh city) Nyl), Dong Dang Jung Son), Loca Cai (Lao Cai), A Pa Chai (Lao Chau), Osu Treo (Ha Tinh), Luo Boa (Quang Tih), Boy Y (Turn), Mos Bai (Tay Nthh), Na Xia (Kine Gilang). North Central and South Central flocus to ceastal cities, ports, coestal economic control, silanted sterngbening of international economic integration on a large scale. Millona chan the salv-region, extended stored in economic integration on a large scale. Red River delta and the Mehong delta focus urban technical Infrastructure development, addisplation to climate change and sea levolrize





#### Country perspectives

General observations about the national urban systems and development strategies as presented in the Urban Development in the GMS

- Low urbanisation rate in the GMS
- Limited number of urban centers of 250,000 to one million
- Urban systems of the 06 countries are significant different: distribution of the cities, urbanisation patterns, quality of life, diversify in level and growth rate of urbanisation
- Except Cambodia and Lao, the 04 countries follow the pattern of polar development (HCMC, Yangon, BKK, Yunnan & Kunming):
- create challenges for effectively promoting economic development in other areas
- > require the transformation of predominantly rural agricultural areas to urban use
- need to make significant investments in infrastructure to improve the accessibility of suburban areas and to provide urban services
- Cities in the corridors function based on their competitive and/or comparative advantages
- Expansion of study by adding the Northern Corridor to cover a part of southern China via Nanning and Dongxing.

#### **Support Urban Development**

- Facilitating development of a second tier of GMS cities with populations of 250,000 to one million
- Facilitating development of cities with development potential based on competitive and/or comparative advantage
- Urban function: tourism/ amenity development, manufacturing



#### Country perspectives

Implications: Formation and development of strategic cities within key economic regions


#### 1. Focuses on 3 stratergic locations:

- Key Economic Zone in the North, as the gateway to the sea connecting from Kumming - Hanci - Hai Phong corridor and the mainland of West - South China. Among that the most important is Hanoi city and the urban coastal economic centers such as Hai Phong, Mong Cai, ....
- Key Economic Zone in the South, particularly is strategic corridor from Thailand-Cambodia-Dong Nai-Binh Duong to Ba Ria-Vung Tau, where Ho Chi Minh City is the key point.
- Key Economic Zone in the Central with coastal urban system and Van Phong economic zone.
- 2 . Formulation of cities that can participate in the globial market: Hanoi and HCMC

3. Urban Development strategies for islands: Bạch Long Vi, Me, Ly Son, Cham islands (Quang Nam), Co, Phu Quy inslands (Blinh Thuan), Phu Quoc (Kien Giang), Tho Chu, Con Dao, Truong Sa, Hoang Sa

#### **Country perspectives**

Implication: Strategy to develop international connection urban centers



Coastal Cities: Hai Phong, Hue, Da Nang, Nha Trang, Quy Nhon, Yung Tau Frontier Cities:

➤ Northern-China: Dong Dang-Lang Son, Lao Cai, Mong Cai, Xin Man ➤ Western-Lao: Cau Treo-Ha Tinh, Hong Linh; Lao Bao ➤ Western-Cambodia: Samat-Moc Bai-Tay Ninh, along Asian Highway, Hoa Lu-Binh Phuocc, Sa Sia-Ha Tien, Bo Y-Kon Tum

#### International Heritage Cities:

>Hue, Hoi An, My Son, Phong Nha -Ke Bang, Ha Noi, Hoa Lu -Ninh

#### Country perspectives

Implication: Transport infrastructure development and logistic services orientation in Vietnam till 2020



Network of around 5,500km of expressways:

- (i) Link political, economic, and cultural centers of the country and the regions with each other;
- (ii) Strengthen traffic between focal economic
- (iii) Connect to main border gates to boost international trade, tourism, etc.; and
- (iv) Link with other transportation modes via railway, alrway, river ports, seaports, and road gates Two parallel north-south expressways (HCMC road
- in the west and NH1 in the east) Radial line network
- 6 radial line network in the north (one is coastal)
- 4 line network inthe central region,
- 6-line network in the south.

Secondary road network: the focus on the budgeting of more funds for road upgrade or development

#### Country perspectives

Implication: Transport infrastructure development and logistic services orientation in Vietnam till 2020

- Promote high-speed service along the north-south line;
- Operational speeds of 80 km/h and 120 km/h or higher for freight and passengers
- Completion of the north-south backbone by 2020 (with 1,435mm gauge).
- Building an express railway between Hanol and Vinh, and between HCMC and Nha Trang by 2015
- Exploit suburban passenger train service, where needed; Replan freight stations and considere xploiting container
- Develop tourism-related services.
- Coordination with regional transportation, especially those linking with China
- Coordinating with the Singapore Kunming Railway Link (SKRL) which aims to connect the GMS countries by rail. Coordination with regional railway plans to ensure the smooth transillon at the border points
- - adoption of a dual gauge system
  - provision of efficient transfer points

#### Country perspectives

Implication: Transport infrastructure development and logistic services orientation in Vietnam till 2020

- Ports and Shipping Development of Competitive Gateway Ports in the North and South: 98% of the nationwide container volume is handled
  - At Cal Mep-Thi Val Port: deep-sea container terminals with 18 berths are either planned or under construction 5.4–9 million teu will be developed
  - At Hai Phong Port in the north: the development of a deep-sea port has been decided through a Prime Minister's decision.
  - At Van Phong Port in the southern central region, an international transshipment port is being planned to accommodate large container vessels
  - Development/Strengthening of Key Regional Ports to Support Regional Development Promotion of Competitive Environment for Port
  - Service Provision. Strengthening of Multimodal Interface and Logistics Function
  - Strengthening of Coastal Shipping

#### **Country perspectives**

Implication: Transport infrastructure development and logistic services orientation in Vietnam till 2020

#### Air Transportation

- Develop airport facilities to meet air traffic demand.
- Provision of Competitive Environment
- Promotion among Low-cost Carriers (LCCs):

LCCs in the Asia and Pacific region already operate in Vietnam: AirAsia, Viva Macau, Jetstar Asia, Jetstar, Tiger Airways, PB Air, and Silk Air.

AS LCCs tend to avoid congested airports, secondary airports required to be developed in Hanoi and Ho Chi Minh City.

#### Logistics

- Upgrading basic services of transportation and warehouse operators
- High-quality facilities and equipment are necessary
- IT support is a critical issue in order to provide logistics service



#### Country perspectives

Have urbanization trends been adequately described and assessed for your country? Please provide additional information that needs to be taken into account in the assessment of the urbanization trends.

- Some data out are of date.
- Urbanisation in 03 patterns: increase in birth rate, migration and physical size.
- The employment structure, urban density, the expansion of city boundaries and lithe conversion of rural agricultural land to urban use should be observed in the case of Vietnam
- What are the factors indentifying the importance of the urban centers which could impact their development.
- Most of urban centers in Eastern Corridor are coastal cities, Impact of climate change and rising sea level on the development of cities in Eastern Corridor should be considered.
- Housing and resettlement for households residing in flooding and risk areas along Mekong river should be observed.

#### **Country perspectives**



Does the presentation of the national urban system of your country adequately describe the economic role and importance of the urban centers covered?

- More attention on the strength of coastal line in Viet Nam in term of tourism. In the map of tourism area, there is a lack of potential cities along coastal line such as Nha Trang, Quy Nho, Da Nang...
- as Nha Trang, Quy Nho, Da Nang...
  Viet Nam coastal economic strategy considers coastal tourism as one of the national strength. The role of tourism for the economy brought by potential cities should be analysed, Identifying strength of each city for tourism economy is enable to promote the connectivity and integration of the Eastern Cornidor. (every Viet Nam coastai of the Teastern Cornidor.)
  Mekcing Delta Region in Viet Nam is one of economic areas supported and prioritised by the Government. There are many potential opportunities for development with 159 municipalities take out of 1/5 total municipalities of the country, 700km of coastiline and one key border crossing. By those, the Proposed GMS Urban Investment Priorities should consider this area in the first phase of development.

#### **Country perspectives**

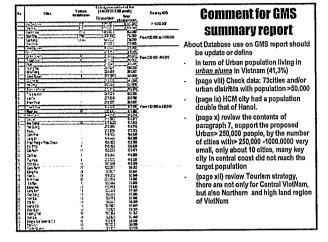
Key development strategies should be adopted to trigger the development of the corridor towns.

- Investing in logistics infrastructure will be critical to developing and sustaining the competitiveness of the country's strongest economic regions.
- Increasing accessibility in key urban service sectors in secondary cities: water supply, wastewater, sanitation, electricity, focus on improved financial sustainability of these services as well as the quality, efficiency and reliability of key services
- Improve quality of transport and logistics system in order to meet the more complex business requirements associated with the movement of higher value-added
- Facilitating maritime transport: fleet development, investment in upgrading and rehabilitation of key ports in the region, market expansion, supporting service
- Air transport: policy to mobilize fund for infrastructure and aircraft development, low-
- Road transport: focus on inter-regional passenger transport routes that link tourism centers and regional markets.
- Inland waterway transport: focus on tourist transport along Mekong river
- Railway transport: Upgrading network, increase train speed, new routes should be considered for trans-Asian railway.
- Coordination between highway, railway and ports

#### **Country perspectives**

What strategic measures can be implemented to strengthen regional cooperation and functional integration among GMS corridor towns?

- Categorize cities in terms of roles for supporting each others.
- Open free dialogues between cities for sharing experiences and lesson learned for development and management.
- Technical co-operation, training and advisory strategies
- Institutional co-ordination
- Information dissemination

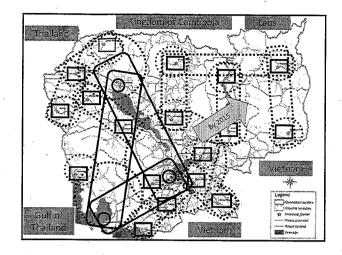




## Synthesis of Country Presentations

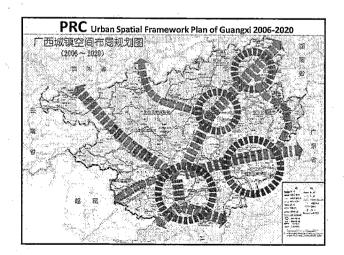
Sessions 1-2

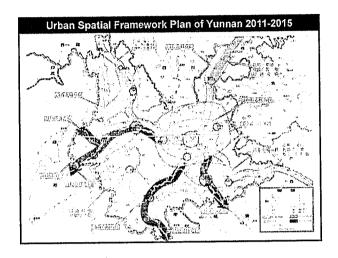
Observations by ADB



#### Cambodia: observations

- Spatial development concept existing
- · National coordination mechanism existing
- · Hierarchy of planning instruments existing
- Rectangular development strategy available
- Phnom Penh, Sihanoukville, Siem Reap critical for growth
- SEC coastal corridor does not seem that important
- SEC northern leg (Siem Reap; Kratie, VIE) not yet shown
- NSEC corridor + development around Tonle Sap: ADB projects seem well positioned





#### PRC: Observations

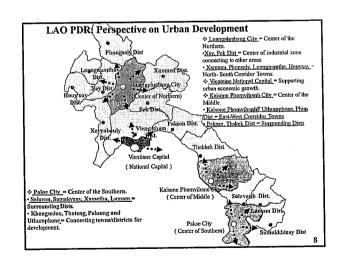
- Yunnan and Guangxi urban strategy existing
- PRC agreeing with the notion about importance of economic corridors ---Economic corridor important measure to overcome difficult geography and national boundaries, and promote regional integration in GMS
- China's urbanization strategy: city groups/clusters as the main pattern in urban spatial lavout
- urban spatial isyong.

   To develop 3 world-class metropolitan areas in Beijing-Tianjin-Hebei Province, the Yangtze River Delta, and the Pearl River Delta.

   To develop 10 more regional city groups including the two in GMS area-one at Belbu Gulf (Gulf of Tonkin), the other in central Yunnan, as specified by the national 12th five-year plan
- PRC urbanization different from patterns in other GMS countries in that it has established older urban centers
- ADB projects in Yunnan and Guangxi aligned with major transport routes, but no GMS Urban development project yet.
- Investment should not be focused on small towns which are inefficient.
- Development of border economic development belt
- Private sector role to become more dominant, based on market

#### PRC policies: observations

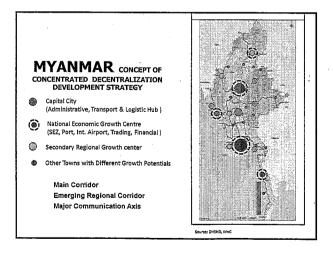
- forming regional city constellations or city economic circles in a larger scale through the construction of priority economic corridors, for example, the Hanoi-Nanning-Kunming economic circle
- Promote inter-city connectivity between big city and surrounding small and medium-sized cities/towns
- More investment on industrial parks with comparative and competitive advantages (Infrastructure and TVET)
- Integrate GMS plans with member countries' plans
- CBTAs and enhanced increased cooperation on regional industrial chains
- Sister City partnerships

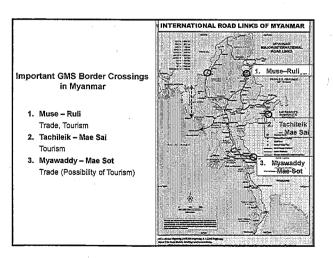


GMSComide	Province	District/Form	Rossi No	Homes.
North-South	Luangnamitie	Sjengpiiukha:Dist Namiha Dist	R.3	GMS II (ADB
	Bokco	Honyxay Dist	7	
Northeastern	Xayabury	Khenthao Dist Xayabury: Dist	R.4	
	Luangprabang	Xiengnguen		1000000
	Xiengkhumg	Pek Dist	R:7	
	Houaphan	Xam Neua Dist Viengxay Dist	R.6	
Central	Luangprabang	Luangprabang	R.13	
	Vientiane Capital	4 Districts		
	Bolikhamxay	Paksan Dist		
	Khammouane	Thakek Dist	1	
	Champasak	Pakse Dist		
East-West	Savannakhet	Kaisone Phornvilian Dist Officinplione Dist Phin Dist	R-9	OMS I (ADB)

# Lao PDR: observation

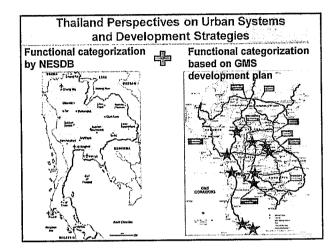
- Urban master plans existing for 13 towns
- Vision statement states *linkage to the Greater Mekong Subregion*.
- Urban development strategy for 2030.
   Developmental targets for major cities' defined Green Cities
- List of provincial towns of GMS program lists 12 provincial towns. 8 not yet covered by ADB support. Possible to prioritize?

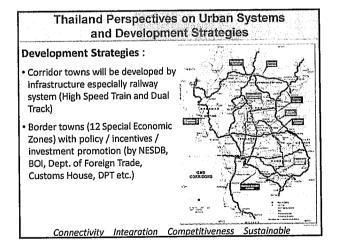


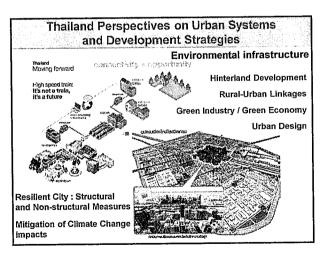


# Myanmar: observations

- Asian Highway, ASEAN HIGHWAY, India gateway + GMS corridors
- · Primacy of Yangon-Bago, Mandalay
- Dawei Thailand
- · Lashio Yunnan
- To be defined: Kyaukpyo port HSR to Yunnan
- To be defined: Potential of various border towns
- To be defined: Mawlaminye: role not clear, position on EWEC?
- Potentials for Dry Ports
- "Myanmar wants to complement, not to compete".







# Thailand: observations

- Effective overlay of various regional plans: Trans-Asian Railway, and Highway concepts + GMS corridors.
- Transport as Urban driver: Corridor towns will be accelerated by infrastructure, especially railway system.
- Border towns + dry ports.
- Green city / green industries. Still a new initiative
- Sister Cities initiative of MOI: More cooperation / interaction among town planners and policy planners. cities support each other.
- Climate Change adaptation needed !!
- Investment by NEDA in neighboring countries. Focus on infrastructure and connectivity. Close to borders and bevond

# **Vietnam** Urban development strategy to 2025 vision 2050



Strategy

- rategy Metropolitan regions, Economical Region Metropolitan regions, Economical Region Great cities, big cities (city of national of regional center) Key urban development exits on the North-South and West-East Vete-Trung, Vete-La, Vietnam-Cambodia comidor Invest in infrastructure to improve quality of urban central areas;

#### Urban population growth:

- By 2015: about 35 million people, ratio of urbanization 38%. By 2025: about 52 million people, ratio of urbanization 50%.

#### Urban areas:


- By 2015: over 870 cities & towns.
- By 2025, nearly 1000 cities & towns.

# Investing in bigger cities or mid-sized towns

- Limited number of urban centres of 250,000 to one million
- > Promote effectively economic development in backward areas areas
- > require the transformation of predominantly rural agricultural areas to urban use

#### **Country perspectives**

Implication: Strategy to develop international connection urban centers



Coastal Cities: Hai Phong, Hue, Da Nang, Nha Trang, Quy Nhon, Vung Tau Frontier Cities:

>Northern-China: Dong Dang-Lang Son, Lao Cai, Mong Cai, Xin Man >Western-Lao: Cau Treo-Ha Tinh, Hong Linh; Lao Bao >Western-Cambodia: Samat-Moc Bai-Tay Ninh, along Asian Highway, Hoa Lu-Binh Phuocc, Sa Sia-Ha Tien, Bo Y-Kon Tum

#### International Heritage Cities:

≻Hue, Hoi An, My Son, Phong Nha -Ke Bang, Ha Noi, Hoa Lu -Ninh


# Viet Nam: Observations


- Increasing accessibility of key urban services in secondary cities: water supply, wastewater, sanitation, electricity, focus on improved financial sustainability of these services as well as the quality, efficiency and reliability of key services
- Improve quality of transport and logistics system in order to meet the more complex business requirements associated with the movement of higher value-added commodities
- Various transport systems to be modernized: maritime transport: air transport; road transport with focus on inter-regional passenger transport routes that link tourism centers and regional markets.
- Inland waterway transport: focus on tourist transport along Mekong river
- Railway transport: trans-Asian railway.

# Cross-cutting themes

- Transport-urban nexus very strong. Urban development follows transport.
- Economic corridors "economic region" /City Cluster Region
- · Rural-urban linkages: inclusive development.
- Growth and competitiveness orientation: competition or complementarity? Free pay of market forces ...
- Green Cities concept, low-carbon town; green growth (transportation, energy, industries)
- · Climate change adaptation needed. Risk management.
- The big void seems to be private sector contributions to urban development.
- Sister City partnerships.
- Border Towns + Cross-border Export Processing Zone.
- Dry Ports. Diversity of urban infrastructure needs

Appendix 11





# **Principles and Components**

Strategic principles: competitive, green and inclusive cities

- Modern environmental services (water, waste water, solid waste management) = positive health impacts for all; environmental infrastructure supports green development
- Improved climate resilience (flood control measures) = reduced losses from climate change impacts
- Economic infrastructure (markets; logistics; EPZs) = enhanced productivity, increased attractiveness for investors and residents; support to green economy

GMS Urban Development. Task Force

# **Principles and Components**

Urban project components:

- "Hardware" (environmental infrastructure; economic infrastructure)
- plus "software" (strategic planning; capacity building), geographically targeted
- Effective role and responsibility of local authorities: Support to decentralization

GMS Urban Development Task Force

# Macro-Summary of Urban Development Pipeline

- Total of 8 projects estimated to cost about \$546.5 million
  - o 3 investment projects (\$538 million)
  - 5 technical assistance projects (\$8.5 million)
- Period covered is 2013-2025

SECOND MEETING.

GMS Urban Dovelopment
Task Force

LEAR PROPERTY - KANNER PROCES REGISTED OF COLOR

# Pipeline of Potential Projects: Urban Development PROJECT TIMELINE EST. AMOUNT (In million USD) Investment Projects Corridor Towns Development II (CAM. LAO, VIE) Corridor Towns Development Project III (MYA) Corridor Towns Development Project IV (CAM. LAO, VIE) SECOND MEETING GMS Urban Development Labilisms Urban Development

#### **Pipeline of Potential Projects: Urban Development** TA Projects PPTA: Corridor Towns Develo (CAM, LAO,VIE) Total: 2.0 1.5 (TASF) 0.5 (PRC Fund for Poverty PPTA: Corridor Towns Development III (MYA) 2014-2016 1.5 2014-2017 2.0 RCDTA: Strengthening Urban Planning in GMS Corridor Town Development Project (CAM,LAO,MYA,VIE) PPTA: Corridor Towns Development IV (CAM, LAO,VIE) 2016-2018 2.0 GMS Urban Development Task Force

# **Next Steps and Required Action**

- For confirmation of the GMS Urban Task Force
- The finalized RIF pipelines, including this Urban Development pipeline will be presented for endorsement by the 19<sup>th</sup> MC on 11 December.


SECOND MEETING.


GMS Virban Development
Task Force

HAS HAVE THE TASK FORCE PROPERTY PROPERTY COMMENTS.



			,	





# Rationale

- Batch I countries request: need for assistance beyond the physical implementation of the loan-funded subprojects.
- Assistance is required in reviewing and updating of urban plans (to make these more strategic, relevant), and to better align the private sector with their urban agenda.

SECOND MEETING GMS Urban Development Task Force

# **Scope of Technical Assistance**

- Response through urban planning support and capacity development for dealing with private sector involvement in urban infrastructure.
- This TA will support towns in Cambodia, Lao PDR, and Viet Nam, covering towns of Batches I and II.

SECOND MEETING

GMS Urban Development
Task Force

# Objectives of the TA

- To support GMS countries in preparing strategic urban development plans to maximize their current and future potentials
- To create opportunities for a broad stakeholder-based planning process, and strengthen capacity for regional cooperation
- To strengthen regional cooperation through more sustainable and inclusive development of economic hubs and towns along the economic corridors.
- To strengthen the orientation towards green economy and green cities development, and climate change adaptation, and the regional dialogue on urban development strategies through the GMS urban development task force

SECOND MEETING

GMS Urban Dovelopment
Task Force

18-13 Accorded 2023 - Markets, Propose Resident of Company

# **Expected Impact**

 Urban planning will incorporate strategic investment planning and urban stakeholder dialogue on a regular basis supporting local governments and the private sector to make investment decisions on an informed basis.

SECOND MEETING

GMS Urban Development
Task Forco

LID North COLOR FORCE PROJECT COLOR

# **Anticipated Outcome**

- Participating towns will have achieved consensus about their strategic plans including regular stakeholder dialogues with the private sector, ODA partners, and civil society.
- Corridor towns see an increase in development efforts and boost economic potentials and activities which will enhance regional cooperation and integration.

SECOND MEETING
GMS Urban Development
Task Force
14-310-max 203 - Names, Popies Republic of Disa

### **TA Outputs**

- Strategic urban development plans and investment programs prepared and consulted
- Guidance and awareness on the different forms and requirements of private sector participation provided, and
- Assistance to GMS Urban Development Task Force provided.
- Strategic Local Economic Development Plans prepared during TA 7644-REG for preparing the (first)

  GMS Corridor Towns Development Projects

  SECOND MEETING

GMS Urban Development
Task Force

# **TA Components and Key Activities**

- · Urban planning laboratories
  - > convert existing urban plans and investment programs into strategic plans
- · Promoting private sector participation
  - > guidance and awareness building on the different forms and requirements of private sector participation
- GMS Urban Development Task Force
  - > preparation and implementation of events of the GMS Urban Development Task Force

GMS Urban Development Task Force


## **Implementation Arrangements**


TA will be implemented by ADB's Urban Development and Water Division, Southeast Asia Department Executing agencies:

- Cambodia: Ministry of Public Works and Transport;
- Lao PDR: Ministry of Public Works and Transport; and
- Viet Nam: Provincial People's Committees of the participating provinces (Quang Tri province and Tay Ninh province) or other provinces under the second GMS corridor towns development project.

GMS Urban Development

Appendix 13





# **Export Processing Zones (EPZs) in GMS** countries

#### CAMBODIA

- The Council for the Development of Cambodia (CDC) has approved 21 special economic zones (SEZs) across the country, with total investment capital in excess of \$1 billion.
- Seven of these have occupants Sihanoukville SEZ, Phnom Penh SEZ, Manhattan SEZ, Tai Seng Bavet SEZ, Poipet SEZ, Goldfame Pak Shun SEZ, and Koh Kong SEZ. Meanwhile, Sihanoukville Port SEZ is under construction, others are at various stages of development, and some remain undeveloped.

SECOND MEETING GMS Urban Development
Task Force





# **Export Processing Zones (EPZs) in GMS** countries

## PEOPLE'S REPUBLIC OF CHINA (PRC)

- As part of its economic reforms and policy of opening to the world, between 1980 and 1984 China established special economic zones (SEZs) in Shantou, Shenzhen, and Zhuhai in Guangdong Province and Xiamen in Fujian Province and designated the entire island province of Hainan a special economic zone.
- In 1984 China opened 14 other coastal cities to overseas investment (listed north to south): Dalian, Oinhuangdao, Tianjin, Yantai, Qingdao, Lianyungang, Nantong, Shanghai, Ningbo, Wenzhou, Fuzhou, Guangzhou. Zhanijang, and Beihaj.

SECOND MEETING GMS Urban Development Task Force





# **Export Processing Zones (EPZs) in GMS countries**

#### PEOPLE'S REPUBLIC OF CHINA (PRC)

- Since 1985 the central government expanded the coastal areas by establishing the following open economic zones (listed north to south): Liaodong Peninsula, Hebei Province (which surrounds Beijing and Tianjin), Shandong Peninsula, Yangtze River Delta, Xiamen-Zhangzhou-Quanzhou Triangle in southern Fujian Province, Pearl River Delta, and Guangxi. In 1990 the Chinese government decided to open the Pudong New Zone in Shanghai to overseas investment, as well as more cities in the Yang Zi River Valley.
- Since 1992 the State Council has opened a number of border citles and all the capital cities of inland provinces and autonomous regions.

SECOND MEETING

GMS Urban Development
Task Force





# EPZ on the PRC-VIE border

#### Pingxiang-Dong Dang Cross-Border Economic Zone

- · Location: Pingxiang, Guangxi and Dong Dang, Lang Son
- Description: A flagship initiative under the GMS North-South Economic Corridor (NSEC) scheme and the GMS Action Plan; a showcase border-crossing economic zone under the China-ASEAN Free Trade Area; located at border crossings with a total area of 17km², at 8.5 km². It is proposed that Phase II and II Infrastructure Construction of Pingxiang Integrated Free Trade Zone (Chinese side of the CBEZ) be implemented in the period 2013-2020.
- Cost estimates: \$ 322.0 m (150.0 ADB loan+ 80.0 Government Funds+ 92 Private Equity Investment)
- Status: Feasibility Studies for both PRC and VIE sides completed, requires ADB follow TA estimated at USD 5.8 million (3.6-Joint F/S + 2.2 - research on administration and policy packability)
- Remarks: UNDP grant of 600,000 for related research, personnel training and planning efforts; ADB RETA7356 was for the completed feasibility studies; Source: PRC PPT during ECF-5 on 7 Aug 2013 in Bangkok, Thalland

SECOND MEETING

GMS Urban Development
Task Force





# **Cross-Border Economic Zones (CBEZs)**

#### <u>Hekou- Lao Cai Cross-Border Economic Zone</u> <u>Location: Dongxing</u>

- To be built as an experimental zone to deepen PRC-Viet Nam cooperation
- A priority project of the Dongxing National Experimental Zone of Development and Opening-Up
- An important economic zone situated in a node city of the GMS economic corridor that will contribute to the transformation of a transportation corridor into economic growth corridor.
- · Cost estimate: \$ 968 m

GMS Urban Development Task Force

# EPZs on the PRC- LAO PDR or PRC - MYA BORDERS

Longbang-Baise -Tra Linh

Mohan (PRC) - Boten (Lao PDR)

Ruili (PRC)- Muse (Myanmar)

SECOND MEETING

GMS Urban Development
Task Force
W-51 November 2013 \* Kunning, Probles Republic of China





# Export Processing Zones (EPZs) in GMS countries

#### Myanmar

- Special economic zones, which offer tax exemptions (5 years for production, 8 years for high-tech, 2 years for agriculture, livestock breeding and forestry, and 1 year for banking) are undergoing preliminary construction in Sittwe Township and Kyaukoyu Township in Rakhine State.
- Six free trade zones will be Thilawa Port in Yangon, Mawlamvine in Mon State, Myawaddy and Hpa-an in Kayin State, Kyaukphyu in Rakhine State and Pyin Oo Lwin in Mandalay Region.
- The Myanmar Port Authority has been involved in facilitating contracts to develop Myanmar's <u>Special Economic Zones</u>, including a USD \$8.6 billion deal to develop a deep sea port at <u>Dawei</u> called the Dawei Port Project, by Talian-Thai Development).

  SECOND MEETING

GMS Urban Development
Task Force





# Export Processing Zones (EPZs) in GMS countries

#### THAILAND

- Border Economic Zones: Chaing Rai, Tak and Songkhla Provinces.
   New SEZs are expected to be in Mae Sot in Tak; Mae Sai, Chiang Saen and Chiang Khong in Chiang Rai; Ban Phu Nam Ron in Kanchanaburi; Koh Samui; Suvarnabhuml airport; and the provinces of Sa Kaeo, Trat, Sa Kaeo, Trat, Songkhla, Narathiwat, Nakhon Phanom, Nong Khai and Mukdahan.
- Each SEZ would facilitate activity along at least one of three-economic corridors \_ the East-West Corridor linking Vietnam, Laos, Thailand and Myanmar; the North-South Corridor linking northern Thailand, and southern China; and the Southwest Corridor linking Cambodia, Thailand and Dawei, Myanmar.

SECOND MEETING

GMS Urban Development





# Export Processing Zones (EPZs) in GMS countries

#### Viet Nam

## 26 Border-Gate Economic Zones

- 11 border with PRC (DongDang, Chi Ma, Lao Ci, Mong, Cai, North Phong Sinh, Hoanh Mo-Dong Van, Thanh Thuy, Ma Lu Thang, Ta Lung, Tra Linh, Soc Giang)
- 7 border with Lao PDR (Cau Treo, Cha Lo, Nam Giang, Bo Y, Lao Bao, A Dot, Na Meo)
- <u>8 Border with Cambodia (</u>Road 19, Bonue, Moc Bai, Xa Mat, Dong Thap, An Giang, Ha Tien, Long An)

SECOND MEETING

GMS Urban Development Task Force

14-15 Nevember 2015 • Kunning, People's Republic of Chine





#### **Export Processing Zones in the GMS**

#### VIET NAM

26 Border-Gate Economic Zones:

- 11 border with PRC (DongDang, Chi Ma, Lao Ci, Mong, Cai, North Phong Sinh, Hoanh Mo-Dong Van, Thanh Thuy, Ma Lu Thang, Ta Lung, Tra Linh, Soc Giang)
- 7 border with Lao PDR (Cau Treo, Cha Lo, Nam Giang, Bo Y, Lao Bao, A Dot, Na Meo)
- 8 border with Cambodia (Road 19, Bonue,Moc Bai, Xa Mat, Dong Thap,

An Giang, Ha Tien, Long An)

GMS Urban Development
Task Force

# Objective of the PPTA

 To develop feasibility study for Cross-Border Export Processing Zones (CBEPZs) which will qualify for Foreign Direct Investment (FDI), and are bankable (ADB and others)

SECOND MEETING.

GMS Urban Development
Task Force

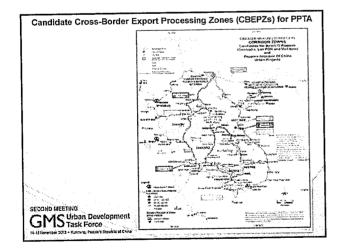
11-13 Powerbor 2017 Known Proper Record of China

# **Discussion of EPZs:**

- Criteria for success, Location, profile, Cross-Border Trade Agreement (CBTA)
- Rational for establishment of EPZs:
  - Labor costs in participating countries
  - World Trade Organization (WTO) quota
  - Access to different sources of raw materials, energy, labor

SECOND MEETING

GMS Urban Development
Task Force
Hall Reservoir Edit + Norming Propers Agreedy at Care



# **Geographic Coverage of PPTA - TBD**

• PRC-VIE border: 3 locations

• THA-LAO border: 2 locations

CAM-VIE border: 1 location

• CAM-THA border 1 location

• MYA-THA border 1 location

Total: 8 locations

SECOND MEETING

GMS Urban Development
Task Force

Listenson 2011 - Remark People Reported Char

# **QUESTIONS FOR DISCUSSION**

- Objective of this PPTA: only feasibility study?
- What about investments? (ADB and others)
- Should RIF include public sector investment pipeline?

GMS Urban Dovelopment
Task Force

# **PPTA Cost**

Feasibility Study - \$1.5 million (TBD) Source — TBD

TMS Urban Development

