



GREATER MEKONG SUBREGION 24th Meeting of the SUBREGIONAL TRANSPORT FORUM

Session 2.

Presentation on the Transport Sector-Related Aspects of the Proposed New GMS Economic Cooperation Program Strategic Framework 2030 and GMS COVID-19 Response and Recovery Plan 2021-2023



GMS-2030 – Strategy Pillars

GMS - 2030

Community

- A people's center Program .
- Expanded attention to Health Cooperation
- Environmental Sustainability and Climate Change.

Connectivity

- Transport
- Energy

Competitiveness

- Trade and Investment Facilitation
- Agriculture
- Tourism
- Urban Development

Other Areas of Cooperation

ICTs, e-commerce, logistics, labor mobility and safe migration, education and skills, special economic zones, emphasis on development partner and private sector participation.





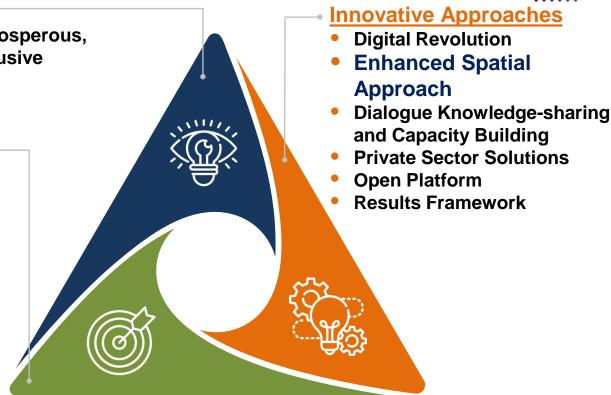


GMS Vision

 a more integrated, prosperous, sustainable, and inclusive subregion

GMS Program Mission

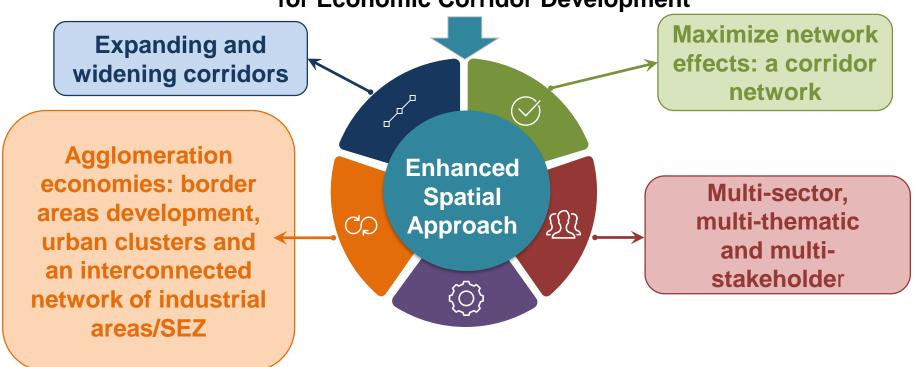
- Focused on fundamental strengths of connectivity, competitiveness, and community
- Embracing 3 core principles of:
- environmental sustainability and resilience,
- internal and external integration,
- inclusivity







GMS 2030 Mission core principles drives the new approach for Economic Corridor Development



Viet Nam 21 January 2021

ADB

Greater Mekong Subregion, 24th Subregional Transport Forum



Internally and Externally Integrated GMS Economic Corridors

How does an Economic Corridor Develop? Stages and Approaches

Transport Logistics **Economic** Corridor Corridor Corridor South Asia **Networks of** Transport and Urban **East Asia Economic** Trade Facilitation Development **Rest of the** Corridors Corridor Corridor World **Regional Cooperation Context Demand-driven approach**

May have some overlap between the stages Viet Nam 21 January 2021





Internally and Externally Integrated GMS Economic Corridors




- Expanding the corridors to link all GMS capitals, main ports and industrial areas
- Link the GMS to other regions
- Multimodal transport system
- A corridors NETWORK

New Configuration of GMS Economic Corridors



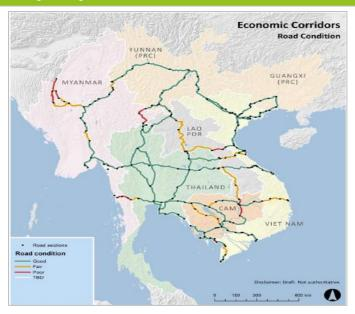
Internally and Externally Integrated GMS Economic Corridors

Greater Mekong Subregion Economic Corridor Routes with Road Condition Overlay



ADB

- Improve the quality of corridors
- Economic Potential (SEZs, traffic and trade, tourism and investment)
- Prioritize Investments



New EC GIS dataset (NSEC=blue, EWEC=green, SEC=pink) overlaid on old EC dataset (yellow) to show routing inaccuracies (choice of wrong roads) in earlier dataset.

Source: ADB. GMS Economic Corridor Assessment Team.

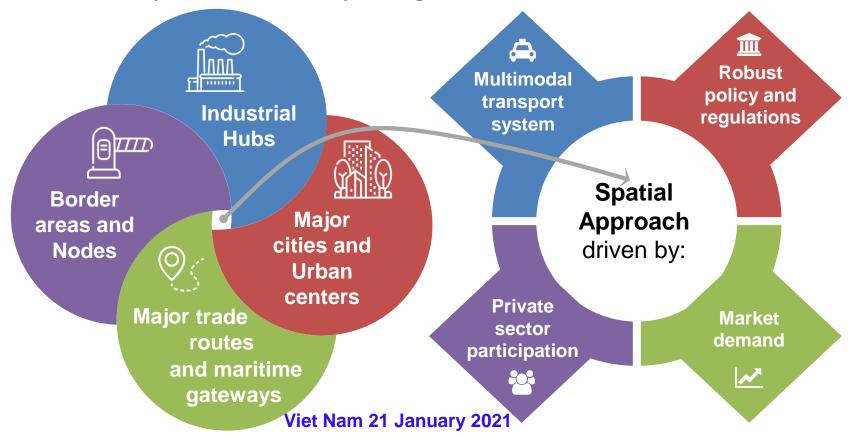
CAM = Cambodia, PRC = People's Republic of China, Lao PDR = Lao People's Democratic Republic , TBD = To be determined. Source: ADB. GMS Economic Corridor Assessment Team..

Viet Nam 21 January 2021





Internally and Externally Integrated GMS Economic Corridors







Inclusive GMS Economic Corridors



Focus on border areas and near ports to support poor populations



Secondary
roads, last mile
infrastructure,
to enhance
access to
markets and
social services



Stimulate growth of local SMEs



Health
interventions
and migration
management
along
economic
corridors



Promote secondary corridor towns within main hubs and linkages to main cities



Greater Mekong Subregion, 24th Subregional Transport Forum Inclusive GMS Economic Corridors



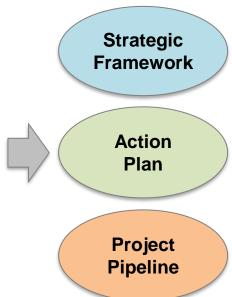
CORRIDOR SECTION SPECIFIC PLANNING

Pilot Initiative:

GMS North-South Economic Corridor in the PRC and Myanmar (NSEC-5)



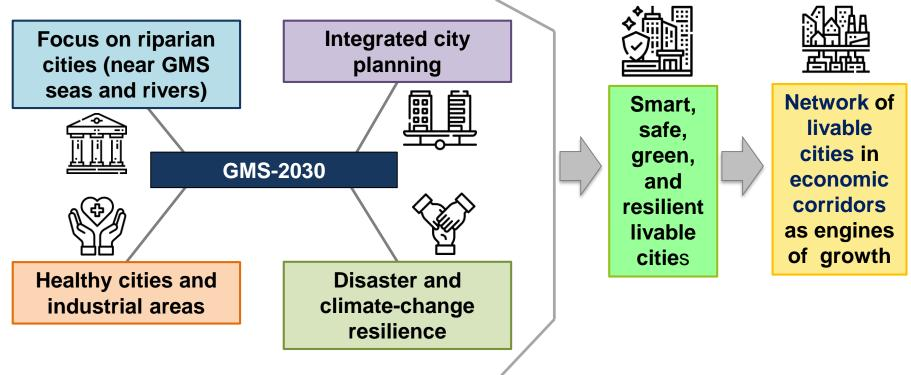








Environmentally Sustainable and Resilient GMS Economic Corridors



Viet Nam 21 January 2021







Session 2.

Presentation on the Transport Sector-Related Aspects of the Proposed New GMS Economic Cooperation Program Strategic Framework 2030 and GMS COVID-19 Response and Recovery Plan 2021-2023

Thank you!