





GMS Regional Investment Framework (RIF) 2022 Progress Report

Transport Sector Lao PDR

Jan 2021

Reported at the 24th Meeting of the GMS Subregional Transport Forum (STF-24) 21 Jan 2021, Ney Pyi Taw, Myanmar (Video conference)





ADB

Overview: 22 Transport Projects – RIF 2022

	No. Projects	Completed	Ongoing/Under Const.	Seeking Financing for FS
	11	1	5	4
11111111111	4		2	2
	3		1	3
- L	4			4
Total	<u>22</u>	1	8	13

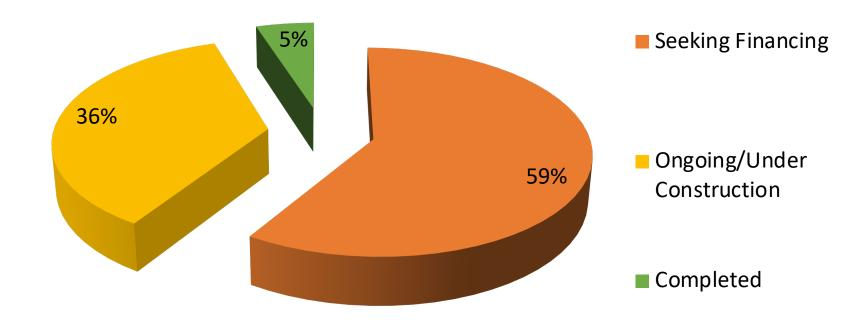






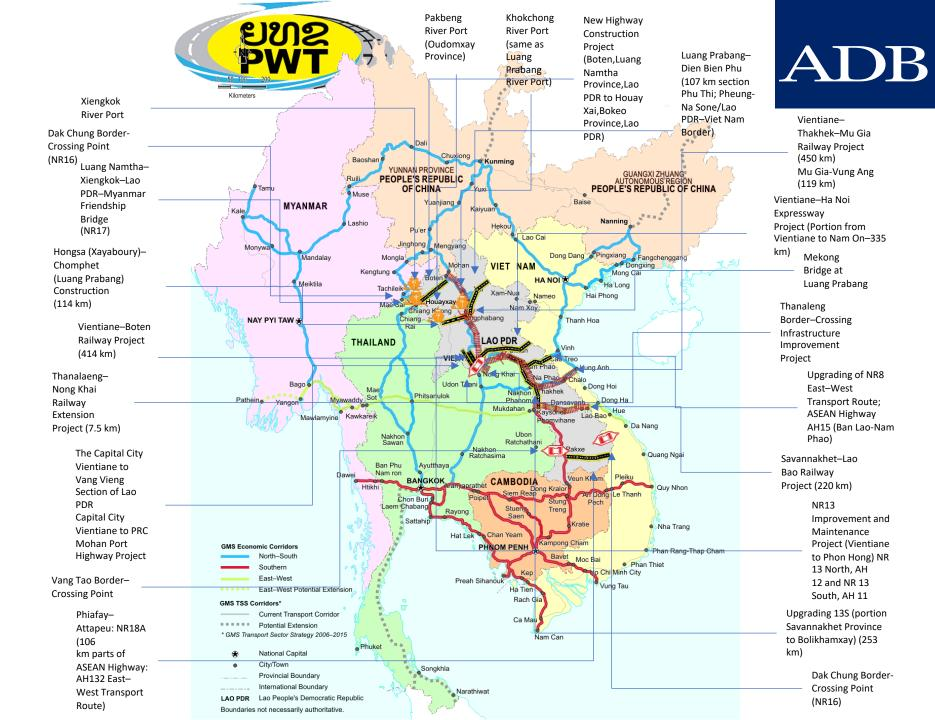
Overview: 22 Transport Projects – RIF 2022

Status of Projects



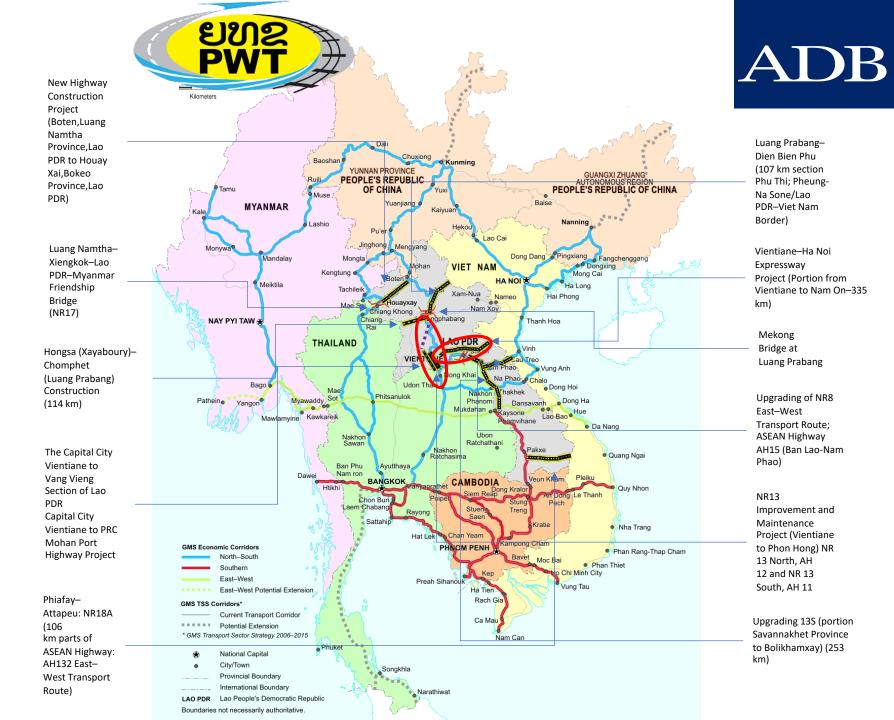


All 22 Project Approximate Locations





11 Roads and Bridges Projects









No.	Project Title	Description	Year of Approval	Latest Cost Estimate (\$ million)	Latest Potential Funding Source and Amount (\$ million)	Status Updates	Key locations and GMS Economic Corridor Alignment	Expected/ Planned Measurable Outputs
1	Vientiane— Ha Noi Expressway Project (Portion from Vientiane to Nam On: 335 km)	linking the two capitals, and it is the top priority project under the Lao PDR and Viet Nam	2020	4,250.0	JICA	Proposed. Preliminary data collection completed in April2018. Request for a further study from JICA on the	Closely parallel with NSEC	
		national investment plans.				best alignment option in Lao side.		
2	The Capital City Vientiane to VangVieng Section of Lao PDR Capital City Vientiane to PRC Mohan Port Highway Project	The capital city Vientiane to Vang Vieng section of Lao PDR capital city Vientiane to PRC Mohan port highway project, about 113.5 kilometers long, the construction period is planned to be 3 years.	2017	1,300.8	PRC	Completed. Section Vientiane to VangVieng, Opened 20 December 2020. Ongoing. Section VangVieng to Luangprabang on detail design.		



5 Railway Projects

YUNNAN PROVINCE GUANGXI ZHUANG AUTONOMOUS REGION PEOPLE'S REPUBLIC OF CHINA PEOPLE'S REPUBLIC OF CHINA MYANMAR Lao Cai Jinghong Mengyang Dong Dang Pingxiang Fangchenggang Mandalay Dongxing Mong Cai VIET NAM Kengtung € Meiktila Xam-Nua Hai Phong Vientiane-Boten Chiana Railway Project NAY PYI TAW Thanh Hoa (414 km) THAILAND Myawaddy Sot Phanom Dansavanh Dong Ha Mukdahan Dansavanh Hue Thanalaeng-Lao Bao Hue Mawlamyine Kawkareik Nong Khai Railway Da Nang Extension Ratchathani Nakhon Ratchasima Project (7.5 km) Quang Ngai Ban Phu Ayutthaya Nam ron BANGKOK CAMBODIA Chon Buri Nha Trang

GMS Economic Corridors

North-South

East-West

* GMS Transport Sector Strategy 2006–2015

City/Town
 Provincial Boundary
 International Boundary
 LaO PDR Lao People's Democratic Republic
Boundaries not necessarily authoritative.

East-West Potential Extension

Current Transport Corridor

Kampong Cham

Phan Rang-Thap Cham

Phan Thiet
Chi Minh City

Vung Tau

PHNOM PENH

Rach Gia

Ca Mau

Preah Sihanouk



Vientiane— Thakhek–Mu Gia Railway Project (450 km) Mu Gia-Vung Ang (119 km)

Savannakhet–Lao Bao Railway Project (220 km)



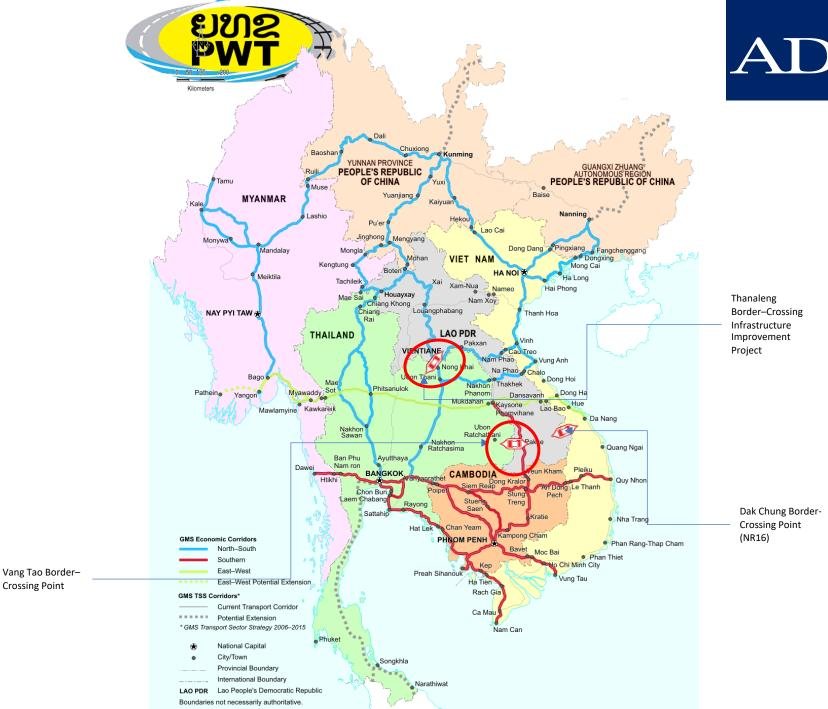




No.	Project Title	Description	Year of Approval	Latest Cost Estimate (\$ million)	Latest Potential Funding Source and Amount (\$ million)	Status Updates	Key locations and GMS Economic Corridor Alignment	Expected/ Planned Measurable Outputs
1	Vientiane– Boten Railway Project (414km)	The Vientiane-Boten Railway Project will connect the Chinese railway in the north of Lao PDR at the Chinese border to Vientianeand can potentially connect soon to the Thai rail line via Nong Khai in the near future. This standard gauge railway with a speed of 160 km/h-200km/h for passenger train and 120 km/h for freight train will form part of the substantial 3,000 km Singapore-Kunming Rail Link	2016	5,800.0	Government ofthePRC— (70%) = 4,060 million \$ Government of the Lao PDR (30%) 1,740 million \$ with total 5,800 million \$	Ongoing. The overall progress up to June 2020 is 90% for fundamental construction	NSEC	
2	Vientiane— Thakhek–Mu Gia Railway Project (450 km) Mu Gia-Vung Ang (119 km)	The Vientiane–Thakhek–Mu Gia Railway Project covers a portion of the spurline of the SKRL. This spurline will connect the Thai railway network to the Vietnamese railway network. The Republic of Korea assisted with a feasibility study.	2020			Proposed. Section: Vientiane—Thakhek (285.82 km): Seeking for investor Section: Thakhek-Mu Gia (139.18 Km): in Progress of Review the Feasibility Study and Complete the Detailed Design, with plan to start the construction before 2025 with PPP investment.	NSEC	



3 Border crossing facility projects









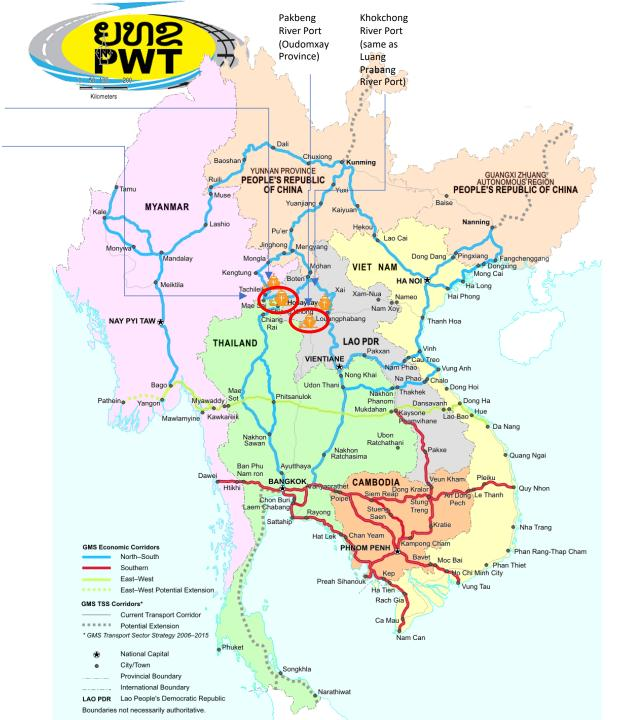


No.	Project Title	Description	Year of Approval	Latest Cost Estimate (\$ million)	Latest Potential Funding Source and Amount (\$ million)	Status Updates	Key locations and GMS Economic Corridor Alignment	Expected/ Planned Measurable Outputs
1	Vang Tao Border– Crossing Point	Chong Mekalong National Road(NR)16isone of the border-crossing points between southernmost Lao PDR and Thailand. The border-crossing facility does not meet the implementation requirements of the GMS Cross-Border Transport Facilitation Agreement (CBTA).	2013	15.0	Government of Lao PDR—15.0	Ongoing. Progress to date is 82%. The project has got postponed to 2019 budget. It is expected to be completed in the 1st quarter of 2020.	NSEC	
2	Thanaleng Border- Crossing Infrastructure Improvement Project	The existing Thanaleng border crossing operates restrictively and inefficiently for both passenger and freight traffic, and this will become more severe as daily freight traffic grows beyond the present 300 trucks and 1,000 passenger cars and buses. There is also an urgent need to separate freight traffic from passenger traffic, and to significantly upgrade the road and other infrastructure.	TBD			Proposed Proposing ADB to provide a study support in order to meet the standard under CBTA requirement like SSI Operation	NSEC	



Xiengkok River Port Dak Chung Border-Crossing Point (NR16)

4 Port and Waterway Projects











No.	Project Title	Description	Year of Approval	Latest Cost Estimate (\$ million)	Latest Potential Funding Source and Amount (\$ million)	Status Updates	Key locations and GMS Economic Corridor Alignment	Expected/ Planned Measurable Outputs
1	Pakbeng River Port (Oudomxay Province)	The town of Pakbeng is situated on the Mekong River, on NR2. It is also on the border between Sayabouly and Oudomxay provinces, at the midpoint between Bokeo and Luang Prabang. As inland transport is becoming more important, especially for tourism, building this river port is necessary.	TBD	13.0	Government of the PRC	Proposed.		
2	Houei Sai River Port	As inland transport is becoming more important, especially for tourism, building this river port is necessary.		1.93		On going. Under GMS2	NSEC	







Summary and Observation

Overall Progress

- In general, around 59% of projects under RIF 2022 remains at the stage of Seeking Financing, while only 1 of the total 23, Completed
- Road & Bridges and Rail being the two sub-sectors showing satisfactory progress
- BC Facilities and Port/Waterways making a very slow progress

Request

- Line agencies requesting ADB to consider providing TA supports for BC Facility Need Assessment / Study, esp. most congested Thanaleng Boarder Crossing Infrastructure Improvement Project.
- Line agencies requesting ADB/JICA to consider a Feasibility Study For Vientiane-Hanoi Express way.

Future Project

• Lao PDR working with WB to develop, Economic Corridor Development Project along NR 2 or Northern EWEC connecting Vietnam and Thailand.







Thank You

Phonethida PHOMMASONE
Department of Planning and Cooperation
Ministry of Public Works and Transport

Lanexang Ave., Vientiane, Lao PDR Email Address/es: phonethida93@gmail.com Tel. No.: +856 20 5666 6732