## Greater Mekong Subregion (GMS) Fifth Meeting of the GMS Urban Development Task Force 25–26 August 2016, Bangkok, Thailand

#### **Summary Proceedings**

#### I. Introduction

- 1. The Fifth Meeting of the GMS Urban Development Task Force was held in Bangkok from 25–26 August 2016. The objectives of the meeting were to (i) update the GMS Regional Investment Framework and progress of the regional and national urban projects included in the GMS Urban Development Strategic Framework 2015–2022; (ii) discuss the concept and applicability of "Urban Green Growth" through knowledge sharing on OECD's Urban Green Growth in Dynamic Asia project, in particular case studies on Bangkok; and (iii) discuss and agree on the next steps including upgrading of the Urban Task Force to the Urban Working Group and preparation of the next regional meeting. The Bangkok Metropolitan Administration (BMA) also organized site visits for the participants to the Dingdaeng wastewater plant and the BMA flood control center. The meeting agenda is provided in **Appendix 1**.
- 2. The meeting was chaired by Ms. Sumitra Pooltong, Strategic Planning Expert, Office of the National Economic and Social Development Board, Thailand. The Meeting was co-chaired by Ms. Tatiana Gallego-Lizon, Director, Urban Development and Water Division (SEUW), Southeast Asia Department (SERD), Asian Development Bank (ADB). GMS Urban Development Task Force members from Cambodia, People's Republic of China (PRC), Lao People's Democratic Republic (PDR), Myanmar, Thailand and Viet Nam and ADB, and representatives from the Organisation for Economic Cooperation and Development (OECD) and the Bangkok Municipal Authority (BMA), participated in the event. The list of meeting participants is provided in **Appendix 2**.

#### II. Opening Session

- Ms. Sumitra Pooltong, Chair, formally opened the meeting by welcoming all participants to Thailand. She noted that the Eighth Economic Corridors Forum, held in Phnom Penh, Cambodia, in early August demonstrated the continuing success of the GMS to gather concerned stakeholders for substantive and fruitful discussions on the GMS program, particularly in terms of urban development and planning, including the vital role of the Special Economic Zones in transforming the GMS Transport Corridors into Economic Corridors. She shared Thailand's approach to urban development in the draft 12th National Economic and Social Development Plan, to be launched in October 2016, which focused on upgrading livings standards for all. The core principles of urban development in Thailand will focus on upgrading the living standard for all. We adhere to the concept of inclusive growth, emphasize on biological safety, environmental friendliness, high quality and easy-access of infrastructural facilities as well as value the community identity, variety and people participation. Thailand will also promote Area-Based developments on each area of Thailand; including, east-west-northsouth areas, border areas, and eastern coast areas, with respects to its unique characteristics and existing activities. She expressed her confidence that the efforts today would lead to a successful and smooth 21th GMS Ministerial Conference in November in Chieng Rai, and looked forward to a dynamic and productive meeting of the Task Force.
- 4. In her opening statement, the Co-Chair welcomed participants and gave a brief overview of discussions and conclusions from the fourth GMS task force meeting. She conveyed her deepest sympathies to the people to Myanmar on the earthquake in Myanmar. She also thanked the government of Thailand for hosting the meeting, and the Thailand resident mission

for sharing the venue for the meeting. She recapped the key takings from the 4th GMS Task Force Meeting in Nay Piy Taw, which aimed to gain a better understanding of the role that 'competitive cities' can play in enhancing subregional cooperation and connectivity, particularly in the border areas. These included (i) discussing the applicability of 'city competitiveness' as a cross-cutting theme in the GMS, illustrating the concept using the border area of Myawaddy (in Myanmar) and Mae Sot (in Thailand); (ii) discussing the study on Cross-border Economic Zones (CBEZs), which has subsequently been finalized; and (iii) endorsing the GMS Urban Development Strategic Framework prior to its presentation at the 20th GMS Ministerial Conference. The agenda for the 5th meeting was structured to expand on the concept of competitiveness, by (i) establishing links to green growth development, and (ii) by exploring strategic approaches to bolster competitiveness across the corridors. The agenda would also cover country reports and updates on the GMS RIF-IP and discussions on the future direction of the task force.

- 5. The Country Director, ADB Thailand Resident Mission welcomed all participants to the resident mission. In the past, urban development and green growth used to be considered conflicting ideas. It is now increasingly clearer that green growth in fact contributes to urban development, and that measures such as reducing pollution and climate change adaptation and measures are increasingly important, given explosive population increases in many urban areas. ADB is privileged to be a long-term partner for urban development in the GMS countries.
- The Chair requested head delegates from each country to provide brief statements. Dr. 6. Bunnarith Meng of Cambodia expressed that Cambodia looked forward to learning from other GMS countries' project experiences, and to seeing on how to translate ongoing discussions and exchanges into future projects. Mr. Yongge Zhao of PRC expressed appreciation for the hard work and impressive results of the GMS urban development agenda to date. Noting the PRC's focus on a new, people-centric approach to development that emphasizes green growth, he emphasized that PRC is open to sharing its experience and learning with all GMS countries. Mr. Phouthasenh Arkhavong of Lao PDR thanked meeting participants, noting that Lao PDR looked forward to learning from, and contributing to, the discussions on urban green growth. Mr. Tun Tun Naing of Myanmar expressed appreciation to the government of Thailand for organizing the meeting. He noted that the previous task force meeting allowed countries to advance their understanding of city competitive and approve the GMS investment framework, and looked forward to implementing and taking forward the projects identified in the framework. Ms. Sumitra Pooltong of Thailand referred to the Eighth Economic Corridors Forum as a demonstration of the success of program in bringing together different stakeholders on transforming transport corridors and economic corridors. She noted that the next national development plan includes a focus on area-based development in Thailand, including along key economic corridors, border areas and seaboard areas. Mr.Duong Hung Cuong of Viet Nam encouraged all GMS countries to continue efforts to work together on the GMS regional cooperation agenda and economic corridors, noting that urban development is an important part of this agenda. GMS countries must continue to pull together efforts to work together on the GMS regional cooperation agenda and economic corridors, noting that the urban development is an important part of this. Mr. Tadashi Matsumoto from OECD noted that green growth is a relatively new area for OECD, and noted that urban issues are becoming increasingly important for economic development

#### III. Session 1: Recent Developments and Other Linkages with the GMS Program

7. Ms. Pinsuda Alexander, Economist, Regional Cooperation and Operations Coordination Division (SERC), SERD, ADB presented updates from GMS meetings and other program developments, and presented on the 3rd progress report for the GMS regional investment framework implementation plan (RIF-IP) and midterm review. She presented a summary of recent GMS meetings, including the Eighth Economic Corridors Forum (ECF-8) held on 4

August 2016 in Phnom Penh, where a key outcome was a reconfiguration of how the GMS economic corridors are defined (which now includes Vientiane and extends corridors further into Myanmar, among other changes). She also shared progress on the regional investment framework implementation plan, including key developments as highlight in recent progress reports. She presented on the upcoming mid-term review, including key objectives of the review and the criteria to be used for determining high priority projects. A copy of Ms. Alexander's presentation is provided in **Appendix 3**.

## IV. Session 2: Country Reports on Progress of National Projects in the Urban Sector Presentations by member country representatives

8. The Chair invited member country representatives to present a report on the progress of national urban projects in their respective countries.

#### Cambodia

9. H.E. Dr. Bunnarith Meng, Deputy Director General, Land Management and Urban Planning of Cambodia presented Cambodia's urbanization and needs, highlighting recent research and analysis. His presentation covered present development conditions in Cambodia, development infrastructure, indicators and patterns of change, economic establishments in Cambodia, and policy gaps and commitments. He noted that the urban task force meetings should balance urban planning and development. He also noted the Prime Minister's direction to balance urban development across the country, including around the Tonle Sap Lake and the country's border zones. A copy of Cambodia's presentation is provided in **Appendix 4.** 

#### **PRC**

10. Mr. Yongge Zhao, Director, Department of Urban and Rural Planning, Ministry of Housing and Urban Rural Development at PRC spoke about urbanization progress in PRC broadly, progress in Guangxi and Yunnan provinces on the GMS urban development agenda, and presented suggestions for cooperation in the future. He noted the Prime Minister's comments that urbanisation is the route to realize modernization, representing the largest potential of domestic demand and the driving force for further development of PRC. He presented key dimensions of city competitiveness and spatial planning Guangxi and Yunnan, highlighted progress and plans in different initiatives, including on transport connectivity and special and border economic zones, and shared some suggestions for future cooperation. A copy of PRC's presentation is provided in **Appendix 5**.

#### Lao PDR

11. Mr. Phouthasenh Arkhavong, Deputy Director General, Department of Housing and Urban Planning, Ministry of Public Works and Transport of Lao PDR highlighted progress in key projects in Lao PDR under the GMS regional investment framework implementation plan (RIF-IP), including the first, second and fourth GMS corridor towns development projects. He also highlighted some key challenges and constraints relating to project implementation, including projected versus actual disbursement, ownership and operations and maintenance of solid waste equipment and landfill sites, and recent collection to sustain infrastructure operation and urban services. A copy of Lao PDR's presentation is provided in **Appendix 6.** 

#### Myanmar

12. Ms. Hlaing Maw Oo, Secretary, Yangon City Development Committee, from Myanmar presented status and progress on key ongoing projects in the country, including on pro-poor

community infrastructure and basic services, urban management, urban services improvement in Mandalay, and ongoing master and development planning initiatives in Yangon. She highlighted progress on the national spatial development framework plan, which adopted a concept of bi-polar development in Yangon and Mandalay while also practicing decentralization and balanced development. She also highlighted key lessons learned, including on the importance of community participation, human resource and time management, and the importance of land acquisition. A copy of Myanmar's presentation is presented in **Appendix 7**.

#### Thailand

13. Ms. Sansanee Srisukri, Expert on City Planning Analysis, Department of Public Works and Town & Country Planning, Ministry of Interior gave the presentation for the delegation of Thailand. She noted that Thailand had limited projects under the GMS urban development strategic framework and investment program, with one investment technical assistance (TA) on cross border economic zone development, and seven pipeline projects (two investments and five TAs). She highlighted the role of urban development in Thailand's current economic policy nd vision, include the demarcation of the outer ring, comprising border SEZs, and the inner zone, comprising cluster SEZs and the eastern economic corridor (EEC). With respect to the EEC, located near Bangkok, this area is planned to be developed as an industrial base for the region. She highlighted key success factors, including law and regulations, infrastructure, incentive packages, human resource development focus sectors, technology and logistics that would make this possible. A copy of Thailand's presentation is presented in **Appendix 8**.

#### **Viet Nam**

14. Mr. Duong Hung Cuong, Director of GMS Program, Foreign Economic Relations Department, Ministry of Planning and Investment from Viet Nam focused his presentation on progress under the second GMS corridor towns development project and the broader corridor towns development agenda. He highlighted key objectives, achievements and challenges under the project, and also opportunities, constraints and lessons learned. Key lessons highlighted included the need to continuously update the RIF framework in line with actual implementation, the need to improve criteria for selection of provinces and high priority investments, and how to utilize financing effectively in light of Vietnam's graduation from concessional financing in the near future. A copy of Vietnam's presentation is presented in **Appendix 9**.

#### **Discussions**

The Co-Chair requested member countries to raise any questions or clarifications from the morning session. Myanmar asked about the status of the fourth GMS corridor towns development project and inclusion of Myanmar in the project. The Co-Chair noted that the project, whose concept note is due for approval in September this year, currently included Cambodia and Lao PDR. She also noted that the project is not currently included in Myanmar's Country Operations Business Plan (COBP). PRC requested Lao PDR to elaborate on some of the difficulties noted in Lao PDR's presentations in terms of challenges associated with crossborder economic zones and corridors. Lao PDR clarified that it had limited experience on what steps were needed to position itself to derive sustainable benefits from the project, and requested meeting participants to continue to share their feedback and lessons learned in this regard. Cambodia requested an update on the status of capacity development TA on economic zones and urban management in border areas, which also focuses on spatial planning. Ms. Eri Honda, Principal Urban Development Specialist, Urban Development and Water Division, ADB said that the selection process for recruiting consultants for this TA is ongoing, with consultant activities expected to commence in early 2017. With regards to implementation arrangements, the GMS focal points in respective countries would be asked to nominate the relevant Ministries

who would be involved with implementation of the TA. Thailand noted that the TA focused on capacity building and training, presented earlier as part of Thailand's country program, required implementation arrangements that cut across different sectors both in the respective GMS countries and at the ADB, and that, with coordination across these different parties, project implementation could begin.

#### V. Session 3

### Session 3a. Presentation of Urban Green Growth and Climate Change Resilience in Bangkok

16. Mr. Jarupong Pengglieng, Chief of Vehicular Emission Control Sub-division, Department of Environment, Bangkok Metropolitan Administration (BMA) presented green growth and climate change resilience initiatives in Bangkok, including a 12-month green growth project in Bangkok which sought to assess the impact of urban green growth and sustainability policies on economic performance and environmental quality. He highlighted the potential, and challenges, associated with green growth in the Bangkok metropolitan region, including with respect to improving public transport through land use policies, fostering renewable energy use and energy efficiency, improving efficiency of water distribution and wastewater treatment, improving solid waste management and resilience to floods. He also highlighted BMA's mitigation and adaptation strategies and plans. A copy of BMA's presentation is presented in **Appendix 10**. Subsequent discussions on the presentation included a discussion on the source of resources for implementation of BMA's program, the impact of houses along canals on flooding, and the city's bicycle program.

### Session 3b. Presentation on OECD's Urban Green Growth and Climate Change Resilience in Bangkok

Mr. Tadashi Matsumoto, Project Manager, Green Growth/Knowledge Southeast Asia. Organisation for Economic Cooperation and Development (OECD) presented on OECD's project on urban green growth in Dynamic Asia, including the project framework, key findings. and next steps. The project explored how green growth could be promoted in fast-growing cities in Asia, including through developing a conceptual framework, 5 city-based case studies, knowledge sharing workshops and a synthesis report. The presentation noted that cities are focal points for growth but also for environmental externalities and vulnerabilities, highlighting issues such as air quality, solid waste management, and resilience to foods. He noted that cities can and should pursue policies that maximize policy complementarities, such as green infrastructure, waste-to-energy facility economic and social co-benefits and land use. He also noted the use of demand-side policies, including through tariffs and fees, to influence people's behaviour; and the need to mainstream urban resilience. A copy of OECD's presentation is presented in Appendix 11. Subsequent discussion on the presentation included how OECD could engage with cities on urban development strategies and building codes, on the challenges on applying these green growth principles to smaller cities and towns, and on how the partnership between OECD, GMS countries and the ADB could be further developed.

#### VI. Session 4

### Session 4a Presentation of ADB on Competitive Cities and GMS Corridor Towns Development Approach

18. Ms. Eri Honda, Principal Urban Development Specialist, Urban Development and Water Division, SERD made a presentation about the current versus potential approaches for developing corridor towns in the GMS. She noted that current projects are providing much

needed urban infrastructure mainly focused in "along corridor" towns, but not yet on "border towns" or economies of urban areas and their hinterlands which are critical areas for countries. She highlighted the need for a more comprehensive approach through an integrated multi-level institutional framework. She presented two case studies that adopted alternative approaches to the approach taken in the GMS, namely (i) a supra-national model adopted by the Maputo Corridor Company (MCC) in South Africa and Mozambique and (ii) a national collaboration model adopted by the Initiative for the Integration of Regional Infrastructure in South America (IIRSA), covering Argentina, Uruguay, Paraguay, Brazil, and Venezuela. She highlighted three key areas for capacity development, namely strengthening of diagnostics to identify priority infrastructure, strengthening skills and systems for national funding agencies and implementing organizations, and catalytic resourcing of financing through different funding channels including development agencies, climate funds and the private sector. A copy of the presentation is included in **Appendix 12.** 

- 19. The Co-Chair invited different participants to share their views on the presentation, particularly with regard to some of the questions posed, including on which models seemed most appropriate for coordinating corridor development across GMS countries (i.e. a supranational model like MCC or a national collaboration model like IIRSA), on how countries should coordinate corridor activities and financing internally, how the institutional framework for corridor implementation should be upgraded, and which partners could support such activities. The Co-Chair noted that a copy of the paper was provided as part of the meeting agenda, and requested participants to share any detailed comments in the coming weeks.
- 20. Thailand requested more information on criteria for the selection of infrastructure and cities and towns moving forward, as the cities and town selected in the different countries are of different sizes with different characteristics. Thailand also highlighted ongoing initiatives between Thailand-Cambodia and Thailand-Myanmar, and noted that a joint committee had been established to streamline the necessary transport infrastructure linkage across borders and special economic zones. With respect to selection criteria, Ms. Honda, ADB, noted that the projects done under the GMS corridor towns projects at present appeared to be focusing mostly on localized needs of towns within countries, and less so on regional infrastructure and broader economic development per se. Developing appropriate criteria for selection of towns was a key motivation for the study.
- 21. The Viet Nam delegation noted that a model with multiple countries (like IIRSA) may be more appropriate than a model for just two countries (like MCC). PRC shared their experience in putting together a "blue book" assessing the competitiveness of different Chinese cities. They noted the importance of research and measurement as a key to understanding competitiveness, and suggested that perhaps similar metrics and criteria could be developed to assess cities across the GMS. Cambodia suggested that development along economic corridors should be better distributed along the corridor, rather than being overly focused on discrete points or nodes along the corridor, where benefits may be too concentrated. On this point, Ms. Alexander, ADB, noted that a number of GMS interventions in other sectors and areas, such as in transport, agricultural value chains and social and human resource development, served to complement the urban investments in the corridor towns.
- 22. The Co-Chair invited PRC and Lao PDR to share their experience on the cross-border development zones, and particularly the engagement of the private concessionaire. PRC noted that the model in along the border with Lao PDR was a PPP model that was similar to the MCC model. The key to success in these projects was to understand how the private sector could minimize risks and maximize benefits from such initiatives. Lao PDR noted that importance of linking the economic corridor towns to the border towns. At present, it is not clear how these projects would impact other areas along the road, as in some cases the roads have already

deteriorate. Lao PDR also noted the importance of harmonizing policies and regulations on both sides of the border.

#### **Session 4b: Next Steps**

- 23. Ms. Pinsuda Alexander, Economist, SERC, SERD, ADB reminded meeting participants of the evolution of the urban task force since 2012 and the terms of reference of the task force. She posed the question as to whether (and when) the task force should be upgraded to a working group, and how the composition of such a working group may be decided. She also sought feedback on the process and timing on when such an upgrade could take place. She noted that the task force is currently funded through a broader GMS TA, and that financing under this TA was becoming more limited.
- 24. The Chair noted that a key aspect in making this decision was to better define the deliverables of such a working group. The Co-Chair noted that concrete projects and investments would help to justify upgrading the task force to a working group. With regards to the composition of the task force or working group, this would depend on the future scope of work, and would need to be decided by each country.
- 25. Myanmar noted that a "task force" implies that there is a task for a discrete period of time which would cease to exist once the task is completed. A "working group" may have a different signal in terms of longer-term engagement. Viet Nam shared their view that it was not immediately clear if there was would be a very different function of the task force versus the working group, but that the working group may be a more sustainable. They also noted that new deliverables for the upcoming Ministerial meeting was unlikely, given other priorities and the limited amount of time between now and the Ministerial meeting.
- 26. On composition of the task force or the future working group, Cambodia noted that a discussion was needed within the national GMS Secretariat to ensure the correct Ministries were represented. As an example, it was noted that the Ministry of Public Works and Transport in Cambodia was responsible for the urban infrastructure for GMS projects, but were not represented in Cambodia's delegation for the Task Force. Myanmar noted that GMS National Coordinators had already been nominated to participate in the urban task force meetings, and that these focal points should coordinate across relevant line Ministries and implementing agencies to ensure participation and/or inputs of the relevant agencies PRC concurred that members should be allowed to come from different Ministries, depending on the topics and terms of reference for the working group. Thailand noted that ensuring participation of the relevant implementing agencies, for example those involved with implementation of Thailand-Cambodia and Thailand-Myanmar projects, in addition to planning agencies was very important for the future, particularly as the upstream planning and thinking around turning transportation corridors into economic corridors took place. Lao PDR noted that further internal consultations would be needed on this issue in Lao PDR.
- 27. Ms. Alexander noted that the urban task force was viewed as being an active group with some good achievements, in contrast to some other sectorial working groups that had been less active. As such, the issue of upgrading the task force to a working group, and confirmation of terms of reference for such a group, could be raised at a future Ministerial meeting for endorsement. In terms of next steps, views on the creation of such a working group could be sought between now and the next GMS Senior Officials Meeting, and, if consensus is reached, a proposal could be taken forward at the GMS Ministerial Conference. The Chair noted that, as the host of this year's meetings, Thailand can put forward this issue for deliberations as part of the GMS Senior Officials Meetings.

28. The Co-Chair confirmed that there were no objections to including border economic zones within the mandate of the task force (and/or a subsequent working group).

#### VII. Site Visits - Dindaeng Wastewater Plant and BMA Flood Control Center

29. The Bangkok Metropolitan Administration (BMA) organized site visits for the participants to the Dingdaeng wastewater plant and the BMA flood control center. It was the first time to conduct site visits as part of the GMS Urban TF meeting. Meeting participants learned about the application of advanced technologies to wastewater management and flood control in Bangkok, and active discussions were held during the Q&A sessions. The site visits also provided an opportunity for participants to interact in a more relaxed atmosphere.

#### VIII. Closing Session

30. In closing and on behalf of the Chair, the Co-Chair presented a summary of the proceedings. The meeting discussed concepts including urban green growth, economic competitiveness and corridor development, and how these apply and link together in the GMS, including through presentations by the BMA and OECD. The meeting discussed the current status and updates to the RIF-IP, including updates from each of the six GMS countries and recommendations on how to update the RIF-IP moving forward. The ADB presented a paper on GMS competitive cities and the corridor town development approach, and on steps towards institutionalizing and coordinating development of infrastructure amongst multiple countries, with subsequent discussions. Potential outputs for the urban task force for the year were discussed. The possibility of upgrading the task force to a working group was also discussed.

#### 31. In terms of next steps and timelines:

- i) The paper on GMS competitive cities and the corridor town development approach, titled Fostering Competitive Cities and Urban Areas in the GMS-building inclusive economic clusters sustainably, will be circulated by ADB for final comments. Once finalized, it can be considered as an output of the urban task force, and published for the 21st Ministerial Conference to be held December 1, 2016 in Chiang Rai, Thailand.
- ii) Follow-up work to refine the GMS corridor towns development approach to strengthen the linkage between GMS corridor towns development projects and overall GMS economic growth can be undertaken under the ongoing ADB CDTA 8989-REG: GMS Capacity Development for Economic Zones in Border Areas.
- iii) The technical note on *Special Economic Zones in the GMS* will be published for the 21st Ministerial Conference, as an additional output of the urban task force.
- iv) The proposal to upgrade the task force for urban development to a working group requires further consultations at different levels for each country. Thailand, as host, can put forward this issue for deliberations during upcoming GMS Senior Officials meetings.
- v) The possibility of developing more structured, 3-year rolling work plans, in addition to the RIF-IP, will be further discussed. Border economic zones will be considered part of the scope of the task force moving forward.
- vi) The date, time and location of the next Urban Task Force meeting next year, to be held in Viet Nam, will be confirmed.

- 32. The Co-Chair concluded closing remarks by requesting final feedback and comments from country delegations.
- 33. **Cambodia** noted that, with regard to upgrading the task force, further internal discussions were needed, including to determine the most appropriate stakeholders to contribute to the forum in the future. Cambodia was supportive of including cross-border economic zones. Moving ahead, Cambodia recommended the inclusion of further policy and planning studies in the RIF-IP.
- 34. **PRC** expressed appreciation for the platform provided by the urban task force. For the work plan moving forward, more focused activities on the two themes, city competitiveness and green growth, could be considered. For example, more in-depth local case studies, perhaps from the host country hosting the meeting, could be considered.
- 35. **Lao PDR** welcomed the opportunity to learn from discussions on how green growth can be achieved alongside urban development. The scale of urbanization is different in Lao PDR, given the smaller size of the country, and that bringing access, electricity, water supply, sanitation and other services to rural areas remained a priority. Regarding the Special Economic Zone in Lao PDR, it was noted that this is under the mandate of the Prime Minister's Office, but that the Ministry of Public Works and Transport would help to support and coordinate any necessary discussions. Moving forward, Lao PDR will have further internal consultations on the possibility of, and composition of, a working group.
- 36. **Myanmar** expressed appreciation to the government of Thailand and to the ADB for organizing the meeting. Myanmar looks forward to taking some of the themes discussed forward, including through a project on green growth, in partnership with the Rockefeller Foundation, in Mandalay. In terms of corridor development, there was good work underway, but also still many missing links in Myanmar to ensure connectivity of the border towns. Myanmar will continue to develop corridor towns, and develop these missing links, moving forward.
- 37. **Thailand** appreciated the informal, open and collaborative discussions during the task force. On the issue of competitiveness and green growth, Thailand agrees and supports the inclusion of cross border towns as part of the urban program. Moving forward, Thailand recommended bundling TA and investment components of future projects.
- 38. **Viet Nam** appreciated the meaningful discussions on how to integrate climate resilience and urban green growth into traditional infrastructure development programs. Viet Nam would be honored to host the next meeting of the task force, and looked forward to further discussions to finalize the key topics and agenda for the meeting.
- 39. **ADB** confirmed that it will prepare and circulate draft proceedings from the meeting for comments, also requested countries to share any remaining comments for the finalization of the competitiveness paper.
- 40. The Co-Chair thanked all participants for their sincere and engaged participation, and looked forward to the Sixth meeting of the task force next year.





25-26 August 2016, Bangkok, Thailand

#### **PROVISIONAL AGENDA**

(as of 18 August 2016)

#### **Meeting Objectives**

- Update the GMS Regional Investment Framework and progress of the regional and national urban projects included in the GMS Urban Development Strategic Framework 2015–2022.
- Discuss the concept and applicability of "Urban Green Growth" through knowledge sharing on OECD's Urban Green Growth in Dynamic Asia project, in particular case studies on Bangkok and Hai Phong.
- Discuss and agree on the next steps including upgrading of the Urban Task Force to the Urban Working Group and preparation of the next regional meeting.

Chair:	Khun Sumitra Pooltong, GMS National Focal, Strategic Planning Expert, Office of the National Economic and Social Development Board (NESDB), Thailand
Co-Chair:	Ms. Tatiana Gallego Lizon, Director, Urban Development and Water Division (SEUW), Southeast Asia Department (SERD), Asian Development Bank (ADB)

DAY 1: 25 August 2016, Thursday			
0830-0900	Registration		
0900-0930 (30 mins)	<ul> <li>Opening Session</li> <li>Welcome Remarks by Chair</li> <li>Introductory Remarks and Recap of 4<sup>th</sup> GMS Task Force Meeting on Urban Development by Co-Chair</li> <li>Brief statements of Heads of Country Delegations and Mr. Yasushi Negishi, Country Director, ADB Resident Mission in Thailand</li> <li>Group Photo</li> </ul>		
0930-0945	Coffee, Tea Break		

DAY 1: 25 Augu	st 2016, Thursday			
0945-1000	Session 1. Recent Developments and Other Linkages with the GMS Program			
(15 mins)	1. Updates from GMS meetings and Other Program Developments			
	2. Presentation of the 3 <sup>rd</sup> Progress Report for the GMS Regional Investment			
	Framework Implementation Plan (RIF-IP) and Midterm Review			
	<ul> <li>Ms. Pinsuda Alexander, Economist (Regional Cooperation), Regional</li> </ul>			
	Cooperation and Operations Coordination Division (SERC), SERD, ADB			
1000-1200	Session 2: Country Report on Progress of National Projects in the Urban			
(15 mins per	Sector – Presentations by member country representatives			
country)	Country Presentations of:			
	Cambodia			
	People's Republic of China			
	Lao People's Democratic Republic			
	Myanmar			
	Thailand			
	Viet Nam			
	Questions and Answers (30 mins)			
1200-1330	Lunch			
	Venue: Red Sky, Centara Grand at Central World, 55 <sup>th</sup> Floor			
1330-1400	Session 3a: Presentation on OECD's Urban Green Growth in Dynamic Asia			
(30 mins)	project			
	Mr. Tadashi Matsumoto, OECD			
1400-1430	Session 3b: Presentation on Urban Green Growth and Climate Change			
(30 mins)	Resilience in Bangkok			
	Mr. Jarupong Pengglieng, Bangkok Metropolitan Administration			
1430-1500	Session 3c: Discussion on Approaches to Achieve Green Growth			
(30 mins)	• •			
1500-1530	Coffee, Tea Break			
1530-1600	Session 4a: Presentation of ADB on Competitive Cities and GMS Corridor			
(30 mins)	Towns Development Approach			
	Ms. Eri Honda, Principal Urban Development Specialist, Urban			
	Development and Water Division, SERD, ADB			
1600-1700	Session 4b: Next Steps			
(60 mins)	GMS Corridor Towns Development Approach towards Competitive			

<b>DAY 1: 25 Augu</b>	st 2016, Thursday			
	Cities			
	Upgrading the Urban Task Force to the Urban Working Group			
	<ul> <li>Next meeting (6<sup>th</sup> Urban TF Meeting or 1<sup>st</sup> Urban WG Meeting? Date,</li> </ul>			
	host, venue, theme)			
	Other matters			
1830-2000	Dinner hosted by Thailand			
	Venue: Intercontinental Hotel			
<b>DAY 2: 26 Augu</b>	DAY 2: 26 August 2016, Friday			
0830-1200	Site Visit			
(half day)	Dindaeng Wastewater Plant and BMA Flood Control Center, BMA Hall			
1200-1330	Lunch			
	Venue: The World, Centara Grand at Central World, 24th Floor			
1330-1400	Closing Session			
(30 mins)	Wrap-up by Co-Chair			
	Concluding Remarks by Chair			

#### LIST OF PARTICIPANTS

(as of 25 August 2016)

#### **CAMBODIA**

Dr. Bunnarith Meng Designation **Deputy Director General** 1

> Agency Ministry of Land Management, Urban Planning

and Construction

771-773, Monivong Blvd., Phnom Penh Address

Telephone (855) 12 449945

Fax

Mobile

Email bunnarithmg@yahoo.com

2 Mr. Tou Sothou Designation Director

> Ministry of Land Management, Urban Planning Agency

> > and Construction

Address 771-773, Preah Monivong Blvd., Phnom Penh

(855) 12 792777 Telephone

Fax

Mobile

Email thouranden@yahoo.com

3 Ms. Song Rany Designation Official of the GMS National Secretariat

> Agency Council for the Development of Cambodia Address Government Palace, Sisowath Quay, Wat

Phnom, Phnom Penh

Telephone

Fax

Mobile +855 92 2253333 Email Song.rany@gmail.com

#### **PRC**

4 Mr. Yongge Zhao Designation : Director

Agency : Department of Urban and Rural Planning,

Ministry of Housing and Urban Rural

Development

Address : No. 9, San Li He Road, Hai Dian District, Beijing,

100835, PRC

Telephone : 86 010 58933535 Fax : 86 010 58933414 Mobile : 86 13601300116 Email : 576419469@qq.com

5 Mr. Jiang Hong Designation : Deputy Director

Agency : National Development and Reform Commission

Address : S.38 Yuetan, Beijing PRC

Telephone : 86 010 68502075 Fax : 86 010 68502873 Mobile : 86 15010117611 Email : tiger7406@163.com

6 Ms. Sufan Guo Designation : Section Chief

Agency : Ministry of Commerce

Address : 2 Dong Chang An Street, Beijing, PRC

Telephone : 86 010 65197035 Fax : 86 010 65197980 Mobile : 86 1500228697

Email : quosufan@mofcom.gov.cn

7 Mr. Lei Zhuning Designation : Deputy Director/Associate Professor

Agency : Institute of Myanmar Studies, Yunnan Academy of

**Social Sciences** 

Address : 577 Huangchengxi Road, Kunming 650034, PRC

Telephone : 86 871 641 75672 Fax : 86 871 64142394 Mobile : 86 13987627107 Email : leizhuning@sina.com

#### **LAO PDR**

B Mr. Phouthasenh Arkhavong Designation : Deputy Director General, Department of Housing

and Urban Planning

Agency : Ministry of Public Works and Transport Address : Lane Xang Avenue, Vientiane, Lao PDR

Telephone : 85621 412282 Fax : 85621 911333 Mobile : 85620 2222981

Email : aphouthasenh@hotmail.com,

vasalysisavath@hotmail.com

9 Mr. Phonexay Chanthavong Designation : Deputy Director of Division, Department of

Import and Export

Agency : Ministry of Industry and Commerce

Address : Phon Xay Road, Vientiane, Lao PDR P.O. Box 4107

Telephone : 85621 413901 Fax : 85621 454224 Mobile : 85620 56497397

Email : phonexay.c@laomoic.org

10 Mr. Amnouay Hanthongxay Designation : Technical Officer

Agency : Planning and Cooperation Department, Ministry

of Environment and Natural Resources

Address : Telephone :

Fax

Mobile : 85620 23037806

Email : amnouay\_th@yahoo.com

#### **MYANMAR**

11 Mr. Tun Tun Naing Designation Permanent Secretary and Director General

Agency : Ministry of National Planning and Economic

Development

Building No. 1, Zeya Htarni Road, Nay Pyi Taw Address

Telephone +95 67 407342; +95 67 407147

Fax +95 67 407027 +95 9860 1572 Mobile

: tuntunnaing@gmail.com; dgferd@mptmail.com.mm Email

**Deputy Director General** 12 Ms. Aye Aye Myint Designation

Ministry of Construction Agency

: Office No. 40, Nay Pyi Taw, Myanmar Address

: +9567 407 314 Telephone : +9567 407 536 Fax

Mobile

Email ayegemmt@gmail.com

Designation : Secretary 13 Ms. Hlaing Maw Oo

Agency Yangon City DevelopmentYangon City Hall, Yangon Yangon City Development Committee

Address

: +951 254710 Telephone : +951 246016 Fax Mobile : +959 8302267

: hlaingmawoohock@gmail.com Email

#### **THAILAND**

14 Ms. Sumitra Pooltong Designation : Strategic Planning Expert

Agency : Office of the National Economic and Social

Development Board

Address : 962 Krung Kasem Rd., Pomprab, Bangkok

Telephone : +662 280 4085 ext. 6401

Fax : +662 280 8005 Mobile : +66 81 9004308 Email : Sumitra@nesdb.go.th

15 Ms. Sansanee Srisukri Designation : Expert on City Planning Analysis

Agency : Department of Public Works and Town &

Country Planning, Ministry of Interior

Address : 224 Rama 9 Road, Huay–Kwang, Bangkok

Telephone : +662 201 8338 Fax : +662 245 8792 Mobile : +668 1986 1728

Email : nui\_sansanee@hotmail.com

16 Ms. Prembun Vorasapakarn Designation : Plan and Policy Analyst

Agency : Office of the National Economic and Social

**Development Board** 

Address : 962 Krung Kasem Rd., Pomprab, Bangkok

Telephone : +662 280 4085 ext. 6410

Fax : +662 280 8005 Mobile : +66 98 6895677

Email : prembun@nesdb.go.th

17 Ms. Suthirat Vanasrisawasd Designation : Policy and Plan Analyst, Senior Professional

Level

Agency : Office of the National Economic and Social

Development Board

Address : 962 Krung Kasem Rd., Pomprab, Bangkok

Telephone : +662 280 4085 ext. 6403

Fax : +662 280 8005 Mobile : +66 89 4479079 Email : suthirat@nesdb.go.th 18 Mr. Ongart Designation : Policy and Plan Analyst, Practitioner Level

Agency : Office of the National Economic and Social

Development Board

Address : 962 Krung Kasem Rd., Pomprab, Bangkok

Telephone : +662 280 4085 ext. 6411

Fax : +662 280 8005 Mobile : +66 81 8312355 Email : ongart@nesdb.go.th

19 Ms. Arpapa Atipakya Designation : Plan and Policy Analyst

Rukkhawattanakul

Agency : Office of the National Economic and Social

Development Board

Address : 962 Krung Kasem Rd., Pomprab, Bangkok

Telephone : +662 280 4085 ext. 4309

Fax : +662 280 8005

Mobile

Email : arpapa@nesdb.go.th

20 Mr. Ekasit Rattanapan Designation : Plan and Policy Analyst

Agency : Office of the National Economic and Social

**Development Board** 

Address : 962 Krung Kasem Rd., Pomprab, Bangkok

Telephone : +662 280 4085 ext. 4317

Fax : +662 280 8005

Mobile

Email : ekasit@nesdb.go.th

21 Mr. Jarupong Pengglieng Designation : Chief of Vehicle Emission Control Subdivision

Agency : Bangkok Metropolitan Administration
Address : 111 Mitmaitree Road, Dindaeng District,

Bangkok 10400

Telephone : +662 245 6092 Fax : +662 246 8114 Mobile : +66 86 7817298

Email : Jarupong\_p16@hotmail.com

22 Ms. Rungrat Kwanoum Designation : Foreign Relations Officer, Senior Professional

Level

Agency : Department of Public Works and Town &

Country Planning, Ministry of Interior

Address : 224 Rama 9 Road, Huay–Kwang, Bangkok

Telephone : +662 299 4478 Fax : +662 2994477 Mobile : +66 81 9131798

Email : rungratkob@yahoo.com

23 Ms. Wiyada Songkittipakdee Designation : Town Planner, Senior Professional Level

Agency : Department of Public Works and Town &

Country Planning, Ministry of Interior

Address : 224 Rama 9 Road, Huay–Kwang, Bangkok

Telephone : +662 201 8137
Fax : +662 246 2210
Mobile : +669 57 195451
Email : Linly71@hotmail.com

24 Mr. Panit Pujinda Designation : Assistant Professor

Agency : Chulalongkorn University

Address : Payatai Rd., Wangmai, Pathumwan, Bangkok

Telephone : +662 218 4441

Fax : +662 218 4440

Mobile : +66 81 0131212

Email : pujinda@gmail.com

#### **VIET NAM**

25 Mr. Duong Hung Cuong Designation : Director

Agency : Foreign Economic Relations Department, Ministry

of Planning and Investment

Address : 6B, Hoang Dieu, Ha Noi

Telephone : +840 8043029 Fax : +844 8230161 Mobile : 0913583546

Email : cuongmpi@gmail.com

26 Mr. Hoang Vinh Hung Designation : Head of Division

Agency : Division of Urban Development Management,

Urban Development Agency, Ministry of

Construction

Address : 37 Le Dai Hanh Street, Hai Ba Trung, Ha Noi

Telephone : +84 84 39747694 Fax : +84 84 39747421 Mobile : +84 946238588

Email : hoangvinhhung@moc.gov.vn

27 Mr. Cam Anh Tuan Designation : Officer

Agency : Department for Infrastructure and Urban Center,

Ministry of Planning and Investment

Address : 6B Hoang Dieu, Ba Dinh, Ha Noi

Telephone : +84 844488 Fax : +84 8230161 Mobile : +84903369689

Email : camanthuan@googlemail.com

#### ORGANISATION FOR ECONOMIC COOPERATION AND DEVELOPMENT

28 Mr. Tadashi Matsumoto Designation : Project Manager, Green Growth/Knowledge

Southeast Asia

Agency : Regional Development Policy, Public Governance

and Territorial Development Directorate, Organisation for Economic Cooperation and

Development

Address : 2, rue Andre Pascal – 75775 Paris

Telephone

Fax : Mobile :

Email : Tadashi.MATSUMOTO@oecd.org

#### ASIAN DEVELOPMENT BANK

29 Ms. Tatiana Gallego Lizon Designation : Director

Agency : Urban Development and Water Division, SERD

(SEUW), Asian Development Bank

Address : #6 ADB Ave., Mandaluyong City

Telephone : +632 632 6379

Fax

Mobile :

Email : tgallegolizon@adb.org

30 Mr. Yasushi Negishi Designation : Country Director

Agency: Thailand Resident Mission Resident Mission,

Asian Development Bank

Address : Bangkok, Thailand Telephone : +66 2 263 5300

Fax :

Mobile :

Email : wwicklein@adb.org

31 Ms. Eri Honda Designation : Principal Urban Development Specialist

Agency : Urban Development and Water Division, SERD

(SEUW), Asian Development Bank

Address : #6 ADB Ave., Mandaluyong City

Telephone : +632 632 5464

Fax

Mobile

Email : ehonda@adb.org

32 Ms. Pinsuda Alexander Designation : Regional Cooperation Specialist

Agency : Regional Cooperation and Coordination Division,

SERD (SERC), Asian Development Bank

Address : #6 ADB Ave., Mandaluyong City

Telephone

Fax

Mobile :

Email : palexander@adb.org

33 Mr. Sameer Kamal Designation : Urban Development Specialist

Agency : Urban Development and Water Division, SERD

(SEUW), Asian Development Bank

Address : #6 ADB Ave., Mandaluyong City

Telephone : +632 632 6243

Fax

Mobile

Email : skamal@adb.org

#### **ASIAN DEVELOPMENT BANK**

34 Ms. Rose Fatima Luistro Designation : Associate Project Analyst

Agency : Urban Development and Water Division,

Southeast Asia Department

Address : #6 ADB Ave., Mandaluyong City

Telephone : +632 632 4951 Fax : +632 636 2018

Mobile

Email : rluistro@adb.org

35 Ms. Aimee Orbe Designation : Senior Operations Assistant

Agency : Urban Development and Water Division,

Southeast Asia Department

Address : #6 ADB Ave., Mandaluyong City

Telephone : +632 632 6379 Fax : +632 636 2018

Mobile

Email : aorbe@adb.org

36 Mr. Phairoj Designation : Senior Operations Assistant

Agency: Thailand Resident Mission, Asian Development

Bank

Address : 23<sup>rd</sup> Floor, The Offices at Central World, Bangkok

Telephone : +66 2 263 5300 Fax : +66 2 263 5301

Mobile

Email : pphongsombutvara@adb.org

37 Ms. Georginia Designation : GMS Program Coordination Specialist

Nepomuceno

Phongsombutvara

Agency : Environment, Natural Resources and Agriculture

Division, Southeast Asia Department

Address : Thailand Resident Mission, Bangkok

Telephone : +66 2 263 5300

Fax

Mobile :

Email : georginia@gms-eoc.org

Ms. Eri Honda Designation : Principal Urban Development Specialist

Agency : Urban Development and Water Division, SERD

(SEUW), Asian Development Bank





FIFTH MEETING

## GMS Urban Development Task Force

25-26 August 2016 • Bangkok, Thailand

# Session I: Recent Developments and Other Linkages with the GMS Program

Ms. Pinsuda Alexander
Regional Cooperation and Operations
Coordination Division, Southeast Asia
Department, ADB







## **Outline of the Presentation**

## Part I: <u>Updates from GMS Meetings and Other GMS</u> <u>Developments</u>

- GMS Meetings
- GMS Projects and Other Initiatives

### Part II: RIF-IP 3rd Progress Report

- Background --- RIF: The Long List; RIF-IP: The Shortlist;
   RIF-IP First and Second Progress Reports
- RIF-IP Table 7: Urban Development Priority List of Projects
- RIF-IP Table 10: Other Multisector/BEZs Priority List of Projects
- Proposed 3<sup>rd</sup> Progress Report: Urban Development
- Proposed 3<sup>rd</sup> Progress Report: Other Multisector/BEZs







## **Outline of the Presentation**

Part III: Midterm Review (MTR) of the GMS Regional Investment Framework Implementation Plan (RIF-IP): Urban Development and Other Multisector/BEZs

- MTR Objectives
- Criteria for Determining High Priority Projects
- Proposed RIF-IP, 2014-2020: Urban Development
- Proposed RIF-IP, 2014-2020: Other Multisector/BEZs







## **PART I**

## **Updates from GMS Meetings and Other GMS Developments**







## **GMS Meetings**

## CBTA JC Retreat and NTFC Senior Officials' Meeting 14-15 July 2016, Bangkok, Thailand

**Outcome:** CBTA implementation getting started. Among others, it was agreed that the GMS Road Transport Permit will be launched by January 2017.

## GMS Senior Officials' Meeting 3 August 2016, Phnom Penh, Cambodia

**Outcome:** Will there be any proposed 21st MC deliverable from the Urban Development Sector? Is the Urban Task Force ready to be upgraded into a Working Group?







## **GMS Meetings**

## Eighth Economic Corridors Forum (ECF-8) 4 August 2016, Phnom Penh, Cambodia

**Outcomes:** Among others, (i)GMS Economic Corridors getting reconfigured; (ii) lessons learned from first SSI to be applied in all the 15 border crossing points; (iii) UNCDF, a new development partner in cross border area infrastructure; (iv) SEZs confirmed to attract private sector investments and a tool for economic corridor development.

### **Upcoming Meetings**

21st Ministerial Conference, 1 Dec 2016, Chiang Rai, Thailand 6th Summit, 1st Qtr 2018

Any proposed 21st MC deliverable from the Urban Development Sector? Is the Urban Task Force ready to be upgraded into a Working Group?







## **GMS Projects and Other Initiatives**

- Ha Noi –Lang Son Expressway
- CBTA implementation (GMS Road Transport Permit)
- GMS Tourism Infrastructure for Inclusive Growth
- Support to Border Areas Development (VN, CLV-DTA)







## PART II

The 3<sup>rd</sup> Progress Report of the GMS Regional Investment Framework Implementation Plan (RIF-IP):

Urban Development and Other Multisector/Border Economic Zones (BEZs)





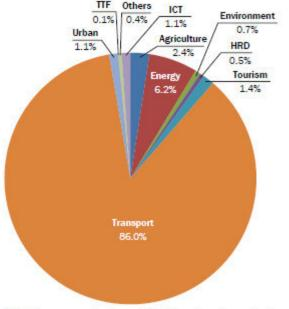


## Background: Regional Investment Framework (RIF) 2013-2022 The Long List



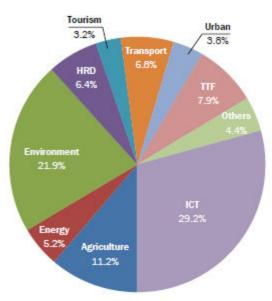
The RIF includes more than 200 projects across 10 sectors with a total investment cost of \$50 billion.

Figure 1: Sectoral Distribution of RIF Investment Projects, Based on Estimated Total Cost



 $\label{eq:heat_problem} \mbox{HRD} = \mbox{human resource development, ICT} = \mbox{information and communications} \\ \mbox{technology, TTF} = \mbox{transport and trade facilitation.}$ 

Figure 2: Sectoral Distribution of RIF TA Projects, Based on Estimated Total Cost



ICT = information and communications technology, TTF = transport and trade facilitation.

Soume: ADR astimates

FIFTH MEETING



http://www.adb.org/countries/gms/strategy





# Background: Regional Investment Framework (RIF) 2013-2022 The Long List



Urban TF is proposed to cover also Other Multisector/BEZs projects given similarity in nature of projects and UDSF identifies development of border zones as an element of Strategic Pillar 2-Planning and Development of Border Areas.

#### **RIF Sectors/Categories:**

- Transport
- Energy
- Agriculture
- Environment
- Human Resource Development
- Urban Development
- Tourism
- Transport and Trade Facilitation
- Information and Communication Technology
- Other Multisector/Border Economic Zones

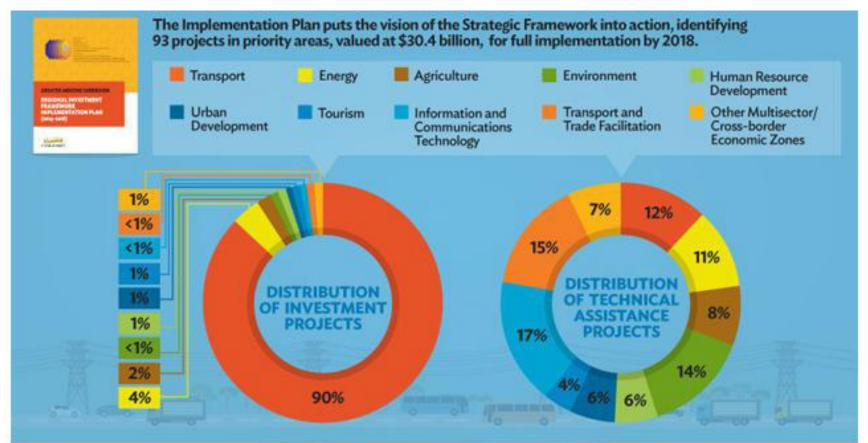
FIFTH MEETING







### Background: Regional Investment Framework Implementation Plan (RIF-IP) 2014-2018, The Short List





http://www.adb.org/countries/gms/strategy





## Background: RIF-IP First Progress Report Summary (30 June 2015)

Investment Projects by Sector



\* Review also other sector projects.

	Number of projects					
Sector	In RIF-IP	Dropped	FS Commenced	Financing available (1)	Implementation commenced	
Transport	42	1	28	20	8	
Energy	4	2	2	2	0	
Agriculture	2	0	1	1	0	
Environment	2	0	1	1	1	
Human Resource Development	2	0	0	0	0	
Urban Development	2	0	2	2	0	
Tourism	3	0	1	1	1	
Transport and Trade Facilitation	1	0	0	1	0	
Information and Communication Technology	1	1	0	0	0	
Other/Cross Border Economic Zones	2	0	0	0	0	
Total	61	4	35	28	10	

Note (1): Financing either approved or included for future financing in a country program or equivalent.




http://www.adb.org/countries/gms/strategy





### Background: RIF-IP Second Progress Report Summary (31 December 2015)

### Technical Assistance Projects by Sector



Sector	In RIF-IP	Dropped	Added	Financing available (1)	Implementation commenced
Transport	10	0		6	3
Energy	4	1		2	1
Agriculture	2	0	2	2	1
Environment	2	0		1	1
HRD*	2	0		1	1
Urban Development	2	0	2	4	2
Tourism	3	1		3	2
TTF*	4	1		3	2
ICT*	1	0		0	0
Other/BEZs*	2	0		1	0
Total	32	3	4	23	13

HRD: Human Resource Development. TTF: Transport and Trade Facilitation. ICT: Information and Communication Technology. BEZ: Border Economic Zone

Note (1): Financing either approved or included for future financing in a country program or equivalent









## RIF-IP Table 7: Urban Development Priority Projects

#### Table 7: Urban Development Priority Projects

	Name of Project	Country Coverage	Cost Estimate (US\$ million)
Inve	estment Projects		
1	Corridor Towns Development Project II	Cambodia, Lao PDR, Viet Nam	250.0-300.0
2	Corridor Towns Development Project III	Myanmar	80.0
TAF	Projects		
(1	PPTA for Corridor Towns Development Project II	Cambodia, Lao PDR, Viet Nam	2.0
2	PPTA for Corridor Towns Development Project III	Myanmar	1.5

Lao PDR - Lao People's Democratic Republic, PPTA - project preparatory technical assistance. Source: GMS Secretariat's compilation.







## RIF-IP Table 10: Other Multisector/BEZs Priority Projects

Table 11: Other Multisector/Cross-Border Economic Zone Priority Projects

	Name of Project	Country Coverage	Cost Estimate (US\$ million)
Inve	estment Projects		*
1	Joint PRC—Viet Nam Cross-Border Economic Zones	PRC and Viet Nam	150.0
2	Construction of a Phnom Penh New Port Special Economic Zone	Cambodia	60.0
TAI	Projects		i
11	Capacity Building for Cross-Border Economic Zones	PRC, Lao PDR, Myanmar	2.0
2	PPTA for Joint Feasibility Study on Cross-Border Economic Zones in the PRC and Viet Nam	PRC and Viet Nam	2.0

Lao PDR = Lao People's Democratic Republic, PPTA = project preparatory technical assistance, PRC = People's Republic of China. Source: GMS Secretariat's compilation.







Code	Project	Cost, US \$ M & Available Financing	Status – Third Progress Report As of 30 June 2016
Investme	nt Projects		
REG- URB-01	CAM, LAO, VIE: Corridor Towns Development Project II	CAM- 38.1 LAO- 52.0 VIE- 121.67	ADB project financing for Cambodia and Lao PDR was approved on 13 Nov 2015 and on 1 Dec 2015 for Viet Nam. Implementation has commenced. Recruitment of implementation consultants is ongoing.
REG- URB-02	MYA: Corridor Towns Development Project III	80.0 ADB (NEDA, TICA Thailand)	The proposed ADB loan is programmed for 2017 approval. ADB is in discussions with NEDA and TICA of Thailand for cofinancing of the project. Loan fact-finding is scheduled in June 2016.







Cod	Project	Cost, US \$ M & Available Financing	Status - Third Progress Report As of 30 June 2016
Proposed	l Investment Projects n	ot yet included	in the approved RIF-IP
REG-URB -TA-04	CAM, LAO, VIE, (MYA) : Corridor Towns Development Project IV		Proposed to be added: The TA to prepare the investment project is proposed for ADB funding in 2016.







Code	Project	Cost, US \$ M & Available Financing	Status - Third Progress Report As of 30 June 2016
Technica	l Assistance Projects		
REG-URB -TA-01	CAM, LAO, VIE: Corridor Towns Development Project II	2.385 ADB	The TA commenced in January 2014 and is scheduled for completion on 31 December 2016.
REG- URB-TA- 02	MYA: Corridor Towns  Development Project III	1.35 ADB	The TA commenced in February 2015 and will be completed in December 2016.







Cod	Project	Cost, US \$ M & Available Financing	Status - Third Progress Report As of 30 June 2016
Proposed	d TA Projects not yet inc	cluded in the ap	oproved RIF-IP
REG-URB -TA-03	All GMS Countries: Greater Mekong Subregion: Capacity Development for Economic Zones in Border Areas	0.9 ADB Regional Cooperation & Poverty Reduction	Proposed to be added: The Capacity Development Technical Assistance effective as of 12 Nov 2015; all 6 DMCs gave no objection; major change in scope is underway.
REG-URB -TA-04	CAM, LAO, VIE, (MYA) : Corridor Towns Development Project IV	2.0 ADB	Proposed to be added: The TA is proposed for ADB funding in 2016.







## **Proposed 3<sup>rd</sup> Progress Report and MTR: Other Multisector/BEZs RIF-IP 2014-2020**

	Code	Project	Cost, US \$ M & Available Financing	Status – Third Progress Report As of 30 June 2016
I	nvestme	nt Projects		
	REG-OTH-	PRC, VIE: Joint PRC- Viet Nam Cross- Border Economic Zones	300.0 ADB	The project has been included in the ADB 2016-2018 lending program upon request by PRC for \$300 million funding. Project preparation in Guangxi Province is ongoing.  In Jan 2016, the PRC Ministry of Finance has approved US\$ 40,000 grant to Guangxi Zhuang Autonomous Region to support Dongxing's development capacity building project which is ADB's folllow up project to facilitate the Sino-Vietnamese CBEZ program at Dongxing-Mong Cai. The project proposal is under preparation by Guangxi Province.







## **Proposed 3<sup>rd</sup> Progress Report and MTR: Other Multisector/BEZs RIF-IP 2014-2020**

Code	Project	Cost, US \$ M & Available Financing	Status – Third Progress Report As of 30 June 2016
Investment	t Projects		
REG-OTH- 02	CAM: Construction of a Phnom Penh New Port Special Economic Zone	60.0	No status information available since the last two progress reports.  Propose for Deletion ?
Proposed I	nvestment Projects not ye	et included in	the approved RIF-IP
REG-OTH- 03	PRC: Yunnan Lincang Cross-border Economic Zone Infrastructure Development Project		While this is not in RIF-IP nor RIF, a project loan is in ADB firm pipeline for 2018 but Stand by 2017 as the Lincang Govt. is ready to process the project. ADB Reconnaissance mission is scheduled for 1st week of August 2016 and the Project Preparatory TA is scheduled for ADB approval Sep 2016.







## The Proposed Progress Report and MTR: Other Multisector/BEZs RIF-IP 2014-2020

			DEZS RIF-IP 2014-2020
Code	Project	Cost, US \$ M & Available Financing	Status – Third Progress Report As of 30 June 2016
Technical	<b>Assistance F</b>	Projects	
REG-OTH-TA-01	PRC, LAO, MYA: Capacity Building for Cross-Border Economic Zones	2.0	The 1 <sup>st</sup> joint working group meeting for coordinating Muse-Ruili Cross Border Economic Zone was held in Ruili, Yunnan Province on 14 December 2015. Myanmar Ministry of Commerce propose to include study visits of Senior officials to CBEZ in other GMS Countries. There is a similar capacity building TA on Economic Zones in Border Areas under the Urban Development RIF that was approved and effective in November 2015.  Consider dropping and include under TA

8989.







## The Proposed Progress Report and MTR: Other Multisector/BEZs RIF-IP 2014-2020

Code	Project	Cost, US \$ M & Available Financing	Status – Third Progress Report As of 30 June 2016
Technica	l Assistance Projects		
REG-OTH- TA-02	PRC, VIE- PPTA for Joint Feasibility Study of the PRC and Viet Nam CBEZs	2.0	Preparatory work is ongoing (as reported by PRC on 20 Jan 2016). ADB is preparing a regional TA project to help improve coordination between the two countries and finalize the joint master plans. Viet Nam also requested ADB's financial support for the CBEZs in Viet Nam.







## **Proposed 3<sup>rd</sup> Progress Report and MTR: Other Multisector/BEZs RIF-IP 2014-2020**

Code	Project	Cost, US \$ M & Available Financing	Status – Third Progress Report As of 30 June 2016					
Proposed	Proposed Technical Assistance Projects not yet included in RIF-IP or RIF							
REG-OTH- TA-03	PRC, MYA: Project Preparatory Technical Assistance for Yunnnan Lincang Cross-border Economic Zone Infrastructure Development Project	500.0 ADB and PRC Govt.	Proposed to be added: TA is not currently in RIF nor RIF-IP but is scheduled for ADB financing approval in Q3 2016.					







### PART III

The Mid-term Review of the GMS
Regional Investment Framework
Implementation Plan (RIF-IP):
Urban Development and
Other Multisector/Border Economic
Zones (BEZs)







## RIF-IP 3rd Progress Report and Mid-term Review (MTR)

- Refresh the RIF-IP and review its relevance with emerging needs and developments of the GMS countries
- MTR will result to a new expanded RIF-IP that rolls on to cover 2014-2020
- MTR will also feed into the review of the RIF itself and of the overall GMS Strategic Framework, which will be initiated at the 21st GMS Ministerial Conference in 30 November-1 December 2016
- Identify non-performing projects in the RIF-IP; consider taking out of RIF-IP but retain in the RIF pool
- Consider adding projects to RIF-IP (from RIF) or any new projects outside RIF, subject to endorsement of the Urban TF







## Criteria for Determining High Priority Projects

- Subregional development benefits and impacts. The project has a strong subregional rationale. The expected benefits and impacts include improved connectivity and competitiveness; and strengthened approaches to health, education, and environmental issues.
- **Economic and social viability**. The project is likely to be economically viable and, where relevant, financially viable and/or likely to produce social benefits.
- Implementation schedule. Implementation of the project will commence by 31 December 2020.
- Availability of financing. The project has identified financing sources, including potential funding from ADB, development partners, and the private sector.
- Status of preparation. Technical, social, and environmental impact assessments for the project have been initiated or completed.
- National priorities. The project is aligned with a national development plan or economic development strategy, and/or is included as a priority project in the national investment program.







### Thank You

www.adb.org/gms







#### Cambodia Urbanization and needs

### Cambodian participants:

- 1- H.E. Dr. Meng Bunnarith,
  Deputy Director General, Land Management and Urban
  Planning
- 2- Mr. Tou Sothou
  Director, Dept. of Economic Development and Interational
  Cooperation
- 3- Ms. Song RanyOfficial, Cambodia's GMS National Secretariat

Presented to 5<sup>th</sup> GMS's Urban Development Task Force Bangkok, Thailand, 25-26 August 2016

#### **Contents**

**Present development conditions** 

**Development infrastructure** 

Indicators and patterns of change

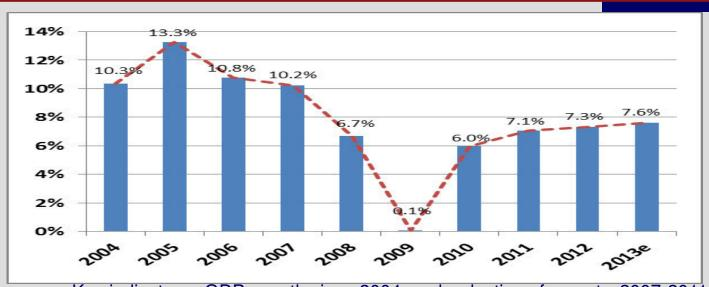
**Economic establishments in Cambodia** 

Policy gap and commitment

### **Present Development Conditions**

- Cambodia still is an early industrializing economy, moving towards lower-middle income country (IDP in 2030)
- The industrial sector is heavily biased towards the labourintensive production of garments and footwear (80 % of exports are here)
- Agricultural products and their export are limited by the lack of value-added products:
- The country is highly dependent on imports for all investment goods (machinery, vehicles)
- The urban growth shows a heavy concentration on Phnom Penh and vicinity

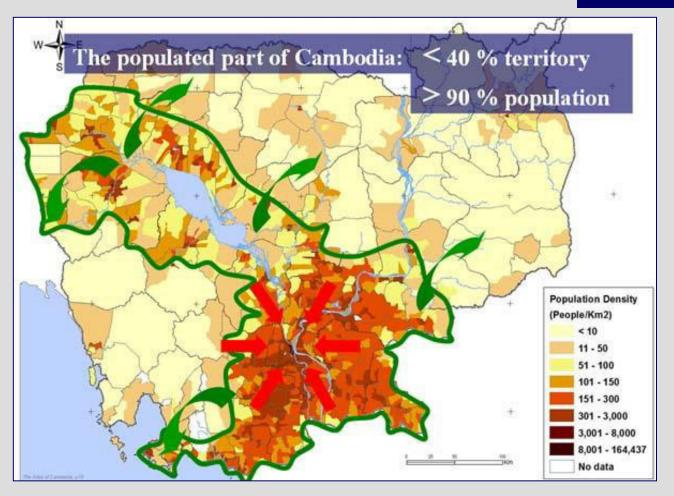
## Present development conditions (cont.) GDP growth and poverty reduction



Key indicators – GDP growth since 2004, and reduction of poverty, 2007-2011



### Present development conditions (cont.)

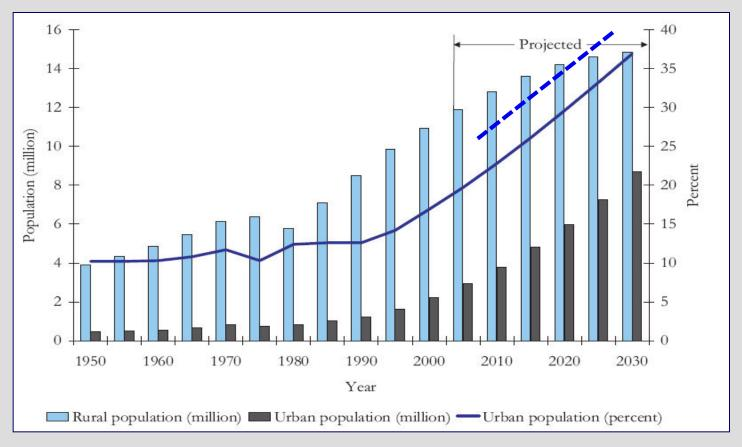


### Development of Infrastructure

#### **Demand and supply side aspects:**

- Decreasing household size: from 5.2 in 1998 to 4.7 in 2008, and this trend continues
- Improving urban housing/infrastructure conditions:
  - 1) permanent construction materials in urban residential buildings, from 69% (1998) to 86% (2008),
  - 2) improved water source, electric power, and indoor toilets doubled across the country, from a low level of 8% in 1998 to 17% in 2008, and in urban areas (from 43% to 72%), especially in Phnom Penh
- The use of electric power: As of 2008, only 22% of all households with electricity; but Phnom Penh (at nearly 90%), indicating the large disparities between the capital and the other urban areas

### Indicators & Patterns of Change



Long-term population and urbanization growth trend and projection, 1950-2030

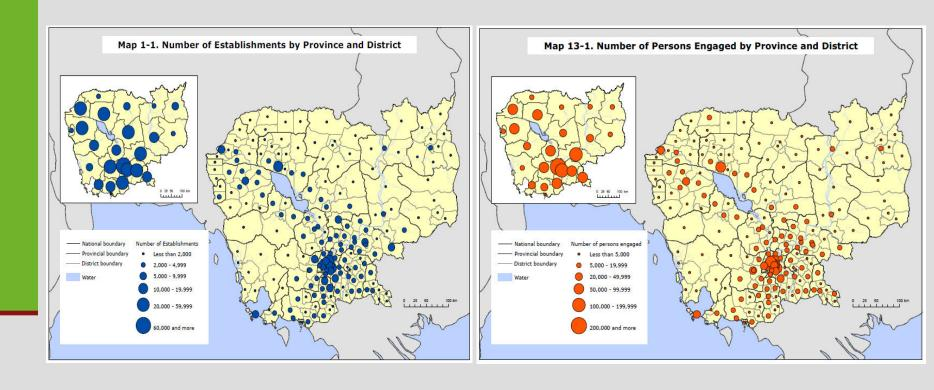
Source: [Khemro, 2006] in Kanaley and Roberts, 2006,pp. 71-100

### Indicators & Patterns of Change (cont.)

### Shifts in ranking of urban places, 1998 – 2008 (reclassif.)

Rank	Urban area census, 1998		Change	Rank	Reclassification, 2004 of 1998 Census (3 criteria)		Change	Rank	Reclassification, 2011 of 2008 Census (Updated criteria)*	
1	Phnom Penh	570,155	<del></del>	1	Phnom Penh	950,373	$\longrightarrow$	1	Phnom Penh	1,501,725
2	Preah Sihanouk	155,690		2	Kandal	146,047	<u>`</u>	2	Kandal	287,067
3	Battambang	139,964	1	3	Banteay	135,415	ذ	3	Siem Reap	264,034
4	Siem Reap	119,528		4	Battambang	129,864	<b>&gt;</b>	4	Kampong Cham	245,479
5	Banteay Meanchey	98,848	7	5	Siem Reap	102,708		5	Battambang	228,681
6	Kratie	79,123		. 6	Kampong Cham	95,386		6	Banteay Meanchey	228,484
7	Kampong Thom	66,014	X X	7	Preah Sihanouk	66,723		7	Preah Sihanouk	121,789
8	Kandal	58,264	\\ / 2	8	Kampong Speu	48,034		. 8	Svay Rieng	77,659
9	Pursat	57,523	X /2	9	Kampot	45,250	7	9	Kampong Speu	71,861
10	Prey Veng	55,054	XXX/	10	Koh Kong	41,808	\ / <u>-</u>	10	Pursat	63,628
11	Kampong Cham	45,354	$\sim$	11	Kampong	41,703	\XA	11	Kampong Thom	61,348
12	Kampong Chhnang	41,703	/XX >	12	Kratie	36,354		12	Kampot	60,851
13	Kampong Speu	41,478		13	Prey Veng	35,304		13	Otdar Meanchey	51,414
14	Takeo	39,186	// \}	14	Kampong Thom	31,382		14	Koh Kong	50,869
15	Kampot	33,126	$\times$ ;	15	Pursat	27,180		15	Prey Veng	48,913
16	Koh Kong	29,329	/ \	16	Svay Rieng	16,991	\ ;	16	Kampong Chhnang	43,130
17	Кер	28,660	\ <u>\</u>	17	Stung Treng	15,141	1 2	17	Takeo	41,383
18	Stung Treng	24,493	1	18	Takeo	13,659	*	18	Kratie	37,475
19	Pailin	22,906	1/	19	Otdar Meanchey	12,081	\ <u></u>	19	Pailin	36,354
20	Otdar Meanchey	22,361	7	20	Rattanakiri	11,256		20	Stung Treng	30,959
21	Preah Vihear	21,580	$\angle X$	21	Pailin	8,510	-	21	Rattanakiri	28,982
22	Svay Rieng	21,205	A	22	Preah Vihear	7,827		22	Preah Vihear	21,179
23	Rattanakiri	16,999	3	23	Кер	4,017		23	Кер	19,573
24	Mondulkiri	7,032		24	Mondulkiri	2,730 —		24	Mondulkiri	12,340
		1,795,575				2,025,743				3,635,177

## Economic Establishments and Population Engaged



Source: Economic Census, 2011

### Assessment of Gaps in Policies and Legislation

- Commitment is there but shortage of resources (human capacity in urban planning) to develop the policies. All still depends so much on external support (GIZ, ADB, ...)
- Some donors focus on physical infrastructure development (JICA). A consolidated effort is needed.
- The development of policies and legislation is in slow progress
- Conflicts of interest among individuals and ministries over jurisdiction, causing the development of policies to become stagnant.
- The urban agenda is not fully prioritized in national development policy (example NSDP).

### Thanks for your attention!





FIFTH MEETING

# GMS Urban Development Task Force

25–26 August 2016 • Bangkok, Thailand

**Country Report of PRC on GMS Urban Development** 

### **Main Contents**

- Urbanization Progress in China
- Guangxi and Yunnan's Progress on Implementing the GMS Urban Development Strategy
- Guangxi and Yunnan's Urban Development
   Objectives and Spatial Planning (2016-2020)
- City Competitiveness in Guangxi and Yunnan
- Suggestions on Further Cooperation







### **Urbanization Progress in China**

- Progress and achievements: by 2015, Urbanization rate of China in terms of permanent residents reached 56.1% (that of registered residents reached 39.9%), urban population reached 770 million.
- Problems and Challenges: the process of urbanization of the migrants from rural areas is slow. The quantity of cities is still not enough, while some big cities are suffering from the 'big city malaise'. Many cities lack necessary functions and provide only limited public service.
- Development Objective and the Potential:
  - ▶ by 2020, urbanization rate in terms of registered residents will reach 45%, which means about 100 m more people will settle in cities.
  - ➤ PM Li Keqiang: "Urbanization is the route one must take to realize modernization, and in it lies the biggest potential of domestic demand and the driving force for further development of China."
  - ➤ Urbanization will not only boost domestic demand but also bring about more effective investment and promote balanced regional development as more city clusters are taking shape in central and west China.







## Guangxi's Progress on Implementing the GMS Urban Development Strategy

- Progress on Connectivity
  - ➤ Expressways: Construction of Nanning—Pingxiang and Nanning-Dongxing expressways have been completed; Baise—Longbang, and Chongzuo—Shuikou expressways (which connect to Cao Bang Province, Viet Nam) will be completed by 2019.
  - ➤ Railways: Nanning—Pingxiang railway upgrading project has been scheduled in China's Medium and Long-term Railway Development Plan; Nanning—Fangchenggang—Dongxing high speed railway has been partly constructed, and is expected to be completed by 2019.





#### Progress on SEZs/BEZs

- ➤ The National Pingxiang Key Development and Opening-up Experimental Zone had just been set up on 2 Aug. 2016.
- ▶ Progress has been made on development planning. The draft Joint Framework Plan for the Cross-border Economic Cooperation Zones between PRC and Viet Nam was prepared by the Ministry of Commerce of PRC, and had been sent to Vietnamese counterpart for consultation.
- Infrastructure improving in SEZs including ASEAN Nanning Airport Economic Zone, China-Thailand (Chongzuo) Industrial Park, Dongxing Border Economic Cooperation Zone, Pingxiang Border Economic Cooperation Zone, Fangcheng Industrial Park, etc.

#### Support from International Organizations for BEZs

- ➤ BEZs located at Pingxiang--Dong Dang, Dongxing--Mong Cai, Longbang-Baise--Tra Linh had been listed on *GMS RIF* (2013-2022) and *GMS Urban Development Strategy Framework* (2015-2022) as high priority project.
- ➤ TA project from ADB to do research and promote capacity building for Dongxing--Mong Cai BEZ.
- Regional cooperation promotion project of Guangxi listed as possible investment project (2015-2017) by ADB.
- ➤ The Pingxiang Border Trade Logistics Center had been listed in the Intergovernmental Agreement on Dry Ports by UNESCAP, and has started operation since Dec. 2015



25-26 August 2016 • Bangkok, Thailand





# Yunnan's Progress on Implementing the GMS Urban Development Strategy

#### Progress on Connectivity

- Expressways: Kunming—Hekou expressway began operation in Oct. 2013; Kunming—Ruili expressway has been put into use since Dec. 2015; Upgrading of the Xiaomengyang—Mohan section of the Kunming—Bangkok highway to expressway began in May 2015.
- ➤ Railways: Kunming—Hekou railway (with standard gauge) began service in Dec. 2014; Baoshan—Ruili section of the Dali-Ruili railway started construction in Dec. 2015; Yuxi—Mohan railway construction commenced in April 2016.
- ➤ Waterway: preliminary work for the Lancang-Mekong International waterway upgrading project phase II has been carried out as planned.







#### New SEZs having been set up

- ➤ The National Mengla (Mohan) Key Development and Opening-up Experimental Zone (set up in July 2015)
- > The Central Yunnan New District (Sept. 2015)
- > The Kunming Comprehensive Bonded Zone (Feb. 2016)

#### SEZs/BEZs are making progress

- ➤ 4 Border Economic Cooperation Zones i.e. Hekou, Ruili, Wanding and Lincang, and 2 National Key Development and Opening-up Experimental Zones at Ruili and Mengla (Mohan) are developing fast.
- ➤ Joint Framework Plan for the Boten-Mohan Economic Cooperation Zone between Lao PDR and PRC was signed in Aug. 2015; Hekou—Lao Cai and Ruili—Muse economic cooperation zones in discussion and planning.
- ➤ The Honghe Comprehensive Bonded Zone has been up and running since May 2015.

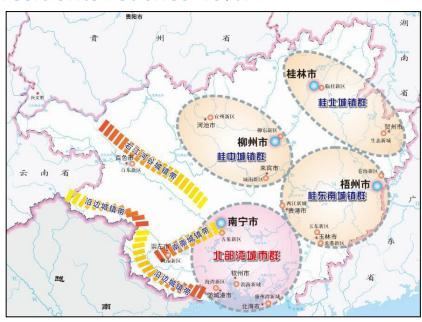






# **Urban Development Objectives and Spatial Planning of Guangxi (2016-2020)**

- Implement the "Two-Core Strategy": the Beibu Bay Economic Area and Xijiang (West River) Economic Belt serve as two key development poles.
- Develop 4 city clusters and 3 city belts.
- Urbanization rate in terms of permanent residents rises to 54% by 2020 from 47.06% in 2015, and urbanization rate in terms of registered residents reaches 40%.



#### **City Clusters of Guangxi**

- ➤ Beibu Bay City Cluster: centered on Nanning, promoting integration of Beihai, Qinzhou, Fangchenggang, Yulin and Chongzou
- Central Guangxi City Cluster: centered on Liuzhou, promoting integration with Laibin and Hechi
- Southeast Guangxi City Clusters: centered on Wuzhou, promoting integration with Yulin and Guigang
- ➤ Northern Guangxi City Clusters: centered on Guilin

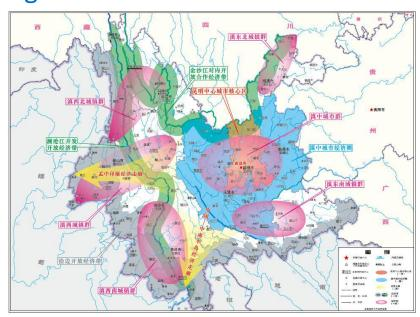






# **Urban Development Objectives and Spatial Planning of Yunnan (2016-2020)**

- Promote the driving force of the Central Yunnan City Cluster, realizing balanced development of the 6 city clusters.
- Urbanization rate in terms of permanent residents rises to 50% by 2020 from 43.33% in 2015, and urbanization rate in terms of registered residents reaches 40%.



#### **City Clusters of Yunnan**

- ➤1 Core: Kunming and the Central Yunnan New District
- ➤ 1 Circle: The economic circle encompassing cities of Kunming, Qujing, Yuxi, Chuxiong, Mengzi.
- ➤6 City Clusters: the Central, West, Southeast, Northeast, Southwest, and Northwest Yunnan city clusters







#### **City Competitiveness in Guangxi and Yunnan**

Guangxi	Yunnan
Urban General Economic Competitiveness and Sustainable Competitiveness of cities in Guangxi have been relatively weak. In general, rankings of cities' economic competitiveness have not been improving in recent years.	<ul><li>China.</li><li>Disparities among cities are still very prominent. Some cities show strong</li></ul>
<ul> <li>Regional disparity remains a major problem and the gap of cities' sustainable competitiveness has been growing.</li> <li>The core cities' driving force is not strong enough to lead regional development.</li> </ul>	<ul> <li>competitiveness and have made remarkable achievements in eco-city development, but perform poorly in other areas.</li> <li>Kunming's leading role and influence are not as strong as expected.</li> </ul>







### **Suggestions on Further Cooperation**

- Further promote regional connectivity and implement GMS CBTA.
- Deepen cooperation on SEZs at border areas, esp. on coordination of development planning and harmonization of policies, aiming to realize complementarity of different function zones across the border.
- Strengthen human resources development, esp. on training and cooperation in urban development planning.
- Start joint research program for promoting GMS city competitiveness, green growth etc.
- Fully utilize opportunity of the 'Belt and Road' initiative (B&R) and mechanisms like GMS Economic Corridor Forum, the GMS Governor's Forum, sister-city relationships etc to strengthen cooperation.
   Thank you!











FIFTH MEETING

# GMS Urban Development Task Force

25-26 August 2016 • Bangkok, Thailand

# Session I: The GMS Regional Investment Framework Implementation Plan (RIF-IP) Mid-term Review Report cum Third Progress Report:

#### Lao PDR

- GMS East-West Economic Corridor Towns Development Project,
- 2) Second GMS Corridor Towns Development Project
- 3) Fourth GMS Corridor Towns Development Project







# GMS East-West Economic Corridor Towns Development Project

- Loan no.2931-LAO(SF), Grant no.0313-LAO(SF), Grant no.0314-LAO(UEIF)
- Total project cost: US\$47.74 million
- Closing date: 30 June 2019
- Loan Effectiveness: 15 January 2013
- Project components:
  - Adoption of Strategic Local Development plans;
  - 2) Urban infrastructure;
  - 3) Institutional capacity development







## Project progress

- Project Performance Monitoring System established.
- Disbursement:
  - ✓ US\$ 218,041(planned: US\$701,720),
  - ✓ Projected for Q2: US\$ 384,000,
- Strategic local economic development plan: 61.3%
  - ✓ Adopted in 2014
  - ✓ Will be updated in 2018,
  - ✓ Training on gender awareness for 30 staffs.







## Project progress

- Urban infrastructure: 17.9%
  - ✓ Consultation on road design concept, ownership and utilisation of solid waste equipment;
  - ✓ Site selection for landfill;
  - ✓ Preparation of TOR for river embankment.
- Institutional capacity development: 44.6%
  - ✓ Development plan 2014-17 approved,
  - ✓ In-house training conducted,







### Second GMS Corridor Towns Development Project

- Loan no.3315/8296-LAO
- Total project cost: US\$52 million (ADB: 37 mill., AIF: 10 mill, Gov: 5mill;
- Project duration: 2015 2022
- Loan Effectiveness: 16 March 2016;
- Project location: Houayxay and Luang Namtha;
- Project components:
  - 1) Strategic Local economic development plans;
  - 2) Urban infrastructure;
  - 3) Institutional capacity development
  - 4) Community awareness







## Project progress

- Project Steering Committee established in 2 provinces;
- Project Coordination Unit and Project Implementation Unit appointed and staffed;
- The bidding for consultant services completed, and
- Consultant mobilisation has been planed for the next few months.







### 4<sup>th</sup> GMS Corridor Towns Development Project

- ADB reconnaissance mission: 27/6-1/7/2016;
- PPTA approval: September 2016,
- Loan Effectiveness: December 2018;
- Estimated project cost: US\$60 million (ADB: 45 mill., AIF: 10 mill, Gov: 5mill;
- Project location: Paksan, Meuangxay, Thakhek;
- Project components:
  - 1) Strategic Local economic development plans;
  - 2) Urban infrastructure;
  - 3) Institutional capacity development







## Challenges and Constraints

- Disbursement in accordance with the budget plan at the initial stage of project implantation;
- Ownership of solid waste equipment and share operation and maintenance of landfill sites between the private sector and local authority;
- Revenue collection to sustain infrastructure operation and urban services.













FIFTH MEETING

# GMS Urban Development Task Force

25-26 August 2016 • Bangkok, Thailand

The Republic of the Union of Myanmar

Table 4 The Contribution of National Projects to Strategic Framework Objectives

Key:  Moderate contribution Strong contribution		S Urban Centers	Border Area	Capacity Development	Green Development	Multi-Country	GMS Corridor
Project or Activity (ADB unless stated)	Locatio	on ⊃	<u> </u>	Ö	b	≥	b
Approved and Ongoing Projects							
Myanmar							
Pro-Poor Community Infrastructure and Basic Services							
Transformation of Urban Management		•					
Mandalay City Urban Services Improvement Project	Mandalay	<u>,</u>					
Yangon Master Plan and Infrastructure Upgrading (JICA)	Yangon						







## ADB Grant 9177- MYA (JFPR) Pro-Poor Community Infrastructure and Basic Services

11-9-2015 to 10-9-2018

Implementation Area: Yangon (Dala and Hlaing-Thar-Yar)

Mandalay (Chan-Mya-Thar-Zi and Pyi-Gyi-Ta-Gon)

Achievements: Community Participation and Community Led Approach

Stakeholders participation (MOC, YCDC, MCDC, Ward Council & CBO)

Improvement of drainage and building of household latrines

Opportunities: Capacity building and training in Procurement Procedure and

Management

Financial Management

Challenges: Under staff and Limited Capacity at

EA and IA

Issues of Project Effectiveness

Constraints: Project Delay, Prolonged Project period

and expectations

Security of Land Tenure









#### **ADB TA- 8456 Transformation of Urban Management (Part I)**

Implementation Area: 6 Cities – Yangon, Mandalay, Monywa, Mawlamyine,

Lashio, Pathein

Achievements: Need assessment and demand driven training approach

Completed Basic Course and Advanced Course for 6 cities

Started Business Plan (water, solid waste)

Opportunities: Building capacity and training in Eight Modules

Assistance to strengthen URDI, Training for Trainers

• Challenges: Staff rotation, weak in awareness

Issues on project effectiveness

Constraints: Project Delay

Prolonged Project period and expectation

Dis-integration of Part I and Part II

(Flood Risk Assessment)











#### **ADB TA- 8472 MYA Mandalay City Urban Services Improvement Project**

Achievements: Access to and improvement of sustainable urban services

Enhanced city competitiveness

Strengthened urban management capacity

Opportunities: Improvement of Urban Services Operating System and

Management

Job creation and capacity enhancement in both

public and private sectors

**Challenges:** Rapid urbanization

Uncontrolled development

Disaster risk

Constraints: Land Acquisition for utility services and Project

Implementation,

Under staff and Lack of experienced persons

Sustainability of Project Operation and

Management









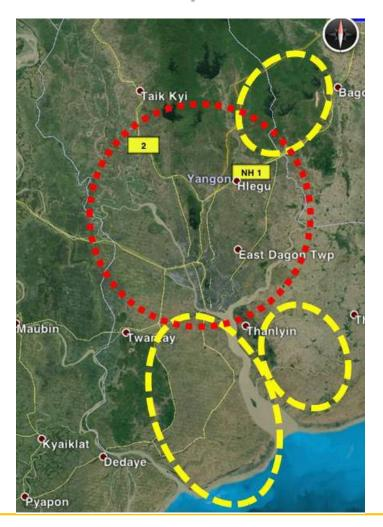
## Strategic Urban Development Plan of Greater Yangon - SUDP and Yangon Urban Transport Plan - YUTRA (JICA)

Title	Outline	No. of Projects	Estimated Costs (million US \$)	
Urban	1. Urban Development and Managemer	nt	11	747.60
Development	2. Social Service	m to make	. 13112	
and	3. Urban Landscape and Management			
Management	4. Public Parks and Greenery			
	5. Capacity Development			
	1. Urban Transport		21	747.00
Urban	2. Road Network			
Infrastructure	3. Railway			
Development	4. Port and Logistics			THE PERSON NAMED IN COLUMN TWO IS NOT THE PERSON NAMED IN COLUMN TWO IS NAMED IN COL
	5. Water Supply			
	6. Sewerage and Drainage		The state of the s	
	7. Solid Waste Management		5	481.00
	8. Telecommunication		1	276.00
∠⊃-∠o August ∠∪to • Dangkok, tha	Total		77	4577.20

## Review of Strategic Urban Development Plan of Greater Yangon - SUDP and Yangon Urban Transport Plan - YUTRA (JICA)

#### YANGON DEVELOPMENT VISION 2040











#### **National Spatial Development Framework Plan**





- Adopted Yangon and Mandalay Bi-Polar Development Concept
- Practice Concentrated Decentralization and Balanced Development
   Strategy

New Emerging Corridor of Ngayoke Kaung SEZ- Thilawa SEZ - Myawaddy Border Town

NGAYOKE KAUNG – PATHEIN – YANGON = 94+196 = 290 km YANGON-THAHTON-PHA AN- MYAWADDY = (239+41.4+129.6=420 km



#### **Lessons Learnt**

- Importance of Multi-Stakeholders' Participation, especially
   Community Participation and Community Led Approach for the success of the project.
- Importance of Financial, Procurement as well as Human
   Resource and Time Management .
- Importance of Land Acquisition and Securing Land Tenure.
- Importance of Coordination in and Consistency of Projects to the Visions and Needs of the Respective Areas.
- Importance of Sustainable Operation and Management after the Project Period.







### THANK YOU FOR YOUR KIND ATTENTION!

### The Republic of the Union of Myanmar Urban Development Task Force











FIFTH MEETING

# GMS Urban Development Task Force

25-26 August 2016 • Bangkok, Thailand

**Eastern Economic Corridor Thailand Regional Development Policy** 

Mrs.Sansanee Srisukri
Department of Public Works and Town & Country Planning, Ministry of Interior

# The GMS Regional Investment Framework Implementation Plan (RIF-IP)

#### **Review the Investment Program**

GMS Urban Development Strategic Framework 2014-2022







## GMS URBAN DEVELOPMENT STRATEGIC FRAMEWORK, 2015-2022 - INVESTMENT PROGRAM: Appendix A

	PARTICIPATING MEMBERS	SCOPE & LOCATION	COST \$ million	RIF IMPLEMENTATIO N PERIOD
Table A.1 Ongoing & Planned Projects INVESTMENT TECHNICAL ASSISTANCE - Cross Border Economic zone development	- 6 GMS Countries	Piloting economic zone development in border areas particularly those involving urban infrastructure	- 1.5	- 2014-2018
Table A.3 List of Possible Future Investment INVESTMENT (2 projects)  TECHNICAL ASSISTANCE (5 projects)	6 GMS Countries	<ul> <li>Environmental improvements from the development plans</li> <li>Urban &amp; development Planning Capacities</li> <li>Cross-border Management</li> </ul>	100+50 4.5	2019-2022 2014-2018









# CONSTRAINTS IN IMPLEMENTATION Technical Assistance Project

#### Characteristics:

- Capacity-Building
- 2 or more countries involvements

#### **Situation:**

❖ No TA Project implemented

#### **\*** Keys to Implementation:

- ❖ Need arrangement to get the project start (co-ordinator, course/training/curriculum design & method, schedule, etc.)
- \* Require experts on planning, technical knowledge on sectoral issues, individual countries setting e.g. legal system, social condition, land policy etc.







# URBAN DEVELOPMENT FROM CURRENT ECONOMIC POLICY







## URBAN DEVELOPMENT FROM CURRENT ECONOMIC POLICY

#### **OUTER RING:**

- Border SEZs
  - 10 Cross-border points/towns

#### **INNER ZONE:**

- Cluster SEZ : Super Cluster & Others
  - Super cluster (Automative & Autopart/Smart electronics/Environmental friendly petrochemical & chemical/Digital/Food innopolis/Medical hub)
  - Other cluster (Agro processing/Textile & apparel)
- Eastern Economic Corridor (EEC):
  - 3 eastern seaboard provinces







#### **OUTER RING INNER ZONE BORDER SEZ CLUSTER SEZ EEC** YY **SUPER CLUSTER** 50 100 NAKHON - Automotive & PRACHIN BUR autopart กรุงเทพ มหานคร Krong Poi Pet ក្រុងល្វេយប៉ែត - Smart electronics CHACHEONGSAO YUNNAN PROVINCE - Environmental PEOPLE'S REPUBLIC CHONBURI friendly petrochemical & chemical - Digital MYANMAR CHANTHABURL - Food Innopolis NAYPYIDAW **RAYONG** Phnun - Medical Hub Wildlife TRAT តំបន់អ្នកព ភ្នំសកុះ **OTHER CLUSTERS** - Agro processing - Textile & apparel ANDAMAN SEA -10°00'N PHASE 1: 6 PROVINES 1. TAK 2. SONGKLA 3. MUKDAHARN 4. SAKAEW 5. TRAD 6. NONGKHAI

PHASE 2: 4 PROVINES 1. NARATIWAS 2. CHIANGRAI 3. NAKHONPANOM 4. KANCHANABURI

# VISION the future of AEC Industrial Base

- Strategic Location, infrastructure Linkage, Excellent Atmosphere
- Thailand's flagship Special Economic Zone (SEZ) to accelerate future growth of the region
- Strength of the leading industries: Automobile & parts,
   Petro chemicals, Electrical & Appliances
- Springboard location to ASEAN, China, and India:
   via multi-modal linkages and Free Trade Areas (FTAs)

**Source: Ministry of Industry** 







#### **EEC** STRENGTHENING

- Strong Connectivity & New Infrastructures
- Work-Life Harmony Setting
- Strong Foundation Manufacturing & Production Base
- Uplifting existing Base
- Moving towards future Industries
- Tax & Non-tax incentives
- Government Long-term commitment

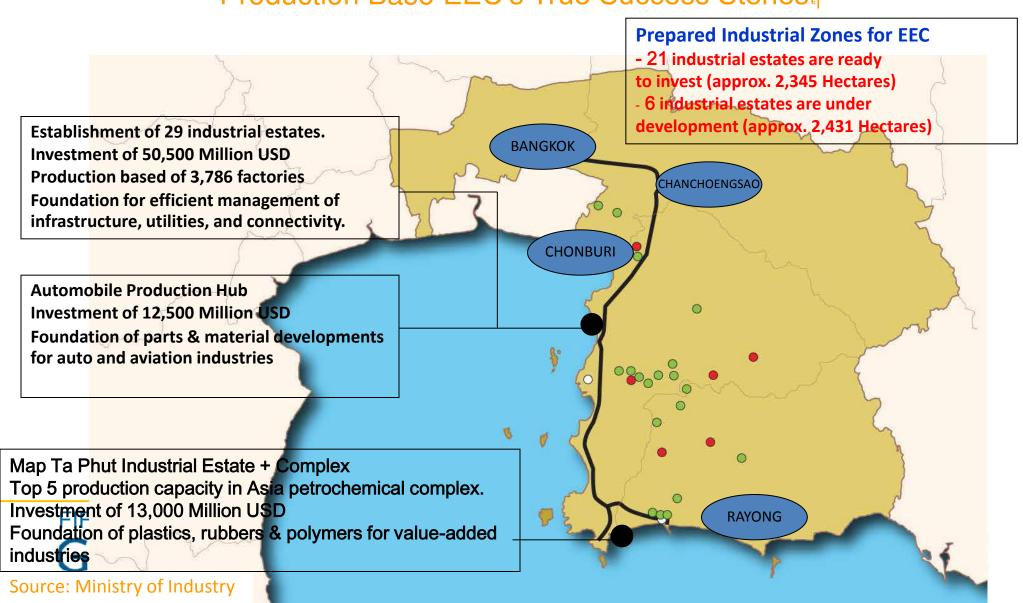








## The Strong Foundations: World-class Manufacturing & Production Base EEC's True Success Stories



#### **FUTURE PROSPERITY**

5 uplifted existing sectors	5 future sectors
<ul> <li>Next-Generation Automotive</li> <li>Smart Electronics</li> <li>Affluent, Medical &amp; Wellness</li> <li>Petrochemical &amp; Eco- Friendly Products</li> <li>Agriculture &amp; Biotechnology</li> <li>Food for the future</li> </ul>	<ul> <li>❖ Robotics</li> <li>❖ Medical Hub</li> <li>❖ Aviation</li> <li>❖ Biofuels &amp; Biochemical</li> <li>❖ Digital</li> </ul>
	Source: Ministry of Industry







#### **INCENTIVES**

#### Tax

- Exemption/reduction of import duties on machinery
- Reduction of import duties for raw or essential materials
- **\*** Exemption of corporate income tax and juristic person income tax.
- ❖ 50 % reduction of the corporate income tax Double deduction from the costs of transportation, electricity and water supply
- ❖ Additional 25 percent deduction of the cost of installation or construction of facilities

Exemption of import duty on raw or

#### Non-Tax

- **❖** Permit for foreign nationals to enter the Kingdom for the purpose of studying investment opportunities.
- Permit to bring into the Kingdom skilled workers and experts to work in investment promoted activities
- **❖** Permit to own land

Permit to take out or remit money abroad

#### **INCENTIVES UNDER THE INVESTMENT PROMOTION ACT:**

In order to obtain investment promotion, the BOI applicant must follow the conditions prescribed by the Board of Investment as specified in the BOI promotion certificate in which the following incentives will be granted

#### **KEY SUCCESSS FACTORS**

- Provision of industrial area
- Laws & regulations
  - SEZs enactment
  - One-stop Service
- Incentive packages
- **❖** Infrastructure
  - Urban development & environment
  - Connectivity
- Human resource development
- Technology
- Logistics

Source: Industrial Estate Authority of Thailand



















FIFTH MEETING

# GMS Urban Development Task Force

Vietnamese Delegation 25–26 August 2016 • Bangkok, Thailand

# Session I: Recent Developments and Other Linkages with the GMS Progam

## SECOND GREATER MEKONG SUBREGION CORRIDOR TOWNS DEVELOPMENT PROJECT

Mr. Duong Hung Cuong
Director of GMS Program
Foreign Economic Relations Department
Ministry of Planning and Investment

# Review the progress of the Project of National Project to Strategic Framework

PROJECT (Participating Countries)	TIMELINE	EST. AMOUNT (in million USD)
Investment Projects		
Corridor Towns Development II (CAM. LAO, VIE)	2015-2022	Total: 250-300 54.0 (CAM) 49.0 (LAO) 105.0 (VIE)
Corridor Towns Development Project III (MYA)	2016-2022	Total: 80
Corridor Towns Development Project IV (CAM. LAO, VIE)	2018-2025	Total: 250-300

#### **Corridor towns Development II (VIENAM PART)**

- Project has been endorsed by Prime Minister at Decision No 1593/QD-TTg dated on 14<sup>th</sup> Nov 2015
- *Project duration: 2015 2022*
- Total Project Cost: \$121.67 million
- ✓ ADF Grant: \$100 million USD, accounting for 82,2%.
- ✓ Counterpart fund: \$21.67 million, accounting for 17,8%.







- Total Project Cost has been allocated for components in Bac Giang, Quang Ninh and Lao Cai.
- Detail Costs:

People's	Cost (\$ million)			
Provincial Committee	ADB	Government Counterpart	Total	
Bac Giang	32,93	7,61	40,54	
Quang Ninh	33,01	7,03	40,04	
Lao Cai	34,06	7,03	41,09	
Total	100,00	21,67	121,67	







## Objectives

- Improve and expand the transport network and infrastructure to propel the urban development; foster trade and services, tap tourism potential to create jobs and improve the income of local residents.
- Improve environmental conditions and urban landscapes so as to raise health and living standards of local residents.





#### **Achievements**

- First and Second GMS Corridor Towns Development Project have been implemented as planned. Second GMS Corridor Towns Development Project has been in the start-up process.
- The projects help corridor towns to aware of regional connection role.







## Challenges

- Some provinces' capacity is limited.
- The coordination from central agencies to local agencies in regional cooperation has no regular briefings.
- Because of having no overall coordination agency, it is difficult to monitor and evaluate RIP projects.
- The introduction of investment projects in the RIF framework as a basis to attract resources from other donors or PPP form has some difficulties.







### Opportunities

- Thanks to the corridor development plan, provinces such as Quang Ninh, Bac Giang have attractted interests from other donors.
- Project coordination and implementation capacity have been improved significantly.







#### **Constraints**

- The selection of provinces participating in urban projects needs consistent criteria. In addition to the borderline criteria, the provinces should have the overall development plan consistent with objectives. Otherwise it is difficult to achieve the effective disbursement.
- The preparation for Vietnam's ADF graduation will impede the participation of RIP projects in the future.







#### Lessons

- Continually improve and update the RIF framework as a key collaboration to match the actual implementation
- There are essential coordination mechanism for GMS urban development, enhancing assessment, monitoring the projects of RIF, functional coordination, implementation, along with cooperation on GMS infrastructure to have a positive change for infrastructure in the economic corridor.
- Improving Criteria for selecting the participating provinces (Criteria for selecting high Priority Investment project), giving priority to provinces with implementation experience.
- Utilization of fund effectively in the context of ADB fund shrinking ODA for Vietnam in the future.







# Thank you!











FIFTH MEETING

# GMS Urban Development Task Force

25-26 August 2016 • Bangkok, Thailand

# Session 5b: Presentation of Bangkok Metropolitan Administration on Urban Green Growth in Bangkok







# Urban Green Growth and Climate Resilience in Bangkok

#### Jarupong Pengglieng

Chief of Vehicular Emission Control Sub-division

**Department of Environment, BMA** 







#### Climate Resilience Framework

Global

Paris Agreement

Sendai Framework

SDGs

**National** 

Thailand Climate Change Master Plan 2012-2050 National Disaster Prevention and Mitigation Plan 2015 the 11<sup>th</sup> National Economic and Social Development Plan 2012-2016

Bangkok

Bangkok Master Plan on Climate Change 2013-2023 The Bangkok Disaster
Prevention and Mitigation
Plan 2015

20-year Development Plan for Bangkok Metropolis 2012-2032

Urban Adaptation

Resilience City



Sustainable City







# The 20-year Bangkok Development Plan Bangkok Master Plan on Climate Change 2013-2023

The Bangkok Resilience Plan

Low Carbon Development Green Growth

Climate Resilience Development

**Sustainable Development Goals** 







#### **Project Period**

12 months (July 2014 - July 2015)

#### **Objective**

To assess the impact of urban green growth and sustainability policies on economic performance and environmental quality

#### **Scope of Study**

Green Manufacturing and R & D

Sustainable urban form and Mobility

Strategies for Climate Adaptation

Infrastructure for Logistics

Natural Resource Consumption

The Role of Civil society in Green Growth







#### Focus of study

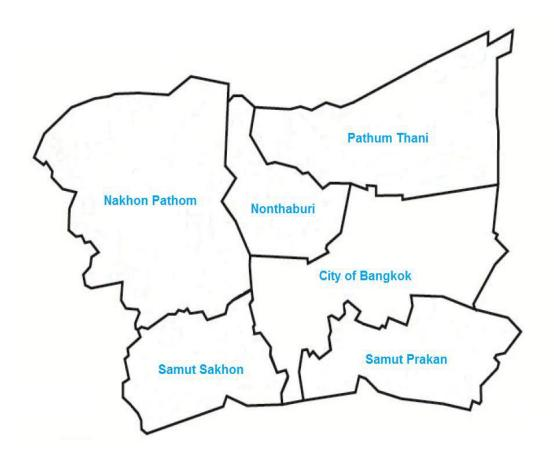
- 1. Analysis of key environmental and socio-economic trends of the metropolitan area
- 2. Identification of the existing natural and infrastructure resources and market environment
- 3. Assessment of the greening challenges and opportunities to be exploited in various green sectors
- 4. Review of policy frameworks and instruments
- 5. Identification of opportunities and barriers for policy implementation







Area of Study: Bangkok Metropolitan Region (BMR)









**Output** 

## The Report of Green Growth in Bangkok









#### Green Growth in BMR: Potential and challenges

- Strong long-term growth potential, but also challenges
  - Catch-up held back by skill shortages
  - Income disparities undermine social cohesion
- Obstacles to greener growth need to be overcome
  - Increasing motorization/urban sprawl
  - Rising energy consumption/reliance on fossil fuels
  - High flood risk
  - Relatively high levels of untreated wastewater
  - Landfilled solid waste





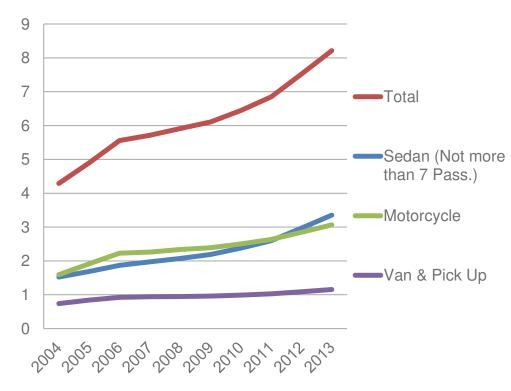


# Improving public transport through metropolitan land-use policies

#### Key recommendations:

- Encourage development along mass transit lines
- Introduce area
   development plans for
   mass transit stations
- Promote greater reliance on canal transport and bicycles

## Number of vehicles in Bangkok (in millions)



Source: Thailand's Department of Land Transport





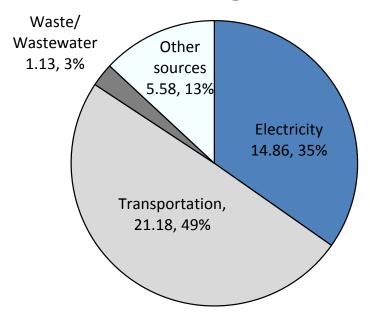


## Fostering renewable energy use and energy efficiency in buildings

#### Key recommendations:

- Continue to phase out fossil fuel subsidies
- Encourage use of rooftop solar panels and waste-toenergy
- Encourage greater use of green labelling

## GHG emissions (by sector) in Bangkok



Source: BMA (2008), The BMA Action Plan on Global Warming Mitigation 2007 – 2012.





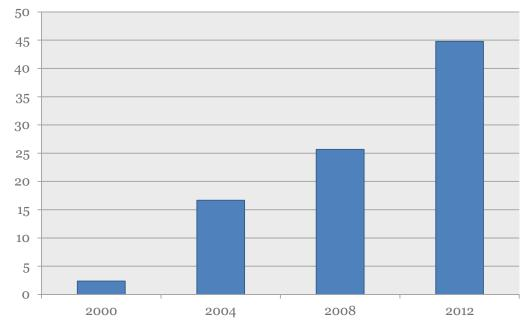


## Improving efficiency of water distribution and wastewater treatment

#### Key recommendations:

- Improve obsolete water pipes and metres
- Increase connectivity to wastewater system
- Introduce wastewater tariffs

## Share of wastewater treated in the City of Bangkok (%)



Source: ADB and NUS (National University of Singapore) (2012), "Good Practices in Urban Water Management: Decoding Good Practices for a Successful Future", Mandaluyong City, Philippines; BMA (2012), State of the Environment 2012





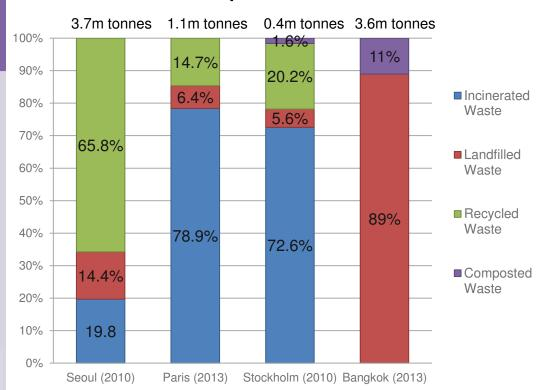


### Improving solid waste management

#### Key recommendations:

- Accelerate domestic solid waste separation
- Improve and make greater use of recycling
- Promote waste-to-energy plants

#### Treatment of municipal solid waste collected



Source: Yoo and Yo (2014), "Evaluation and development of solid waste management plan: a case of Seoul for past and future 10 years", Springer Japan; City of Paris (2013), Rapport Annuel sur le Prix et la Qualité du Service Public de Gestion des Déchets à Paris", Paris, France; OECD (2013b), Green Growth in Stockholm, Sweden, OECD Green Growth Studies, OECD Publishing, Paris; Bangkok Metropolitan Administration (2014), Policy and Planning Division, Department of Environment,, Data directly collected from BMA







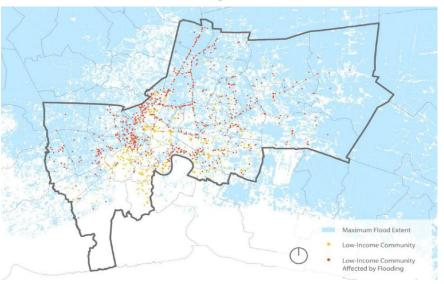
#### ommendations:

### BMR's resilience to floods

#### Key recommendations:

- Improve obsolete water pipes and metres
- Encourage more adaptive management of infrastructure (e.g. natural habitats, semipermeable surfaces)
- Assess and map flood risk
- Introduce business continuity plans
- Enhance awareness and response capacities in districts through schools, religious centres, and the media

# Impact of the 2011 floods on low income communities in the City of Bangkok



Source: UN ESCAP (2012), "The Thailand floods of 2011: While businesses lost millions, the urban poor lost out most the floods", Sustainable Urban Development Section's internal working papers







### Strategies Boosting Green Growth in the BMR

Vertical and horizontal cooperation among various government in the BMR

Role and contributions of international co-operation agencies

Capacity-building activities

The involvement of all stakeholders

Financing options







### Bangkok Climate Resilience

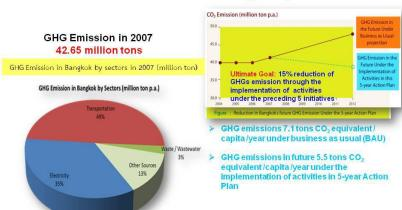






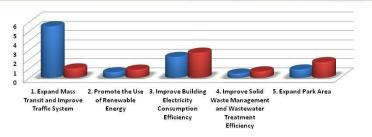
### **Concrete Action on Climate Resilience**

#### **BMA Action Plan on Global Warming mitigation 2007-2012**



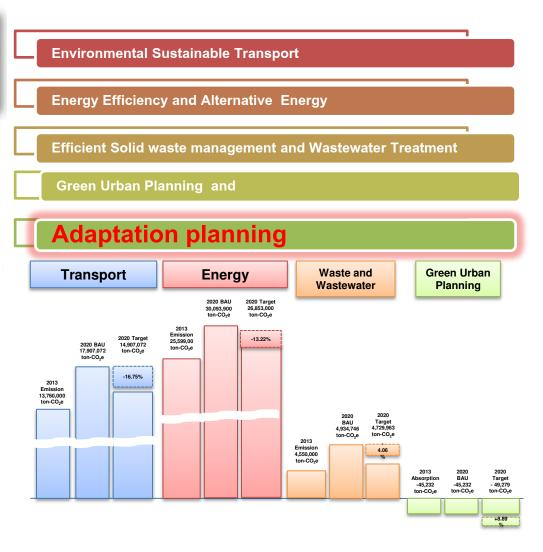
#### Results of Measures under BMA Action Plan on Global Warming Mitigation (2007 – 2012)

BMA Action Plan on Global Warming Mitigation (2007 – 2012)	Target Reduce CO <sub>2</sub> in 2012 (million-tones)	Total amount of CO <sub>2</sub> Reduction (million-tones)
Expand Mass Transit and Improve Traffic System	5,53	1.01
2. Promote the Use of Renewable Energy	0.61	0.88
3. Improve Building Electricity Consumption Efficiency	2.25	2.70
Improve Solid Waste Management and Wastewater     Treatment Efficiency	0.46	0.70
5. Expand Park Area	0.90	1.69
Total	9.75	6.98 (14%)



■ Target Reduce CO2 in 2012 (million-tones)

Bangkok Master Plan on Climate Change 2013-2023



### **Bangkok Resilience City**



BMA develops the strategies for Resilience.

Desktop research • Stakeholder consultation

Analysis

Actions
Inventory Tool

Assets and
Risks Tool

Perception
Tool

Bangkok Preliminary Resilience Assessment Presentation to the Periliment Presentation to the Periliment Periliment and Periliment Resent Bulling (Perillings 2)





Bangkok was selected as one of the first 32 cities to partner with 100 Resilient Cities (100RC) pioneered by the Rockefeller Foundation.

The initiative is designed to enable 100 cities from around the world to better address the increasing shocks and stresses of the 21st century.

- BMA receives technical support and resources from 100 Resilient Cities
  - to hire a Chief Resilience Officer (CRO) and develop and implement a City Resilience Strategy.



City Selection

Onboarding Phase 1 Phase 2 Implementation

Workshop CRO Strategy Hired Kick-off PRA Strategy Release

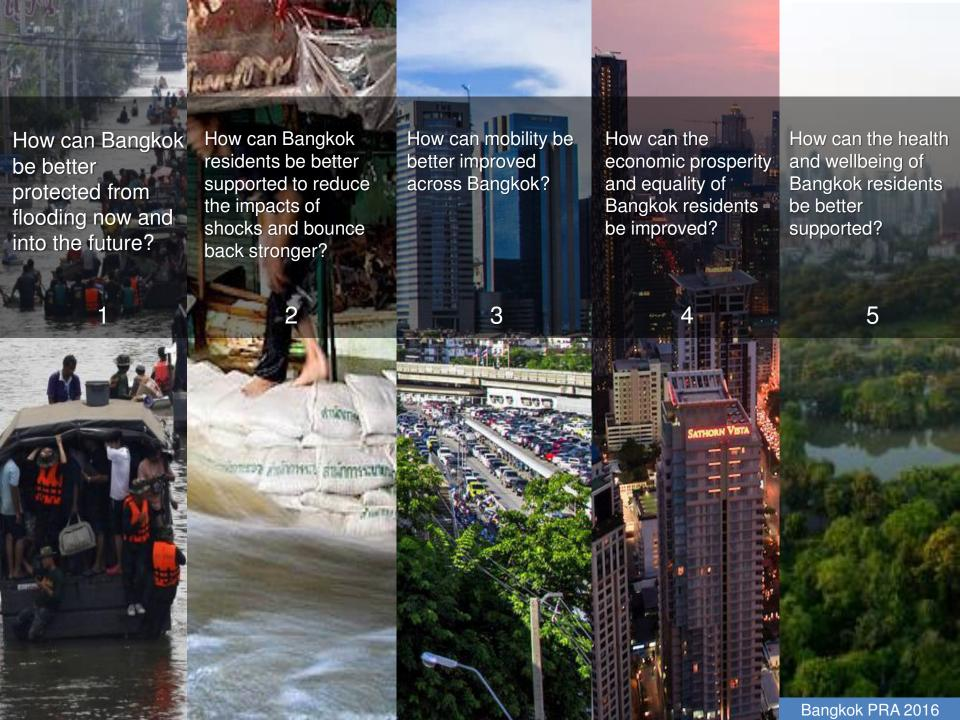


**Today** 









### **5 Discovery Areas**



### **Bangkok Resilience Strategy**







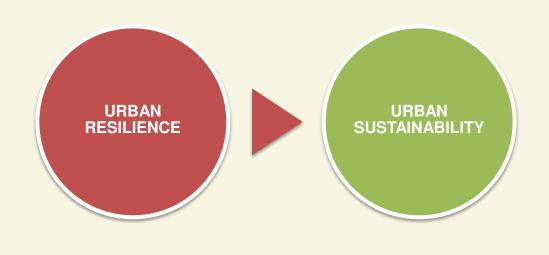
### **Challenges Ahead to A Resilient Bangkok**





















# OECD PROJECT ON URBAN GREEN GROWTH IN DYNAMIC ASIA

Tadashi MATSUMOTO, Ph.D.
Regional Development Policy Division, OECD

Presentation at the 5<sup>th</sup> meeting of GMS Urban Development Task Force, 25-26 August 2016, Bangkok, Thailand

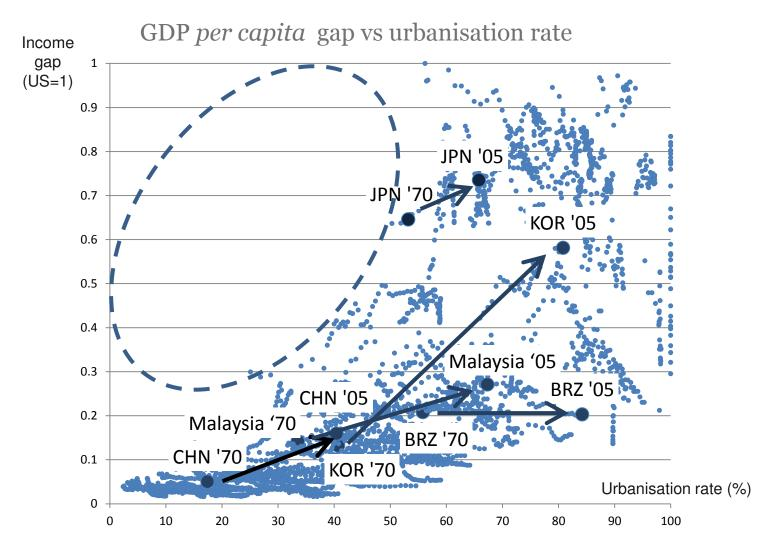




### 1. PROJECT FRAMEWORK



# Income growth comes with urbanisation; however urbanisation doesn't guarantee it





### **Green Growth: Cities Matter!**

## Cities are focal points for growth but also for environmental externalities and vulnerabilities:

- One third of GDP growth during 1995-2007 was produced by just 2% of OECD regions.
- Cities account for 67% of global energy use and 71% of global energy-related CO2 emissions.
- Average global flood losses, estimated at about USD 6 billion per year in 2005, could reach USD 1 trillion by 2050 in 136 of the world's largest coastal cities.





# **Urban green growth in dynamic Asia: Key issues**

Building on the lessons learned from the previous OECD city studies (Paris, Chicago, Stockholm and Kitakyushu) ...

- (How) is urban green growth different for cities in developing and emerging markets?
- What policy frameworks and instruments are needed, and implementable in dynamic Asia?
- How can we facilitate knowledge sharing among OECD and fast-growing Asian cities so they all can benefit from the mutual learning process?



## Project objectives and key outputs

- Explores how to promote green growth in fast-growing cities in Asia by examining policies and governance practices that encourage greening and competitiveness in a rapidly expanding economy.
- Key outputs:
  - Conceptual framework: working paper (2014)
  - 5 city-based case studies (2014-15)
  - Knowledge sharing workshops (2014-15)
  - Synthesis report (2016)



### **Urban Green Growth in dynamic** Asia: a conceptual framework

#### **Urban Green Growth Policies**

#### Key Strategies Deriving from Baseline Conditions

- 1. Promoting Urban Resilience
- 2. Addressing Poverty and Social Equity
- 3. Pursuing Long-Term Economic Development Goals
- 4. Adopting Proactive Green Infrastructure Strategies
- 5. Aligning Environmental Actions along with Economic Growth

Strategies can be best concretized lacktriangle in specific opportunity areas

#### Sector opportunity areas

**Energy** 

Land Use and **Transport** 

**Buildings** 

**Water Resources** Management

**Solid Waste** Management **Green Goods** and Services

National-Local Integration

**Policy Instruments** 

Horizontal Cooperation and Community Engagement

**International Cooperation** 

Capacity-building

Outcomes

**Green Jobs** and Innovation

Result in

mplementation

**Ensure Policy** 

**Inclusiveness** 

Climate Change **Adaptation** and Mitigation

**Healthier local Environment** and Urban **Attractiveness** 



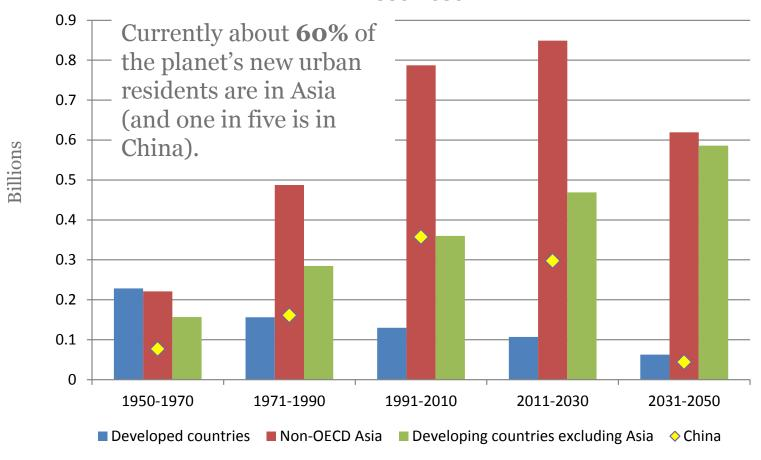
### 2. KEY FINDINGS

# (1) ECONOMIC AND ENVIRONMENTAL TRENDS



# The world's urban population is projected to more than double during 2000-50

Growth of world urban population in absolute numbers of new urban dwellers, 1950-2050

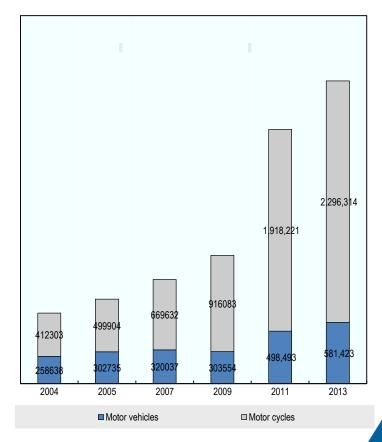




# Dynamic economic growth trends, driven by cities

- The numbers speak for themselves:
  - BMR: 15.7% of national population; 44.2% of national GDP
  - +2 million people in Bandung since 2000
  - Container throughput in Hai Phong x14 since 2000
- Booming services, and large manufacturing base in comparison with OECD metro areas

### Stock of motor vehicles in Bandung (2004-2013)



Source: Statistics West Java



### **Economic and social challenges**

- Catch-up held back by skill shortages
- Income disparities undermine social cohesion

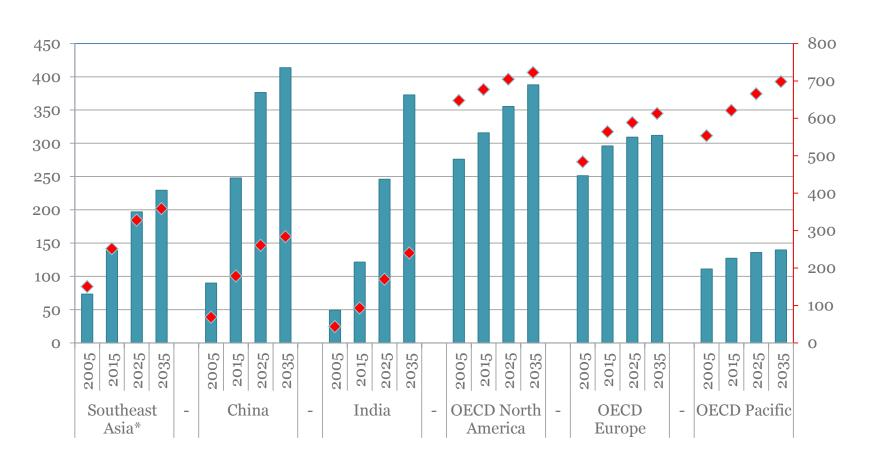


### Environmental risks – obstacles for longterm economic growth

- Low quality of environmental assets (air and water pollution)
- Pressure on availability of natural resources (water scarcity, loss of mangrove forests)
- Climate change risks
  - urban resilience / disaster risk management



# The number of vehicles is growing fast but motorisation index is still low (2005-2035)



- Total Vehicles (in millions)- (Left Axis)
- ◆ Motorisation Index (V/1000 P) (Right Axis)

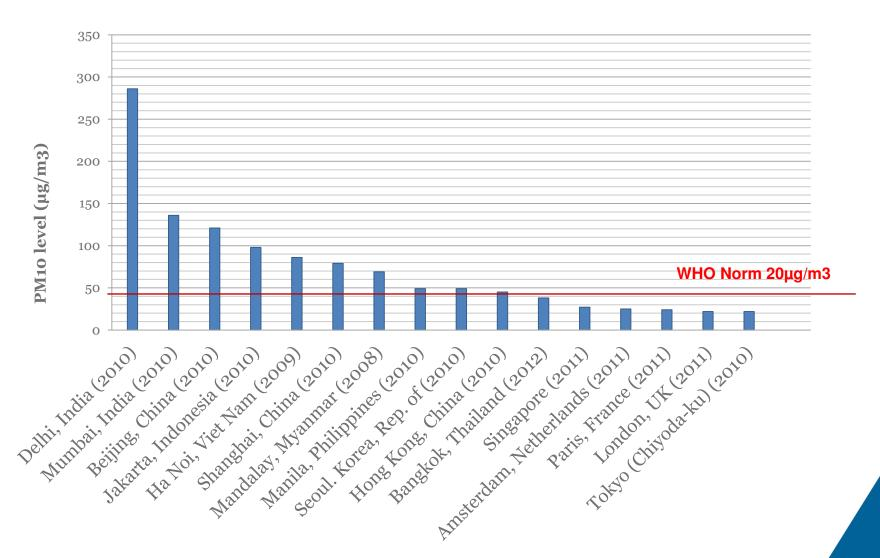
Note: Southeast Asia here refers to Indonesia, Viet Nam, Philippines and Thailand.

Source: UN ESCAP, KOICA (2012), Low Carbon Green Growth Roadmap for Asia and the Pacific. "Urban Transport: policy recommendations for the development of eco-efficient infrastructures", Bangkok, Thailand



### Impact on Air pollution is very large

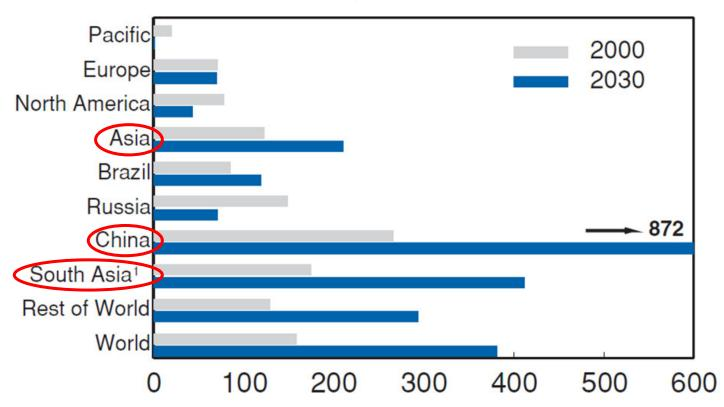
PM<sub>10</sub> level in selected cities Asia & OECD, 2008-12





# Costs for economic and human development

### Estimated premature deaths from PM<sub>10</sub> air pollution per million inhabitants



Asia includes West, South, Southeast and East Asia South Asia includes the following countries: India, Nepal, Afghanistan, Pakistan, Sri Lanka, Bhutan, Bangladesh

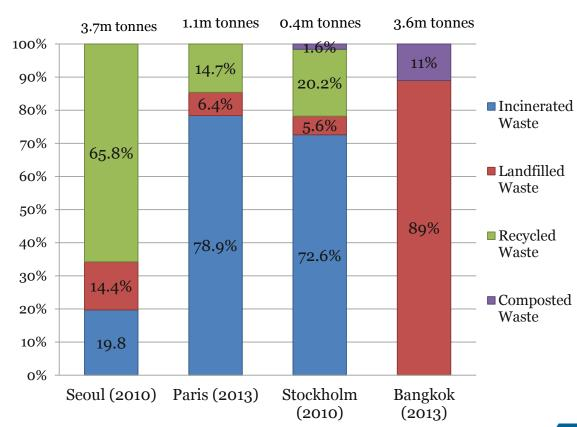


### Solid waste management

### **Key challenges:**

- Solid waste separation
- Lack of recycling
- Energy recovery strategies (waste-to-energy plants, landfills)
- Industrial / hazardous waste, combined with natural disasters

#### Treatment of municipal solid waste collected



Source: Yoo and Yo (2014), "Evaluation and development of solid waste management plan: a case of Seoul for past and future 10 years", Springer Japan; City of Paris (2013), Rapport Annuel sur le Prix et la Qualité du Service Public de Gestion des Déchets à Paris", Paris, France; OECD (2013b), Green Growth in Stockholm, Sweden, OECD Green Growth Studies, OECD Publishing, Paris; Bangkok Metropolitan Administration (2014), Policy and Planning Division, Department of Environment, Data directly collected from BMA

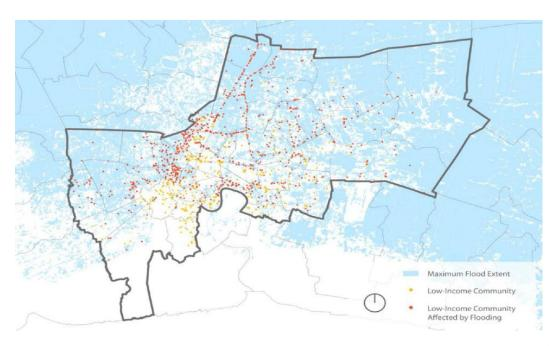


### Resilience against floods

#### **Key issues:**

- Urban vulnerability to Climate Change and Natural Disasters
- Many of top 20 cities most exposed to floods in terms of population and assets are in Asia (Hai Phong)
- Lack of preparedness (business continuity plans, insurance schemes
- Social implication (lowincome communities)

### Impact of the 2011 floods on low income communities in the City of Bangkok



Source: UN ESCAP (2012), "The Thailand floods of 2011: While businesses lost millions, the urban poor lost out most the floods", Sustainable Urban Development Section's internal working papers.



# Revisiting the concept of urban green growth in dynamic Asia

- Difference from OECD cities
- Recognising environmental (and social) risks as obstacles to long-term economic growth
- "Greening" of economic growth



# 2. KEY FINDINGS (2) POLICY INSTRUMENTS



### Key issues discussed

- 1. Identifying untapped opportunities for urban green growth
- 2. Innovating policy instruments
  - Policy complementarity and synergies
  - Demand-side policies
  - Investment for long-term economic competitiveness and environmental sustainability
  - local SMEs and industries
  - the use of ICT
- 3. Promoting integrated policy approach beyond green growth (inclusiveness and resilience)
  - Slum / housing
  - Disaster risk management



# Pursuing policy complementarity and synergies

- Benefits of **green infrastructure** on water resource management and flood resilience (Bangkok and Cebu)
- Make use of **waste-to-energy** facilities (Bangkok, Bandung, etc.)
- Policies in opportunity areas can also bring economic and social co-benefits (e.g. recycling activities in Bangkok)
- Land use stands out as the tool by which to anchor other policies (e.g. issue of land availability and acquisition for BRT system in Cebu)



attractiveness

pollution

biodiversity

### Integrated urban policy framework

Sectors→ /Outcomes	Energy	Land use and transport	Buildings	Water resource management	Solid waste management	Green goods and services
Green jobs and innovation	Invest energy efficiency techniques	The development of public transport	Retrofitting the existing building stock	Invest water efficiency techniques	Sustainable Waste Management (SWM) create jobs for the urban poor	Recycle of industrial waste; eco-efficient industrial processes
Inclusiveness	Improved access to electricity	Improved mobility and higher ability to seek incomegenerating activities	Proper housing conditions	Improved access to clean water	SWM can be enhanced by involving the urban poor	Sustainable Materials Management can get the urban poor involved
Climate change adaptation and mitigation	Reduced GHG emissions	Reduced GHG emissions; risk- sensitive land use and preservation	Reduced GHG emissions and the urban heat island		GHG emissions and local pollution are reduced	Green manufacturing can reduce GHG emissions
Healthier local environment; urban	Cleaner energy production can reduce	Compact cities can reduce air pollution and preserve farmland and	Increased quality of inhouse	Degradation of lakes and rivers is	SWM can reduce landfill and related pollution created by	Green manufacturing can reduce air

environment

reduced

solid waste

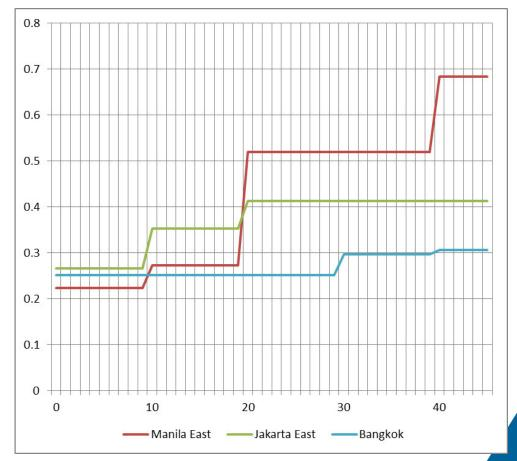
pollution



# Make greater use of demand-side policies – legal framework is crucial

- Water / wastewater tariffs (Bangkok)
- Water extraction charges (Bangkok, Cebu)
- Solid waste collection fees
- Parking fees / charges (Bandung)
- Fossil fuel subsidies

#### **Tariff structure of selected Southeast Asian cities**



Source: Manila Water; PT Aetra Air Jakarta (Aetra) (2012), "Info Tariff Aetra", Metropolitan Waterworks Authority



### Mainstreaming urban resilience

- Conduct vulnerability and risk assessment (VRA) at the metropolitan level (e.g. Bangkok, Bandung)
- Dis-incentivise urban development in floodprone areas
- Create regional insurance scheme / contingency fund for city governments
- Enhance response capacity of all stakeholders



### 2. KEY FINDINGS

# (3) STRATEGIC AND IMPLEMENTATION LEVERS FOR URBAN GREEN GROWTH



### Key issues discussed

- 1. Vertical policy co-ordination
- 2. Metropolitan governance
- 3. Financing urban green growth
- 4. Enhancing data collection and production capacities
- 5. Stakeholder engagement



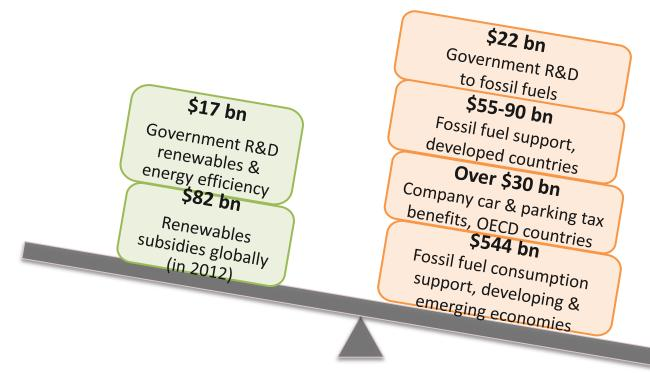
### Vertical policy alignment / metro governance: roles of national governments

- Cities remain much dependent on national governments and vertical co-ordination/alignment is often weak (national policy frameworks, fiscal transfers, tax rates...)
- Create stronger incentives / framework for metropolitan co-ordination
- Lack of reliable and publically available data at the metropolitan level
- Comprehensive green growth strategy at the metropolitan level, informed by a metropolitan green growth database
- Private-driven / community-based actions to leverage local knowledge and expertise



# Aligning policies towards a low-carbon economy

There is no shortage of capital (\$83 trillion in assets under management by institutional investors in the OECD in 2012), but need to **shift investment to low-carbon infrastructure!** 



Sources: OECD (2013), Inventory of Estimated Budgetary Support and Tax Expenditures for Fossil Fuels; IEA (2013), World Energy Outlook; IEA (2013), Tracking Clean Energy Progress Report; OECD (2013), Effective Carbon Prices.



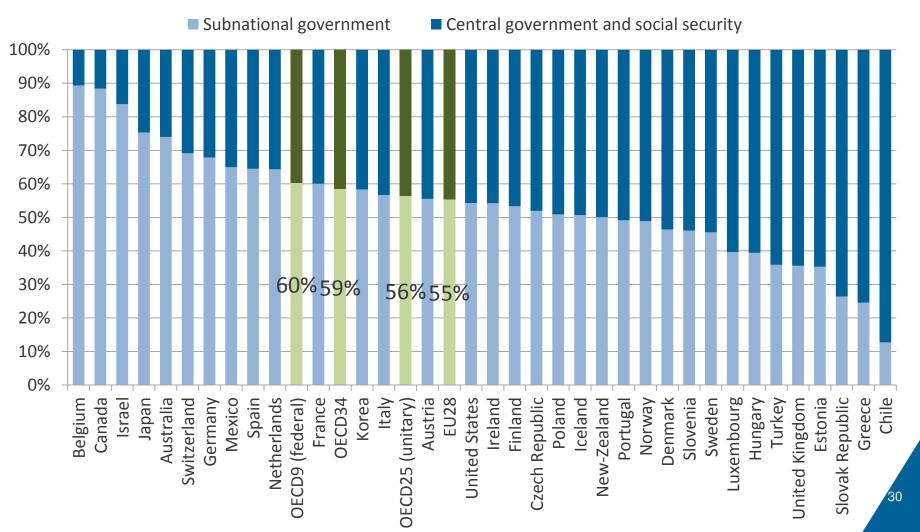
# Lack of market conditions to facilitate private investment

- Lack of **revenue generating projects** (e.g. public transport, water, solid wastes)
- Lack of **long-term vision/strategy** for infrastructure to guide low-carbon private investment
- Lack of standards/guidance for green infrastructure for investors to follow
- Poor private sector and civil society **engagement** in metropolitan decision-making (c.f. Metro Cebu)
- Fragmented **metropolitan governance** (e.g. wastewater treatment)



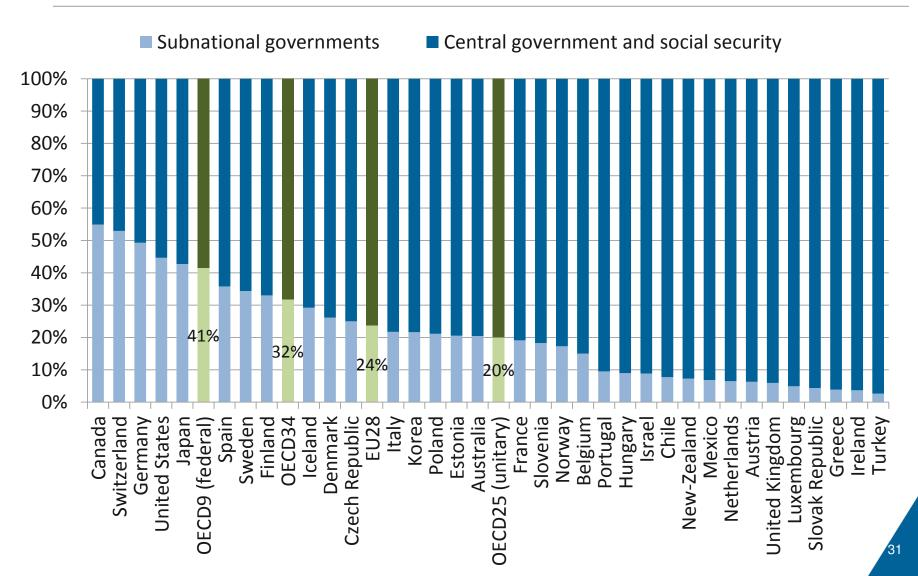
### Subnational governments at OECD are dominant in total public investment ...

#### Subnational direct investment as a % of public direct investment (2013)





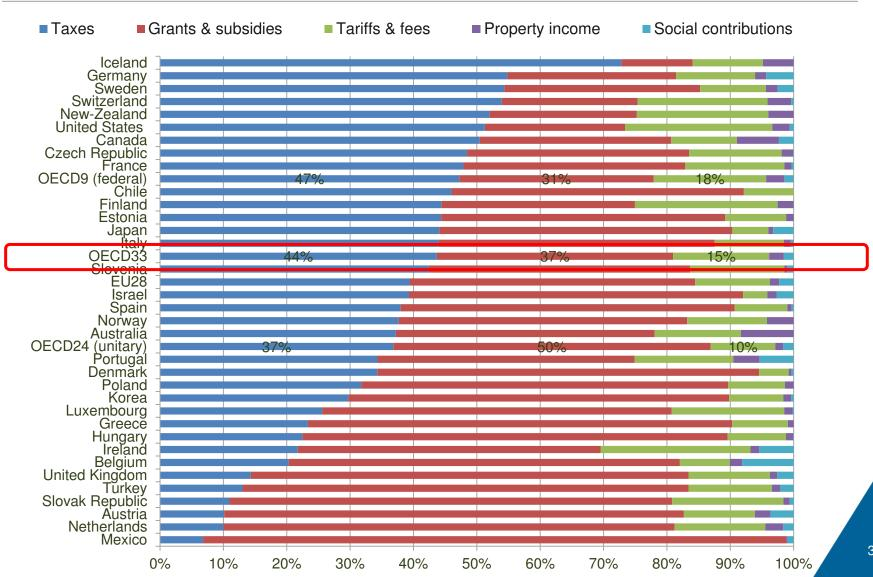
## ... whereas SNG tax revenues vary widely across countries





#### What are the sources of SNG revenues?

Tax revenues account for 44% of SNG revenue in the OECD





# Local tax revenues are often insufficient in developing countries

#### Share of SNG tax revenues as percentage of total tax revenue

	2000	2010	2013
Malaysia	3.4	4.0	3.3
Indonesia	3.2	7.2	9.6
Philippines	5.3	5.2	5.2
Japan	26.1	25.9	24.7
Korea	15.1	16.7	15.5
OECD (unitary countries)	11.0	11.9	12.0

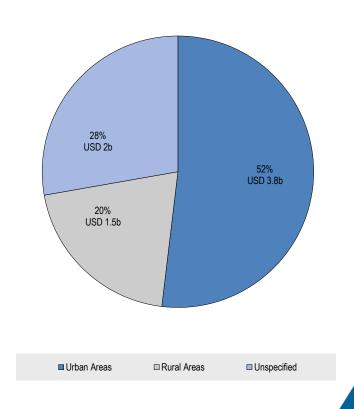
Source: OECD (2015c), Revenue Statistics in Asian Countries, Trends in Indonesia, Malaysia and the Philippines, 1990-2013



#### International cooperation

- Official development assistance (ODA) targeting cities has mainly benefitted capital cities
  - Thailand = 85% of all environmental ODA in 2011 was in Bangkok)
- Limited direct borrowing at subnational level

Bilateral ODA finance to urban and rural areas in Southeast Asia in 2012, targeting environmental objectives



Source: OECD DAC-CRS Database



### 3. NEXT STEPS



### Ongoing/future studies

- Following-up/implementing recommendations in Bangkok
- OECD National Urban Policy Review of Vietnam, with a focus on urban green growth (2016-17)
  - In collaboration with UN-Habitat and GGGI
- 2-3 studies based on demand in 2017-18



### Dialogues and knowledge sharing

- Habitat III (17-20 October, Quito)
  - High-level side-event on urban green growth, with Malaysia, UN-ESCAP and OECD
- OECD Green Growth and Sustainable Development Forum (9-10 November, Paris)
  - Launch of the synthesis report
- COP22 (7-17 November, Marrakesh)
  - Possible side events (urban green growth and/or multi-level governance on climate change)
- Regular policy dialogues on national urban policies among Southeast Asian countries (in the future, on demand)



### THANK YOU







FIFTH MEETING

# GMS Urban Development Task Force

25-26 August 2016 • Bangkok, Thailand

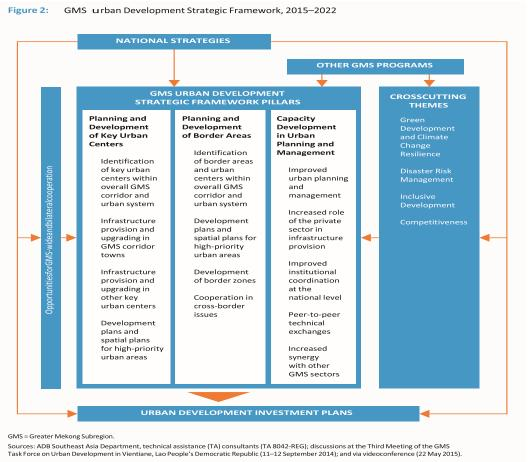
**Competitive Cities and** 

**GMS Corridor Towns Development Approach** 

Eri Honda, Principal Urban Development Specialist, ADB

#### **GMS Corridors:**

### Competitiveness Cross-Cuts the Three Pillars









#### Current Practice vs Needed Impact

- Current corridor projects are providing much needed urban infrastructure mainly in 'along corridor' towns
- Not yet focusing on 'border towns' (Pillar 2) or economy of urban areas and their hinterlands
- These two issues are critical to the competitiveness of the urban areas within corridors and to the nations to which they belong
- To *implement a more comprehensive approach* focused on competitiveness, corridor institutions need to be:
  - Cross-sectoral
  - Cross-jurisdictional
  - Flexible







### Competitive Urban Development in GMS Corridors

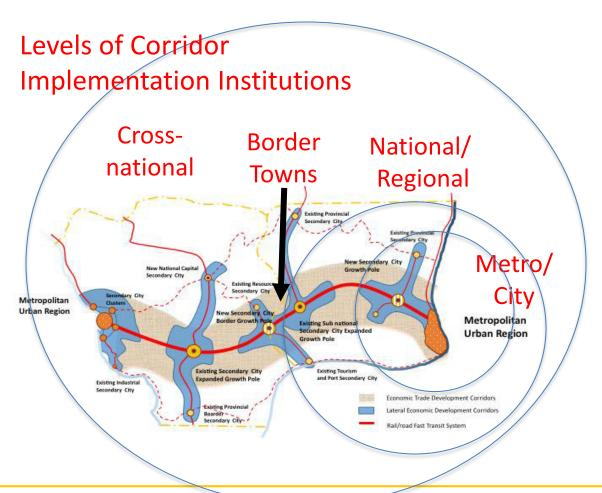
### **Sustainable Development Objectives** Implementation Framework Investment **Institutions** Infrastructure Coordination **Cluster Support Finance**







### Integrated Multi-Level Institutional Framework



#### A best practice framework:

- Cross-national policy and planning
- Defined national agency responsibilities
- Funding for project development and implementation
- Inclusive of local governments
- Integrated with appropriate government and capital market financing mechanisms

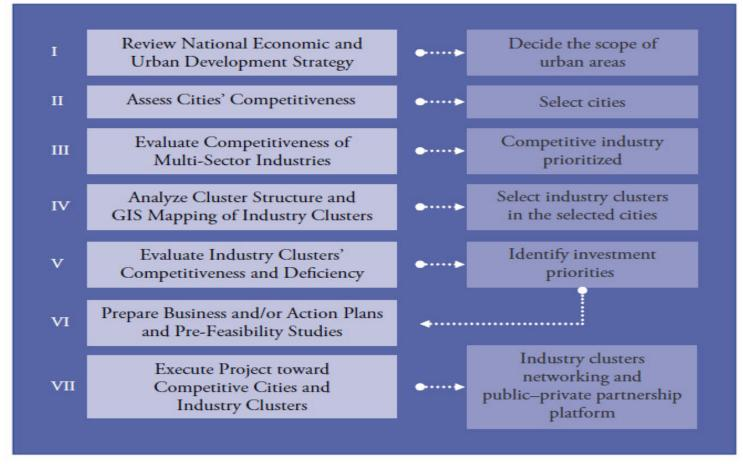


25-26 August 2016 • Bangkok, Thailand





### Cluster Support Project Analysis and Development



CCED = cluster-based city economic development, GIS = geographic information system.







#### Maputo Corridor Company (MCC)

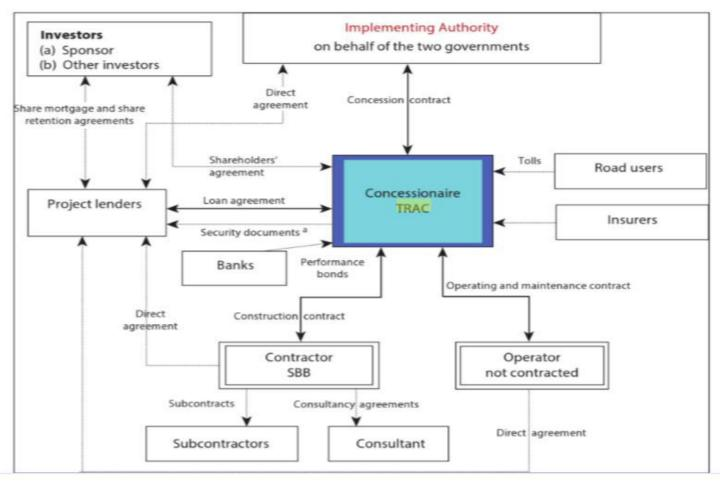
- Maputo Development Corridor between Johannesburg (South Africa) and Maputo (Mozambique)
- Non-profit company headquartered in Maputo and jointly owned by the governments of South Africa and Mozambique
- A significant dedicated budget was funded by South Africa mainly through Development Bank of South Africa
- Good relations with national agencies of South Africa and Mozambique, but the governance structure not so inclusive of local communities
- Use of public private partnership modalities for implementation was core
- A way to avoid the establishment of an international organization by treaty
- But ... in the end, failed to fully establish the MCC







# Cross-country PPP N4 in the Maputo Corridor









# Cross-country PPP N4 in the Maputo Corridor – TRAC Financing

Equity (Sponsors/construction companies) Bouygues (Fr) Basil Read (SA) 40% of TRAC (concessionaire) 100% of SBB (contractor) Stocks & Stocks (SA) Equity (Non-sponsors) 20% of South African Infrastructure Fund (SA) total Rand Merchant Bank Asset Management (SA) Commonwealth Development Corporation (UK) South African Mutual Life Assurance (SA) Metropolitan Life Ltd (SA) Sanlam Asset Management (SA) SCDM (Moz) Debt (excluding equity investors who also provided debt) ABSA Corporate and Merchant Bank (SA) 80% of Development Bank of Southern Africa (SA) total First National Bank (SA) Mine Employees and Officials Pension funds (SA) Nedcor Bank (SA) Standard Corporate and Merchant Bank (SA)







# Initiative for the Integration of Regional Infrastructure in South America (IIRSA)

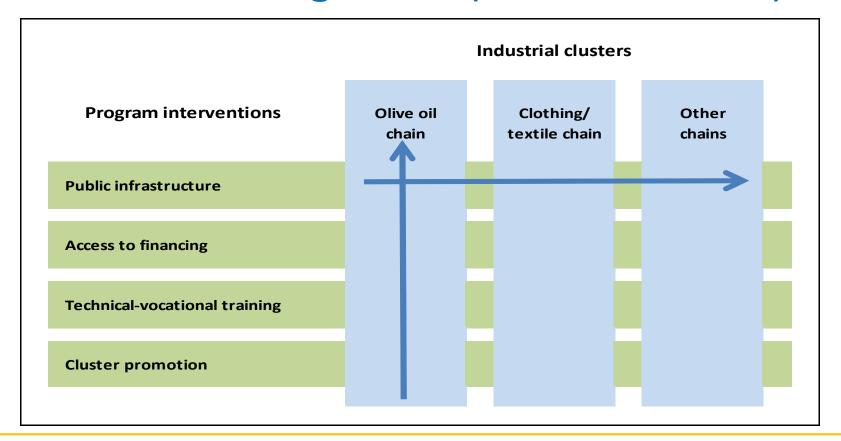
- Regional level coordinating entity to coordinate investments in the MERCOSUR corridors (in Argentina, Uruguay, Paraguay, Brazil, and Venezuela)
- Created in 1995 and its Secretariat is funded by Inter-American
   Development Bank, Financial Fund for Development of the Plate Basin,
   Brazilian Development Bank, Development bank of Latin America, and
   World Bank
- Coordinates the provision of infrastructure in the development corridors, both traditional infrastructure and major cluster projects with infrastructure components







# Program for Industry Cluster Development and Competitiveness in the Province of Mendoza Argentina (\$105m in 2005)









# Organizational Options for Cross Country Coordination

Supra-national eg MCC		National Collaboration eg l	IRSA
Advantages	Disadvantages	Advantages	Disadvantages
	Much harder to establish	Easier to establish initially –	
	initially	uses country systems	
'Authority'/ mandate established from the beginning			Continuous negotiation over mandates relating to issues
	More structured – difficult to negotiate change	More flexible	
Can do strategic planning and implementation in one entity – lower coordination costs			More difficult to link and coordinate planning and implementation – higher coordination costs
Likely better capacity to structure, and bargaining power in relation to, financing		Funding can be adapted to country legal and economic circumstances	
More focused capacity building			Need to have broader capacity building effort
	Potentially less inclusive of local communities (more difficult)	Potentially more inclusive of local communities	
Potentially less subject to political interference	Potentially less responsive to legitimate national/ local needs		







#### Capacity Development

#### Core areas of institutional strengthening are:

- **Strengthening of diagnostics** to identify priority urban infrastructure and cluster support investments fostering inclusive, sustainable and resilient growth
- Strengthening the skills and systems of national funding agencies and implementing organisations to utilise such diagnostics in: a) planning/governance structures; b) financing systems; and c) partnership mechanisms including local communities, governments, and the private sector
- Catalytic resourcing of the preparation of required green urban infrastructure and cluster development investments through appropriate funding channels, crowding in other development agency and climate funds, and the private sector







#### Questions

Which model seems most appropriate to coordinate corridor development across GMS countries? (Supra-national eg MCC or National Collaboration eg IIRSA)

How should countries coordinate corridor activities and financing internally?

How should we start to upgrade the institutional framework for corridor implementation?

What partners could support such activities?







### Thank You!





